


Petrographic thin-section photographs of cuttings (14220'-14250', 14450'-14480', 14660'-14690', 14810'-14840', and 14900'-14930') from the Chevron USA Inc. Birch Hill Unit 22-25 well.




Received 7 August 1991

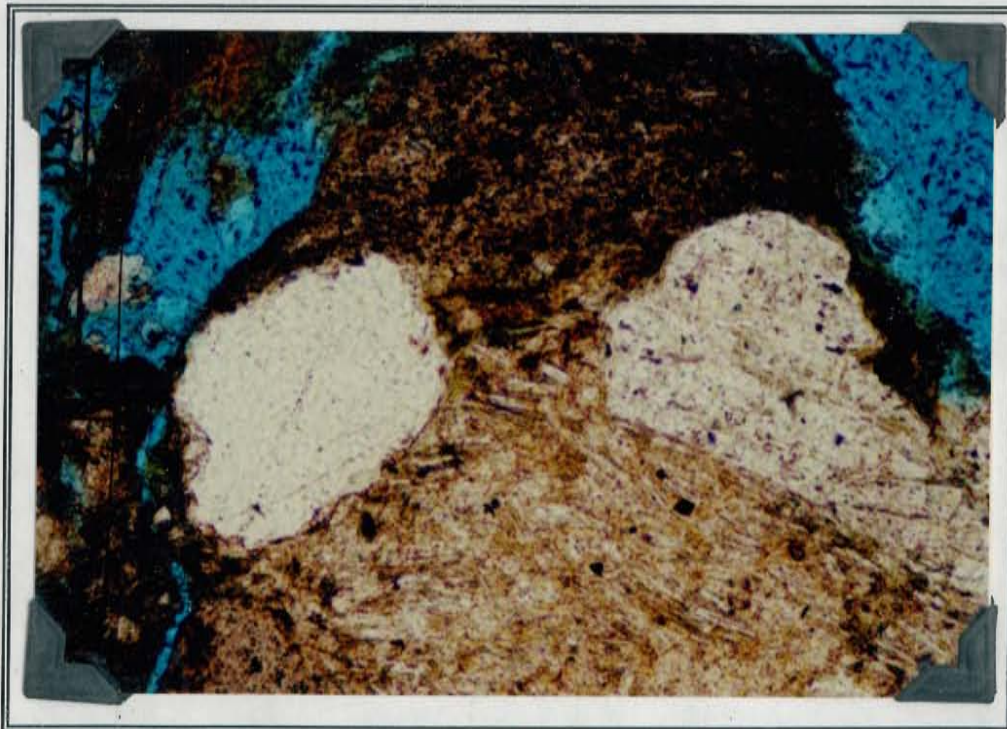
Total of 65 pages in report

**Alaska Geologic Materials Center Data Report No. 186**






14220'-14250'

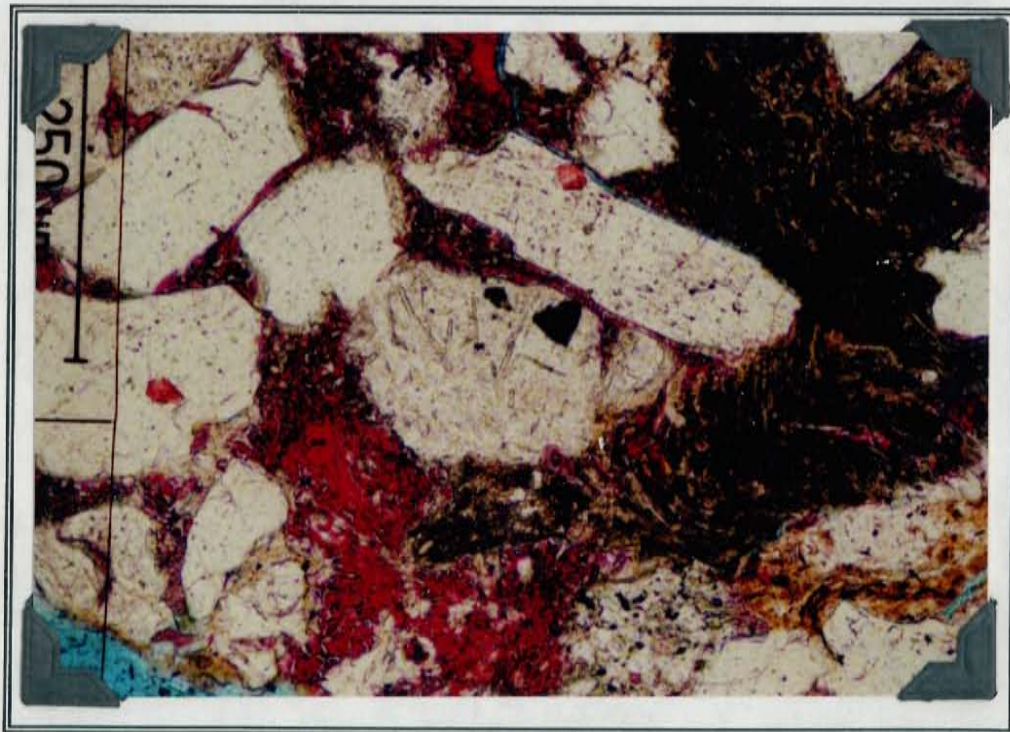


14220'-14250



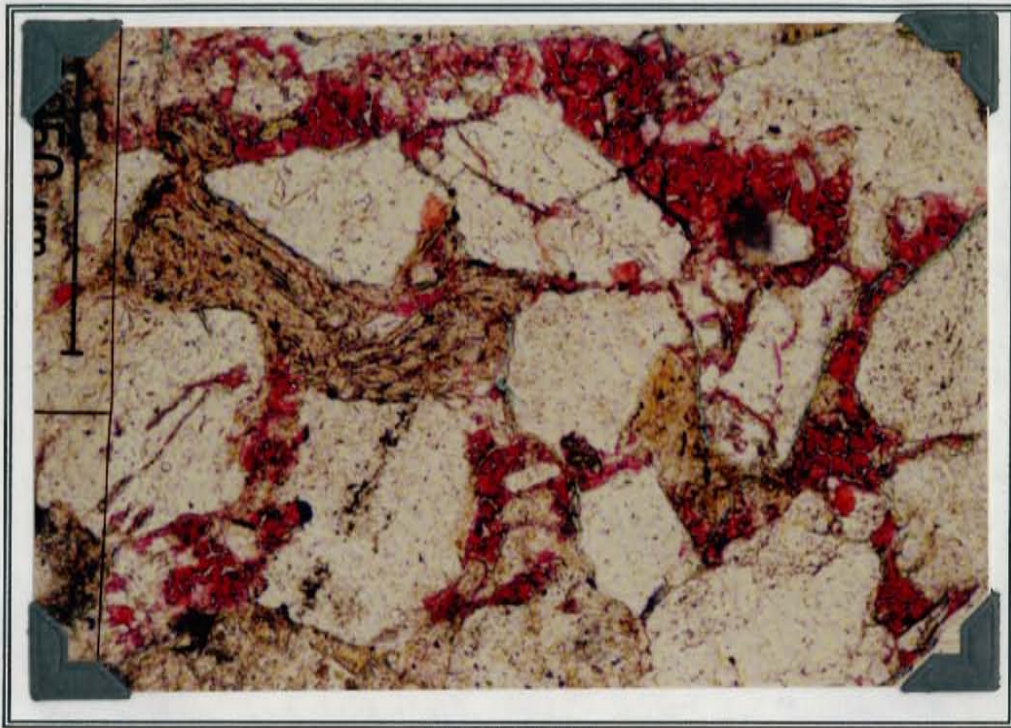


14220'-14250'

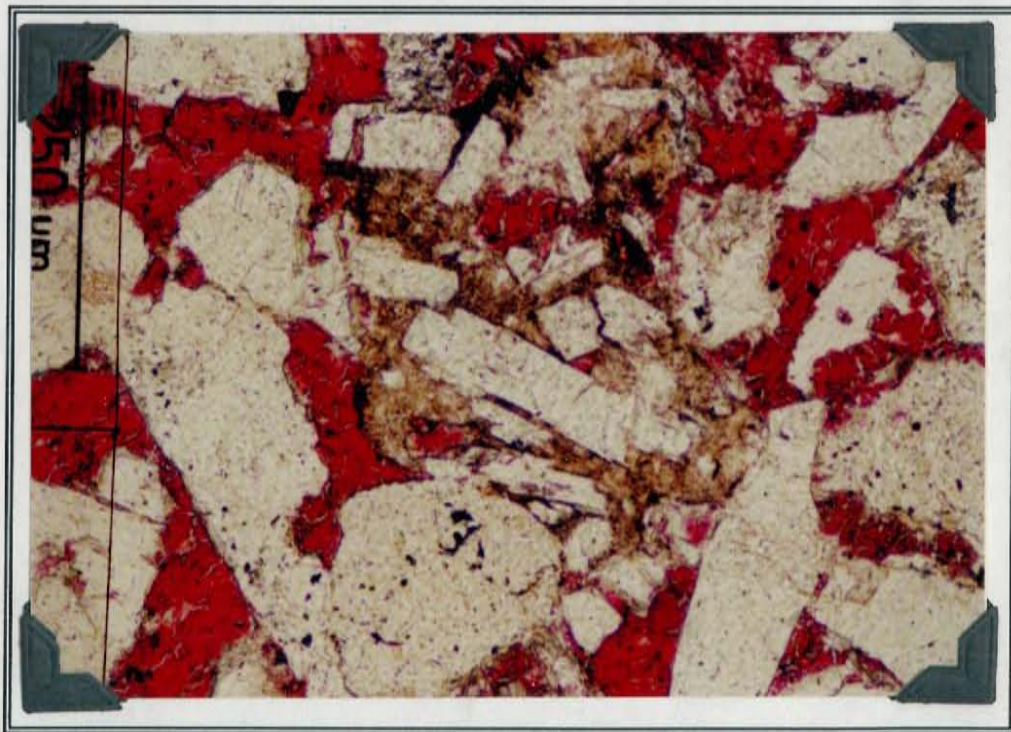


14220'-14250'






14220'-14250'




14220'-14250'






14220'-14250'

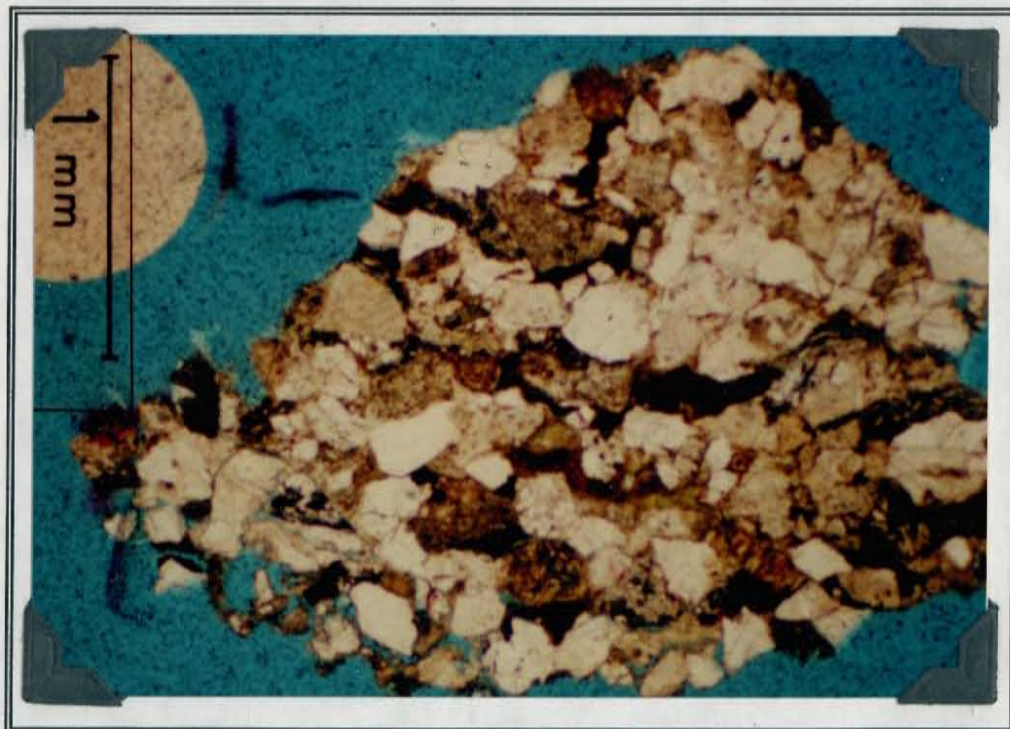


14220'-14250'






14220'-14250'




14220'-14250






14220'-14250'

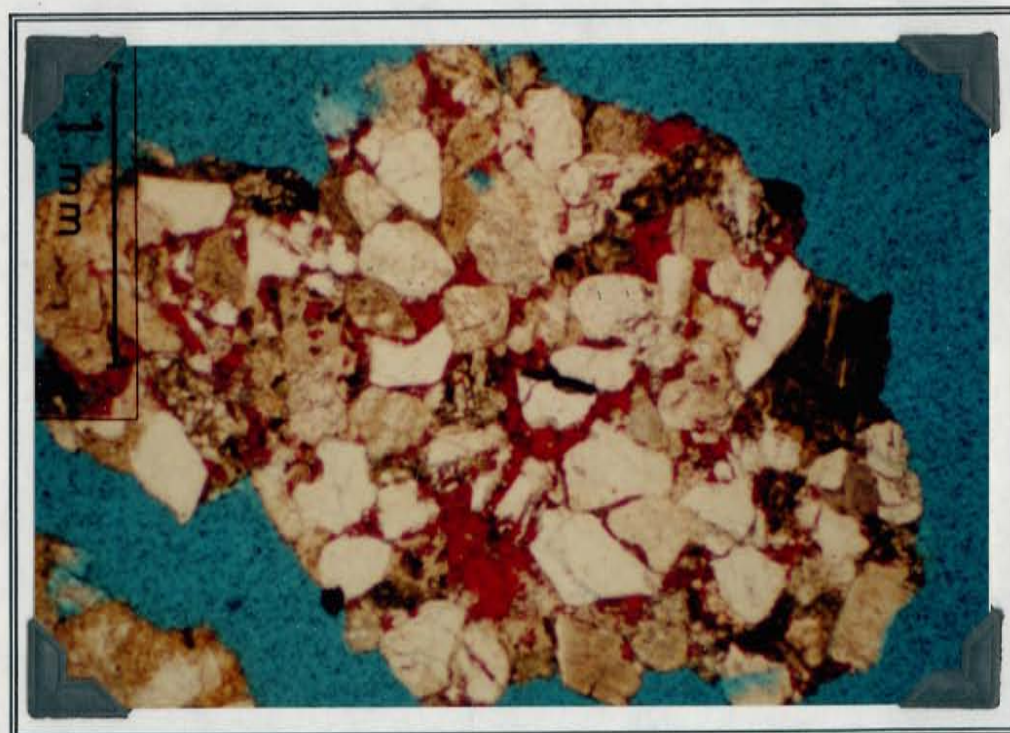


14220'-14250






14220'-14250'




14220'-14250'






14220'-14250'

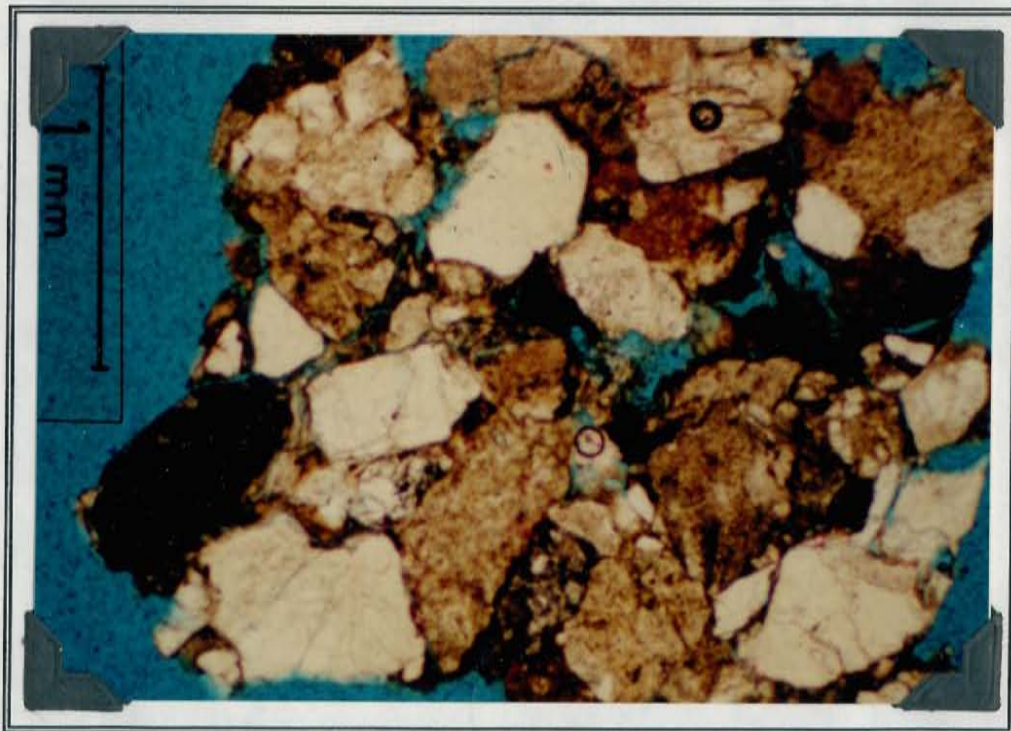


14220'-14250'



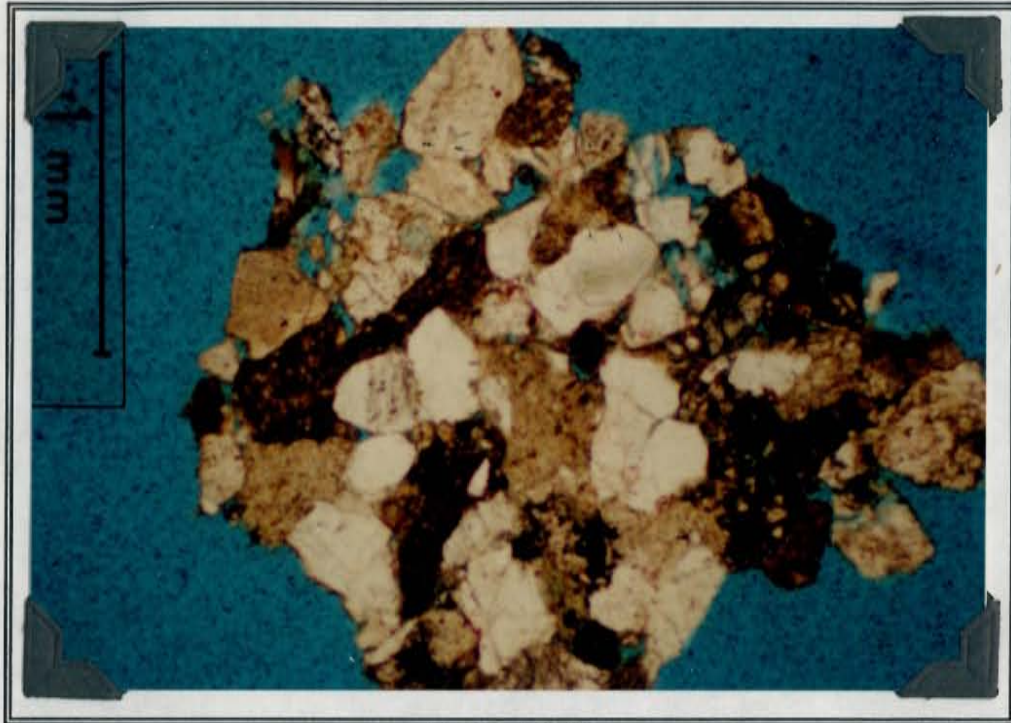


14220'-14250'




14220'-14250



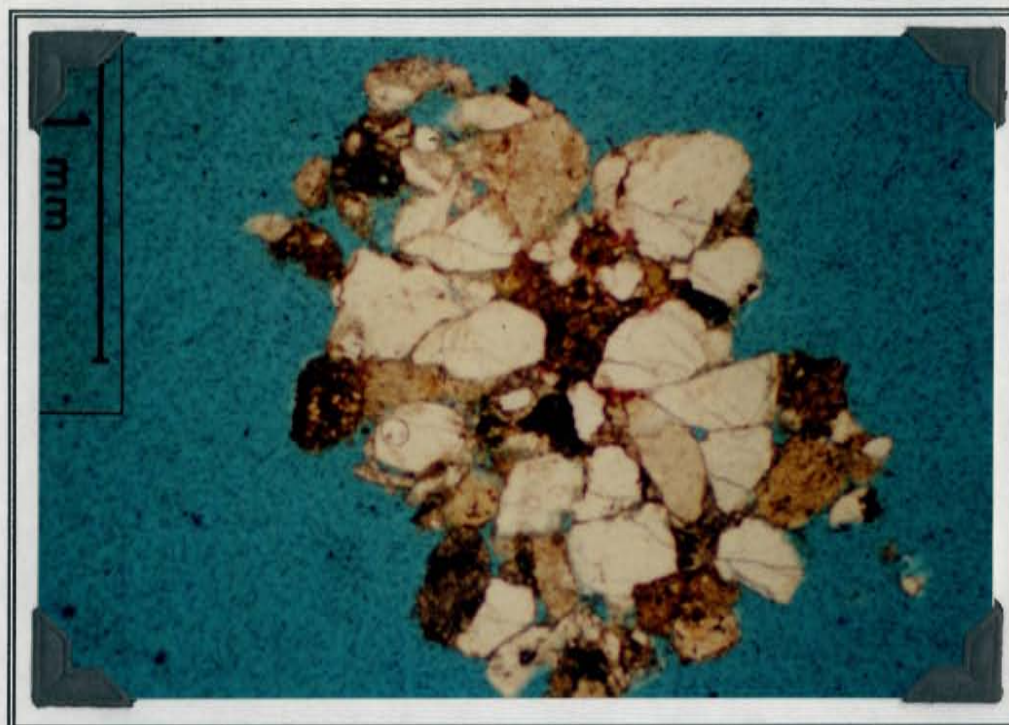


14220'-14250'



14220'-14250'






14220'-14250'

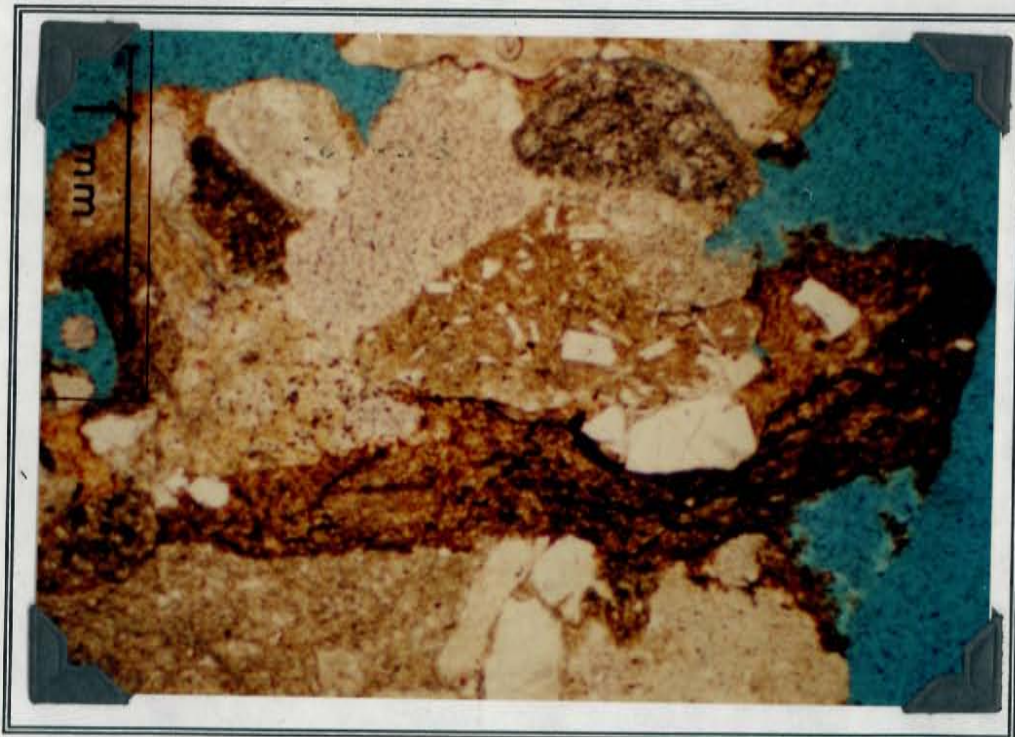


14220'-14250



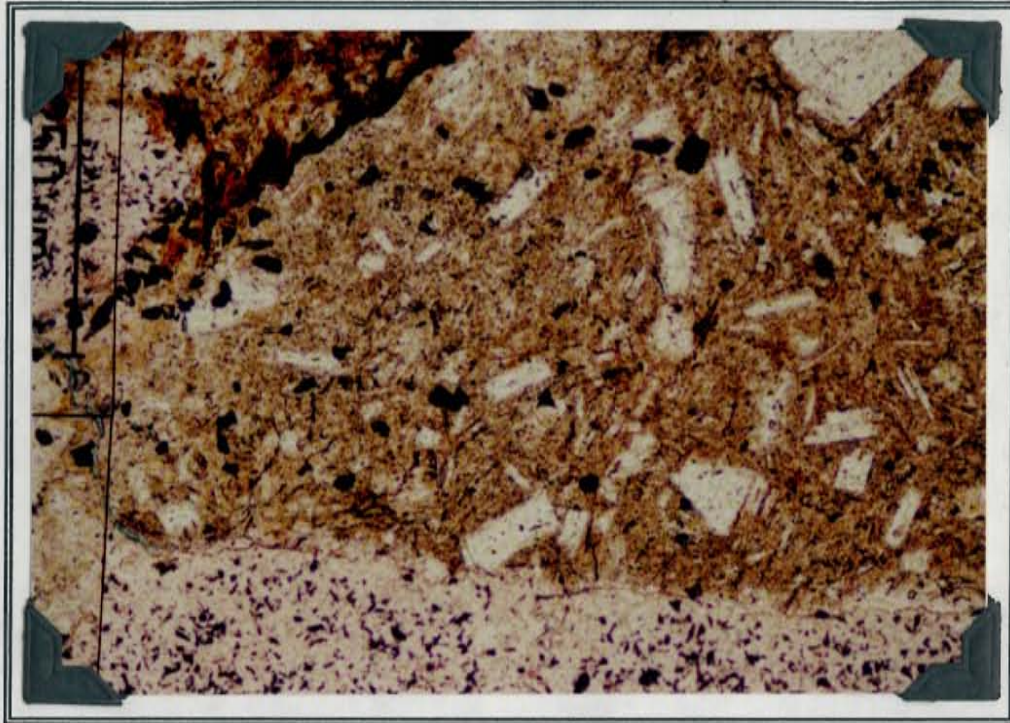


14220'-14250'




14220'-14250






14220'-14250'




14220'-14250'  
(Crossed Nicols)






14450'-14480'




14450'-14480'






14450'-14480'




14450'-14480'






14450'-14480'




14450'-14480'






14450'-14480'




14450'-14480'






14450'-14480'




14450'-14480'






14450'-14480'




14450'-14480'






14450'-14480'




14450'-14480'



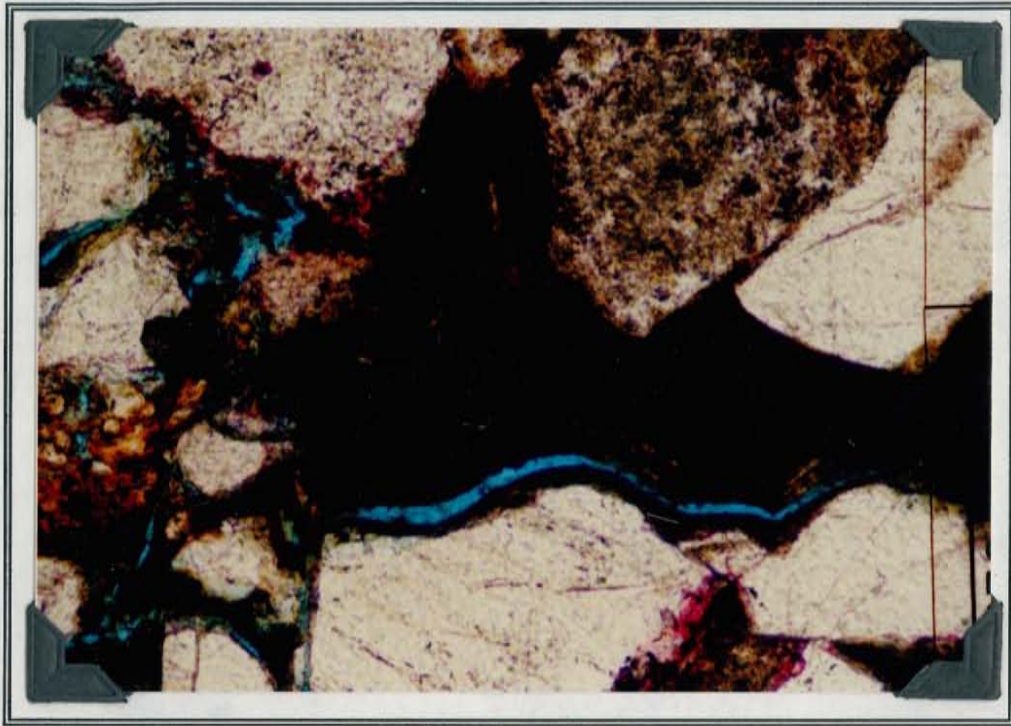


14450'-14480'




14450'-14480'






14450'-14480'



14450'-14480'






14450'-14480'




14450'-14480'



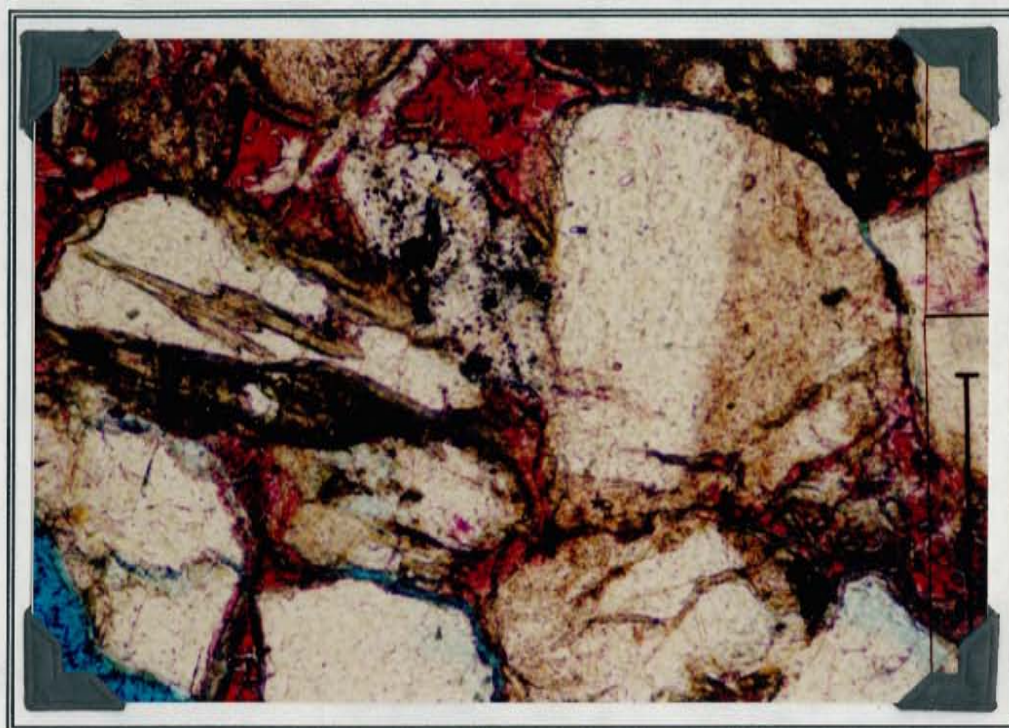


14450'-14480'




14450'-14480'



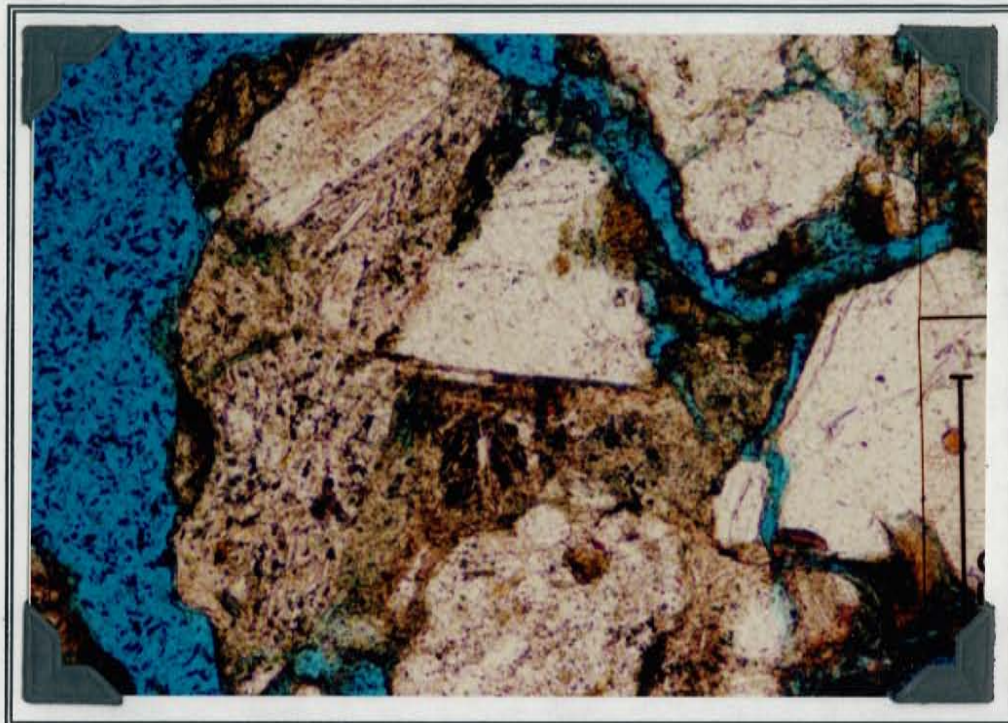


14450'-14480'



14450'-14480'



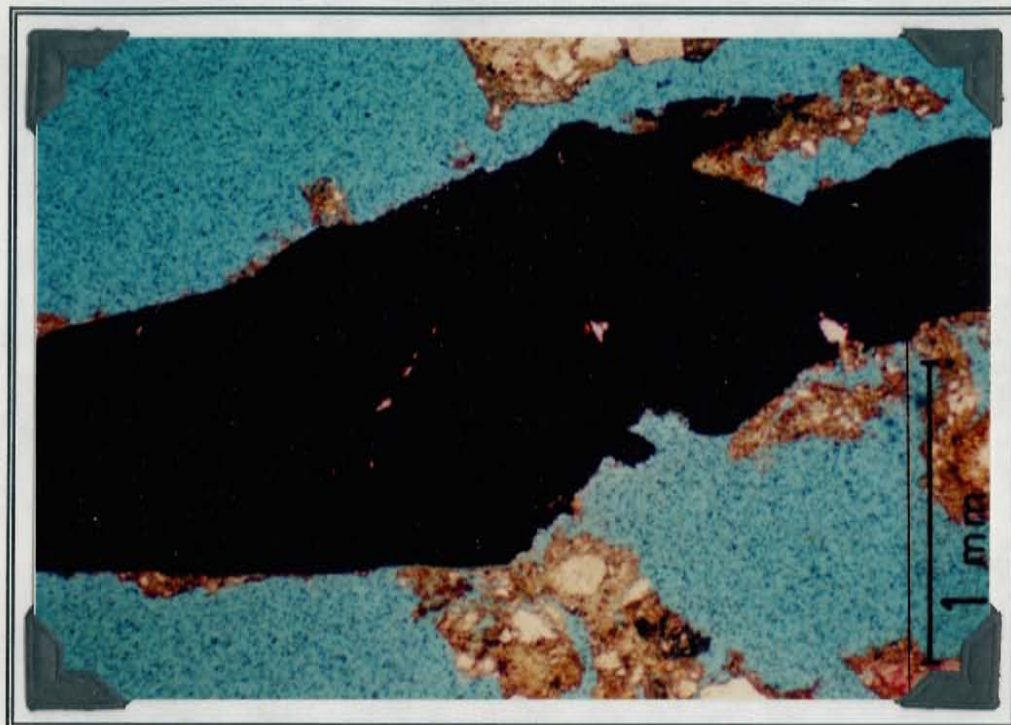


14450'-14480'

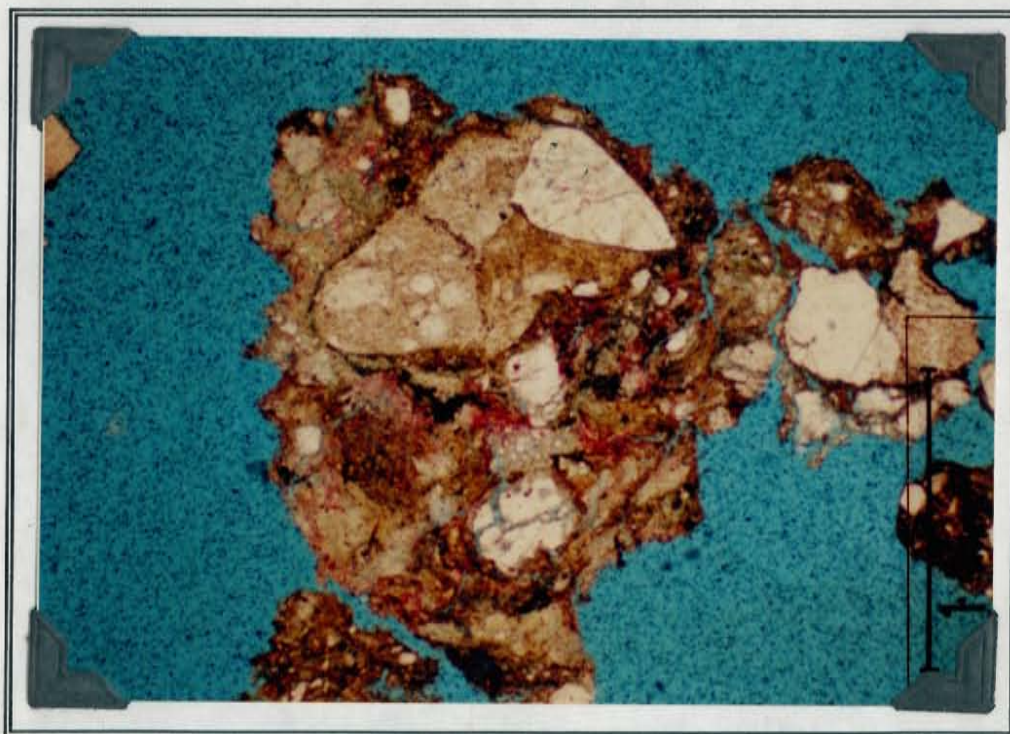


14450'-14480'  
(Crossed Nicols)



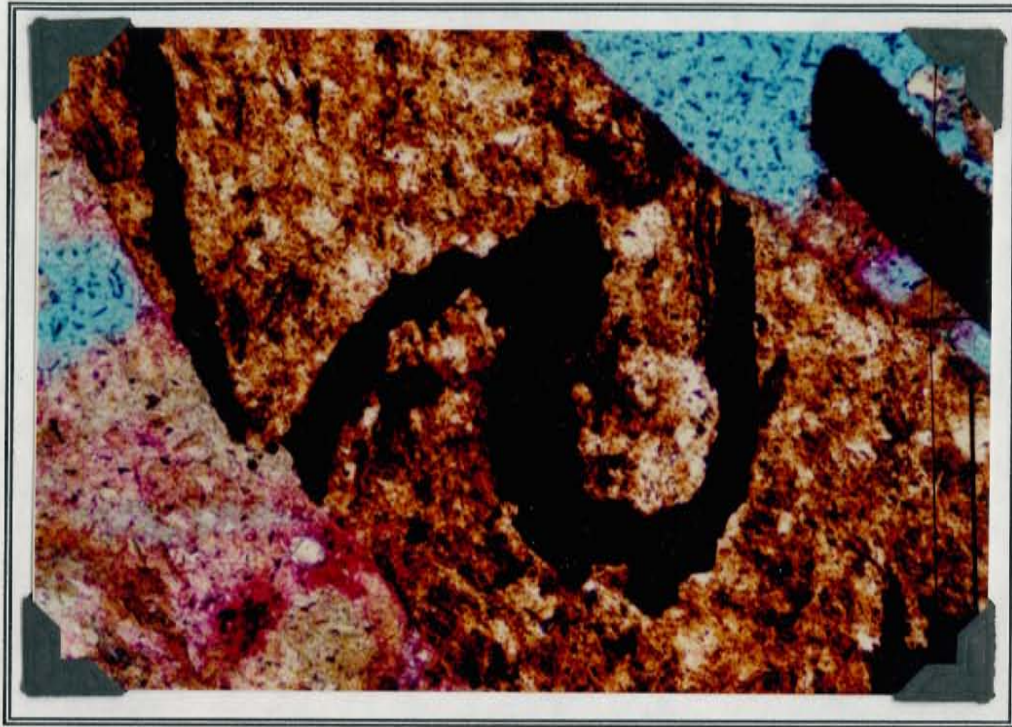


14660'-14690'




14660'-14690'






14660'-14690'




14660'-14690'



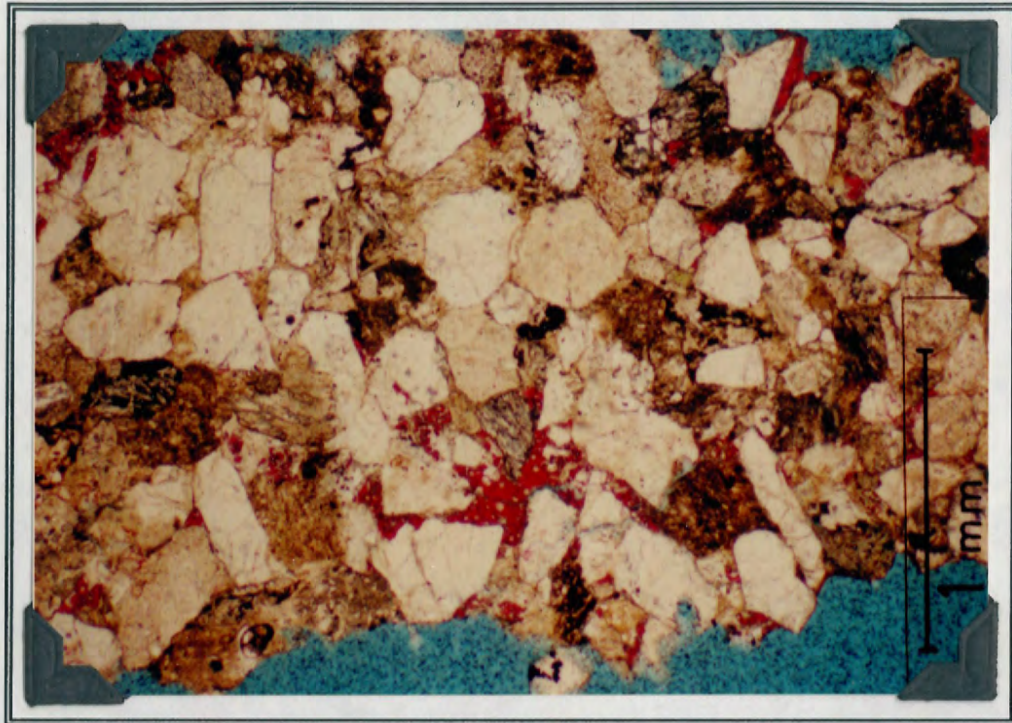


14660'-14690'




14660'-14690'






14660'-14690'




14660'-14690'





14660'-14690'




14660'-14690'






14660'-14690'




14660'-14690'






14660'-14690'




14660'-14690'





14660'-14690'




14660'-14690'






14660'-14690'

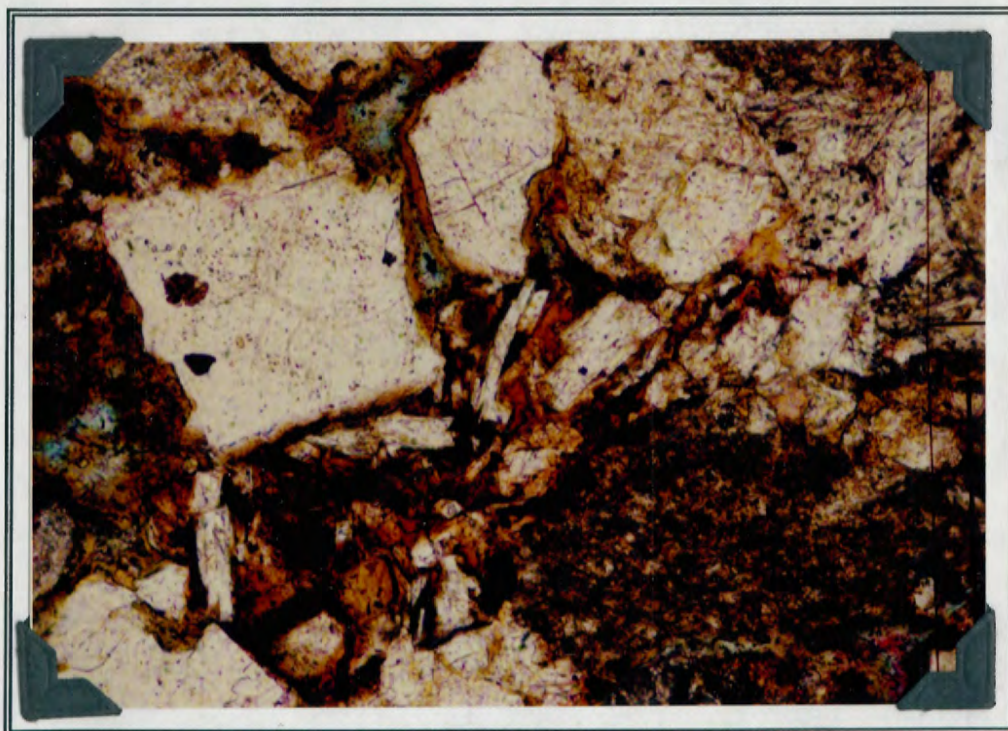


14660'-14690'






14660'-14690'



14660'-14690'






14660'-14690'

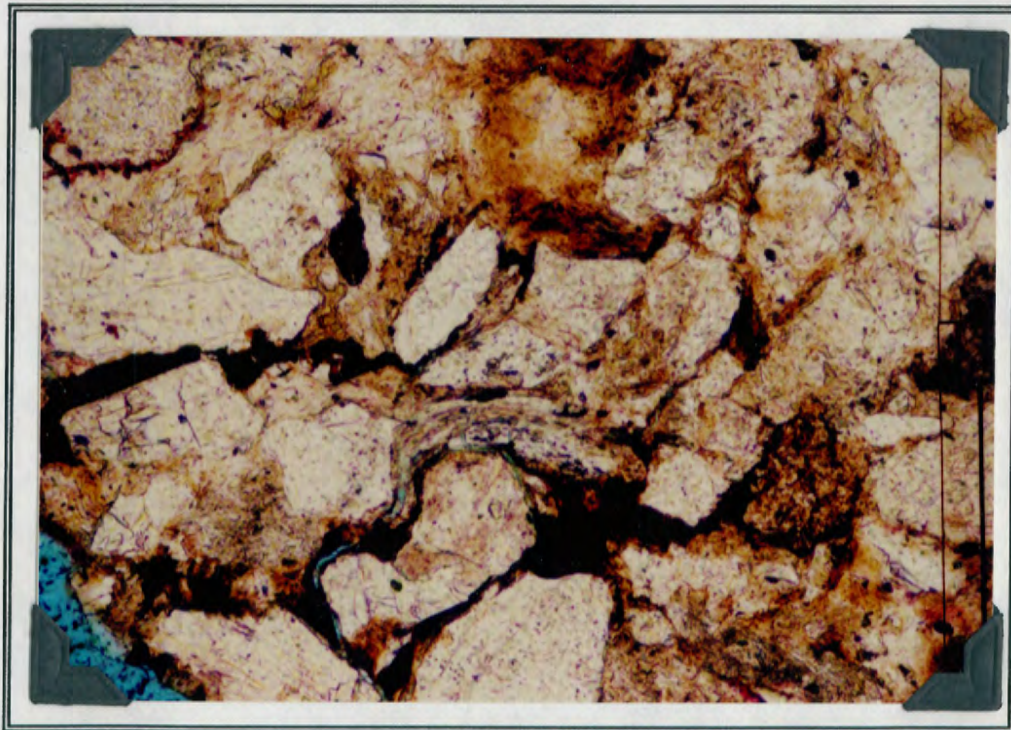


14660'-14690'






14660'-14690'

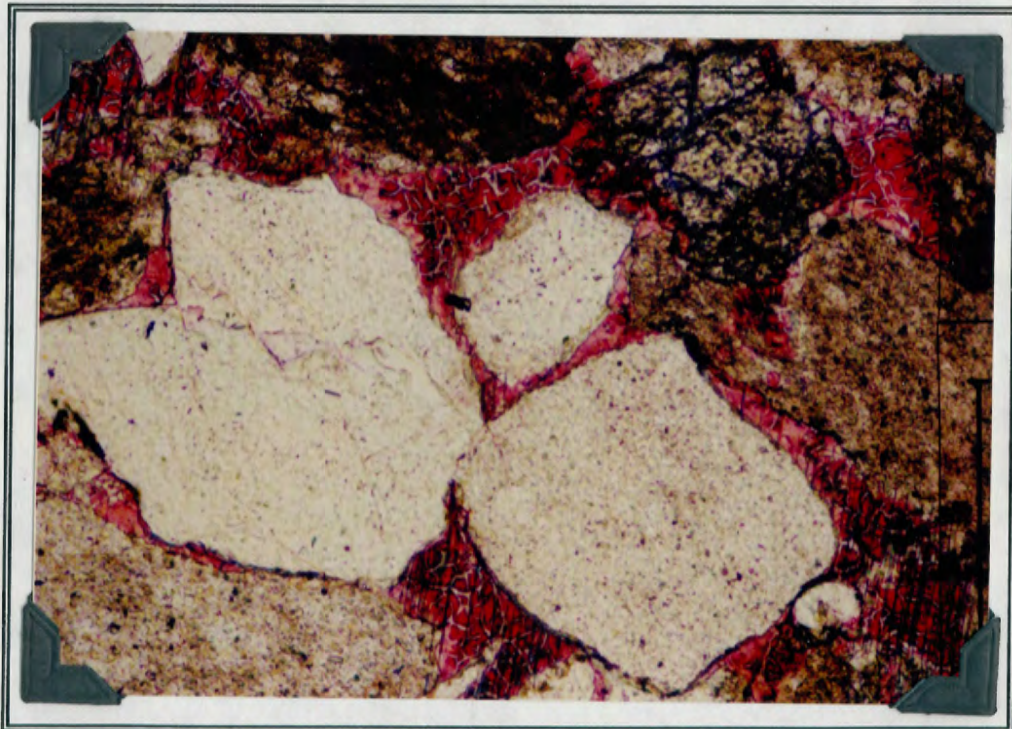


14660'-14690'



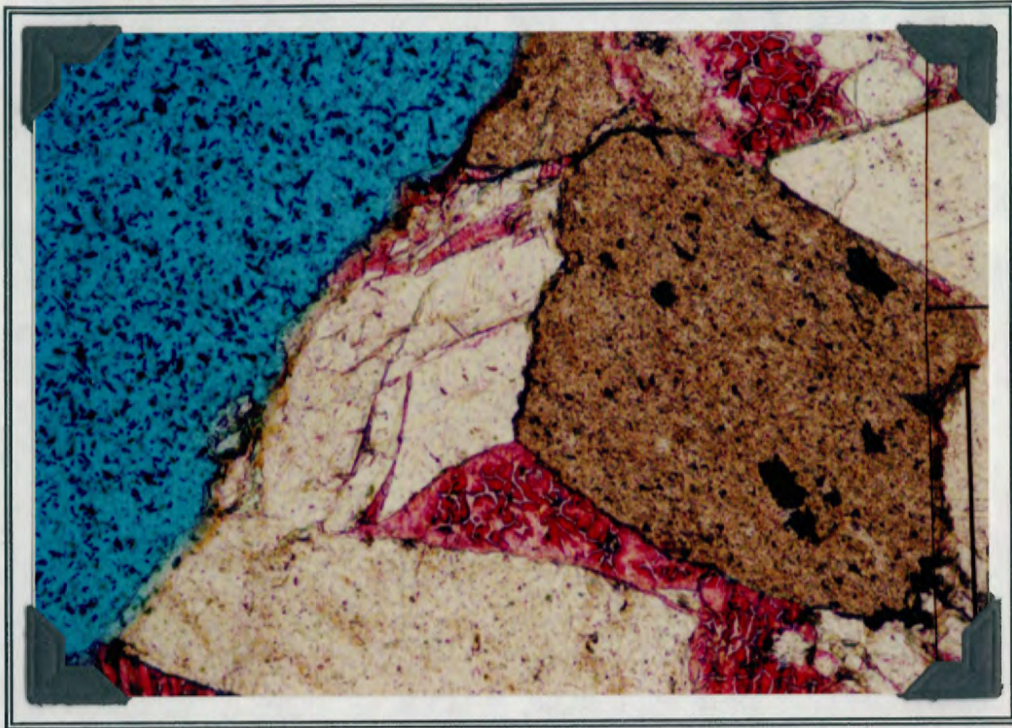


14660'-14690'

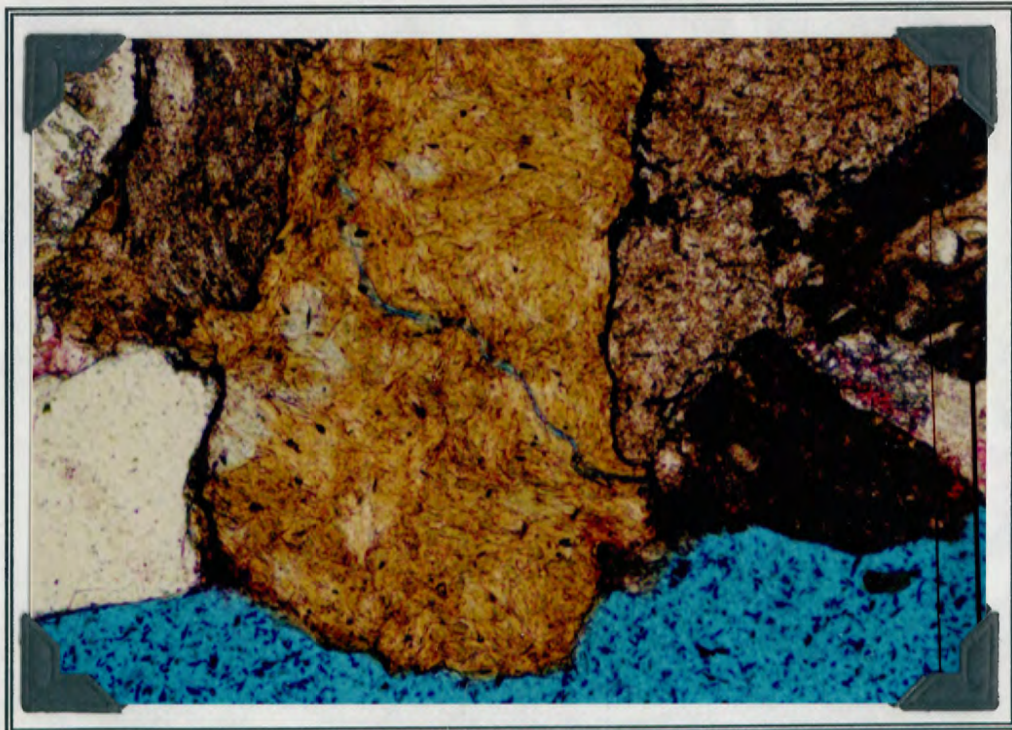


14660'-14690'






14660'-14690'




14660'-14690'






14660'-14690'




14660'-14690'






14660'-14690'

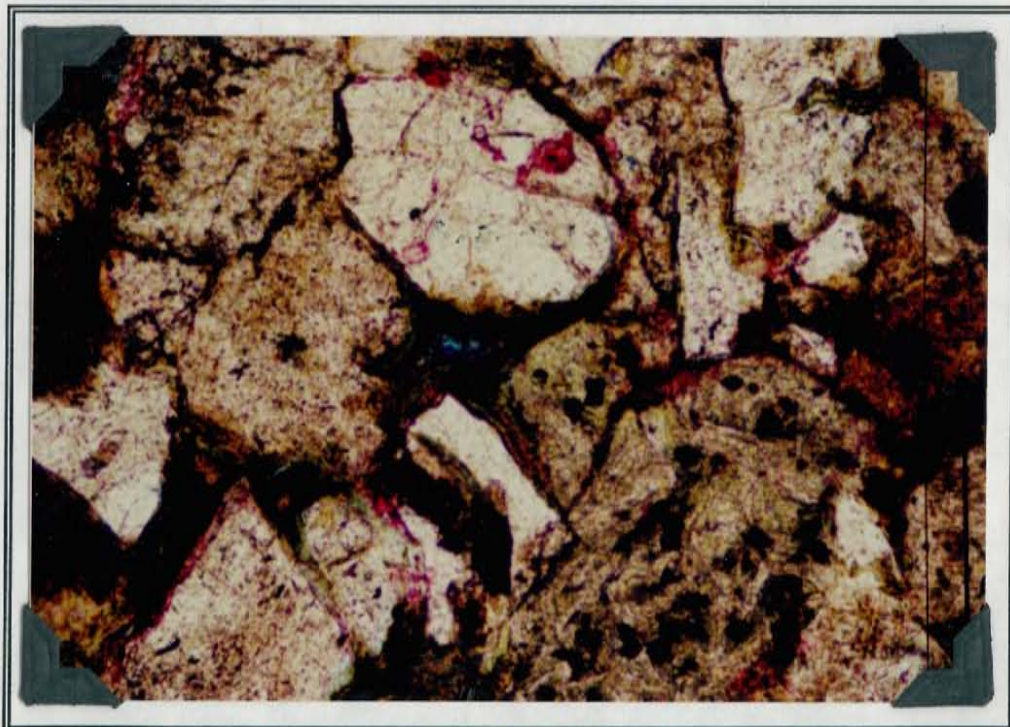


14660'-14690'



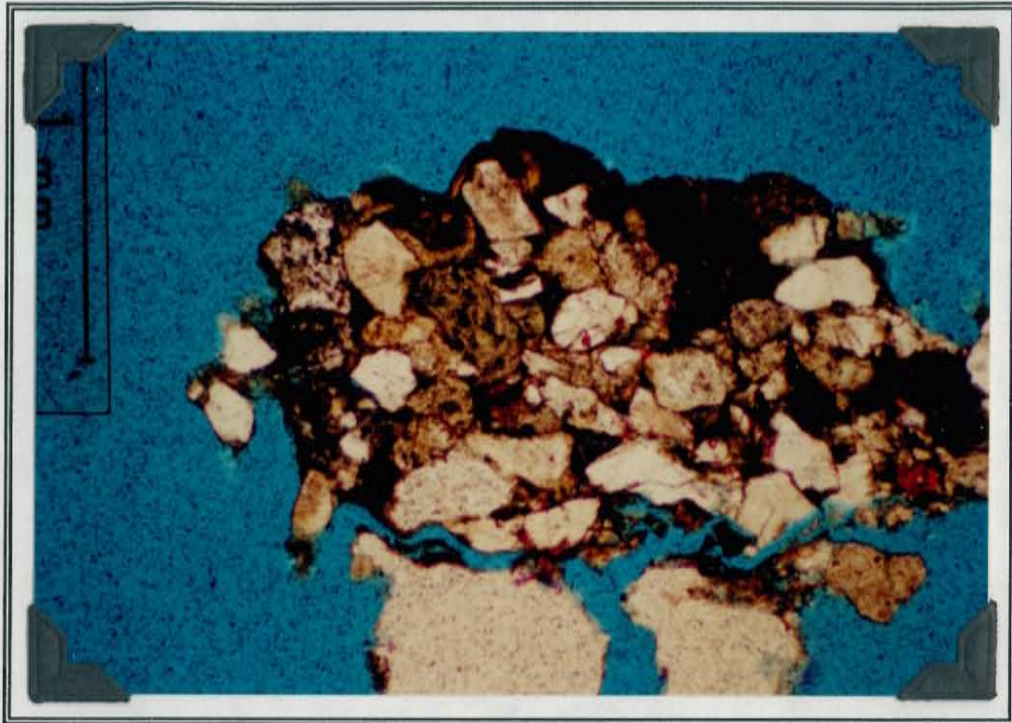


14810'-14840'




14810'-14840'






14810'-14840'




14810'-14840'





14810'-14840'




14810'-14840'






14810'-14840'




14810'-14840'



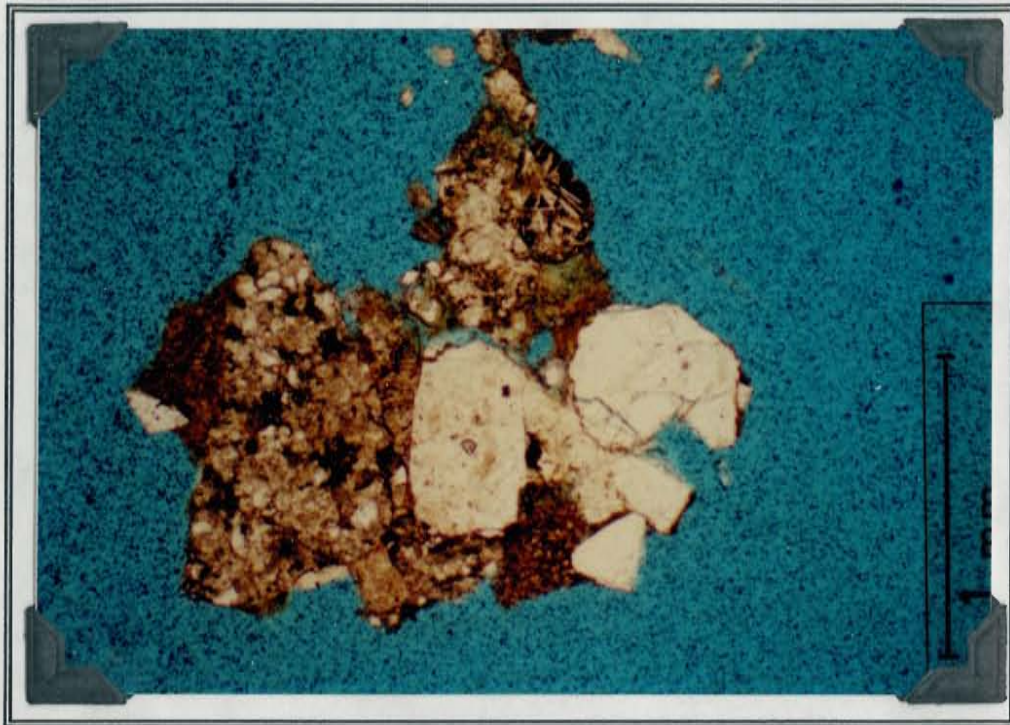


14810'-14840'




14810'-14840'






14810'-14840'

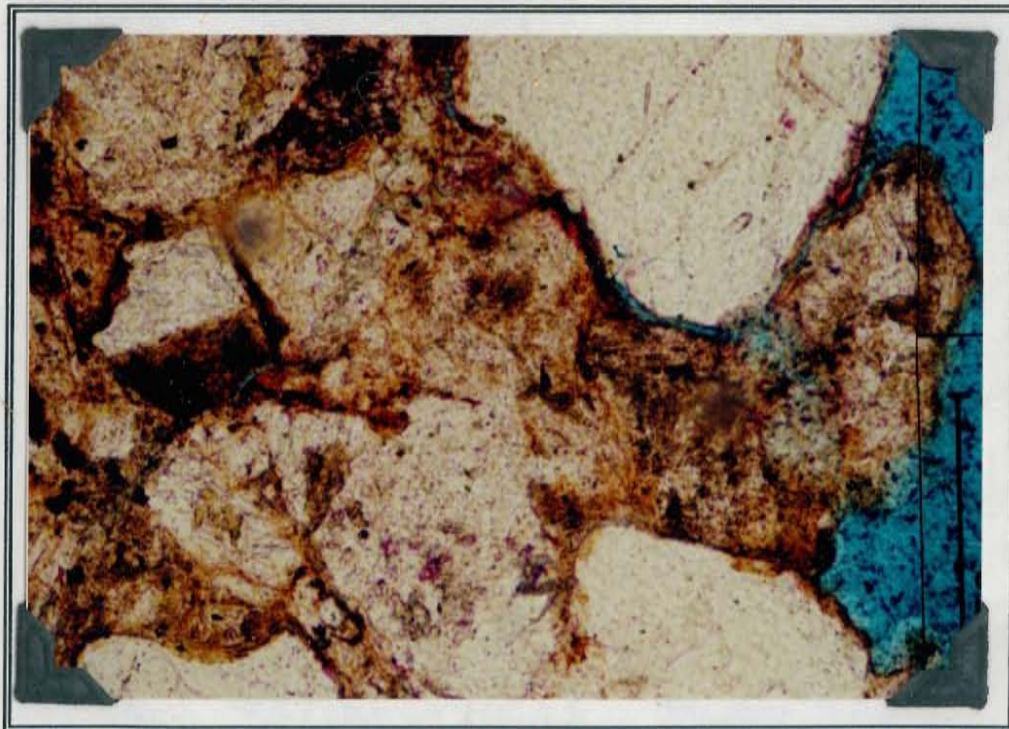


14810'-14840'



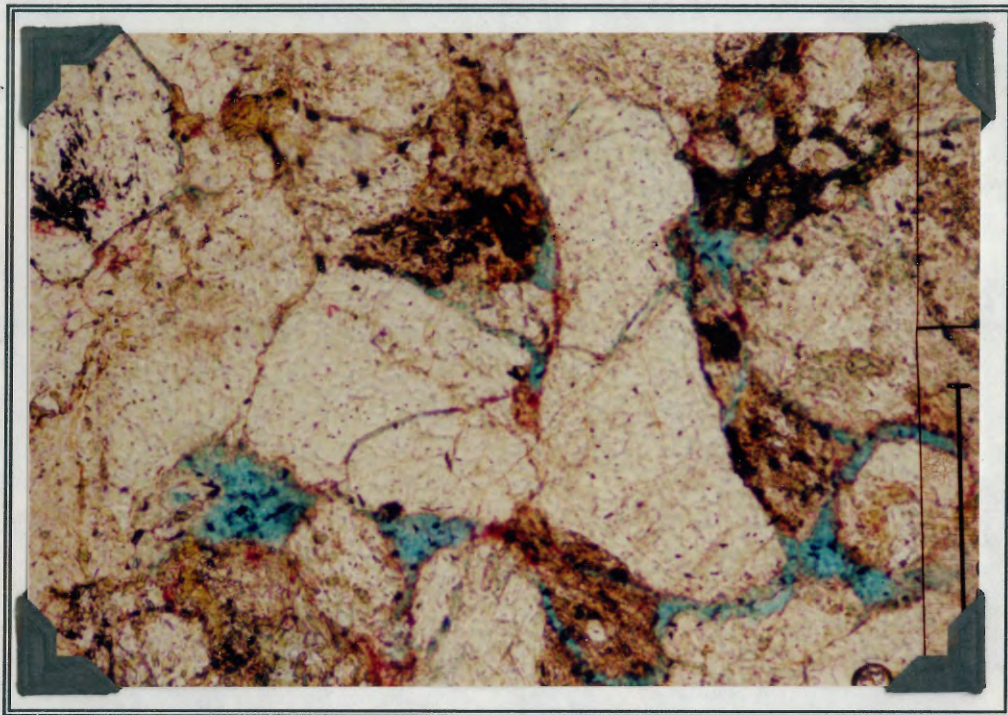


14810'-14840'




14810'-14840'



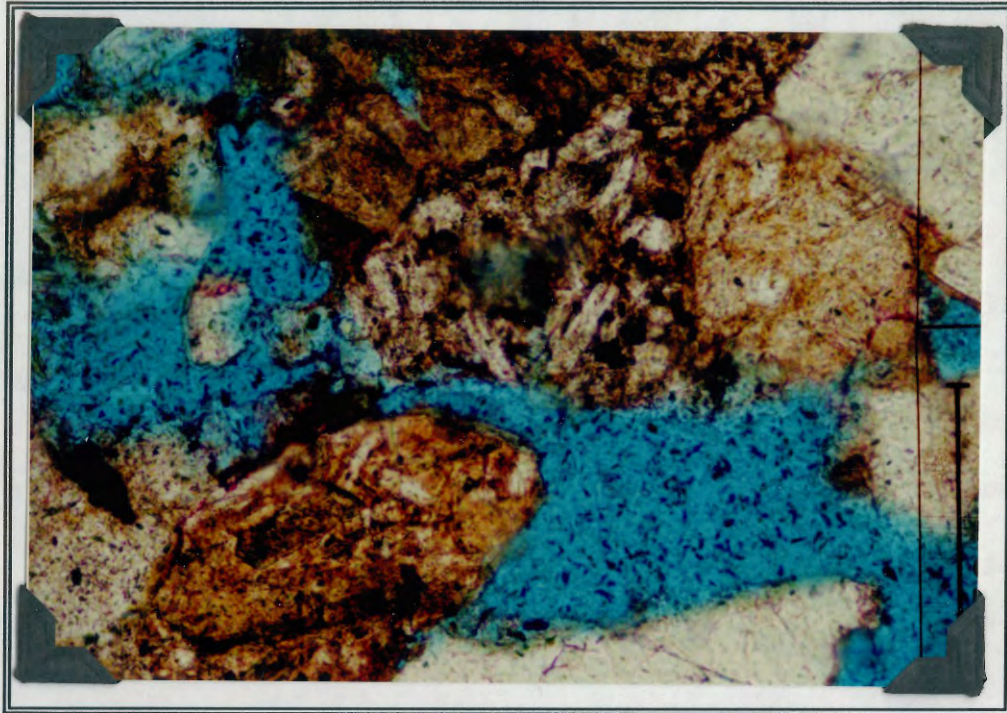


14810'-14840'




14810'-14840'






14810'-14840'



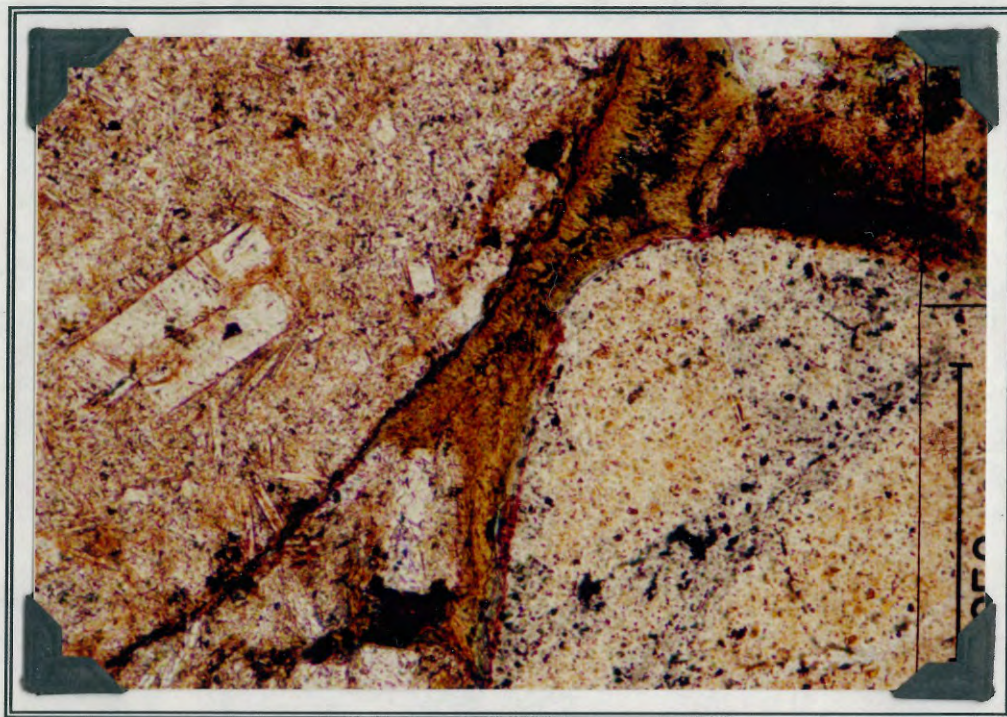
14810'-14840'



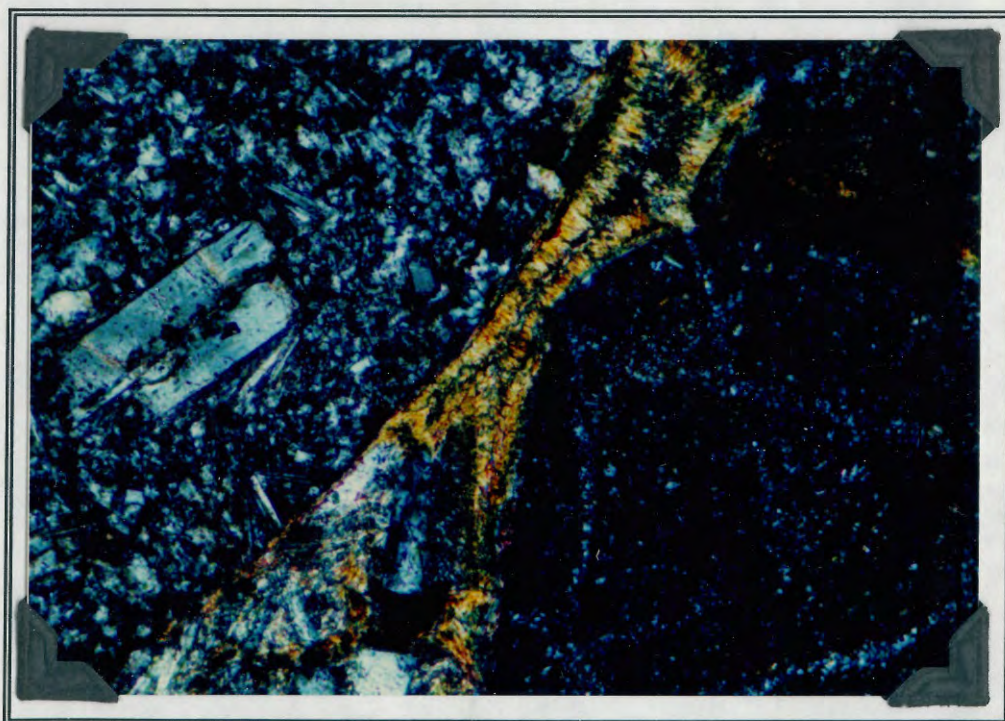


14810'-14840'



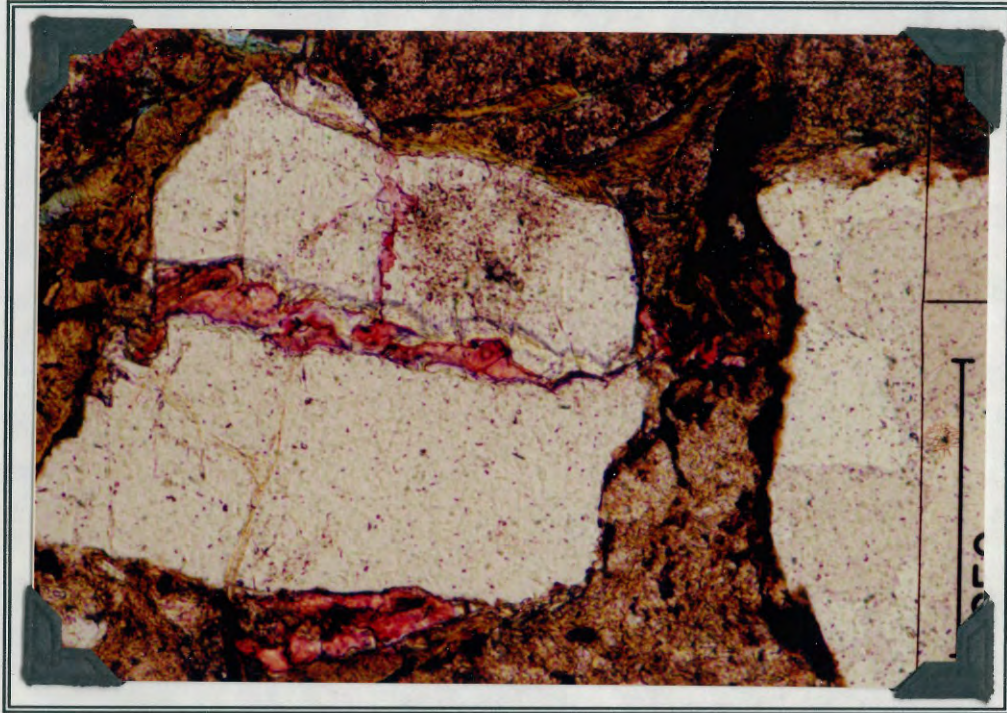


14900'-14930'

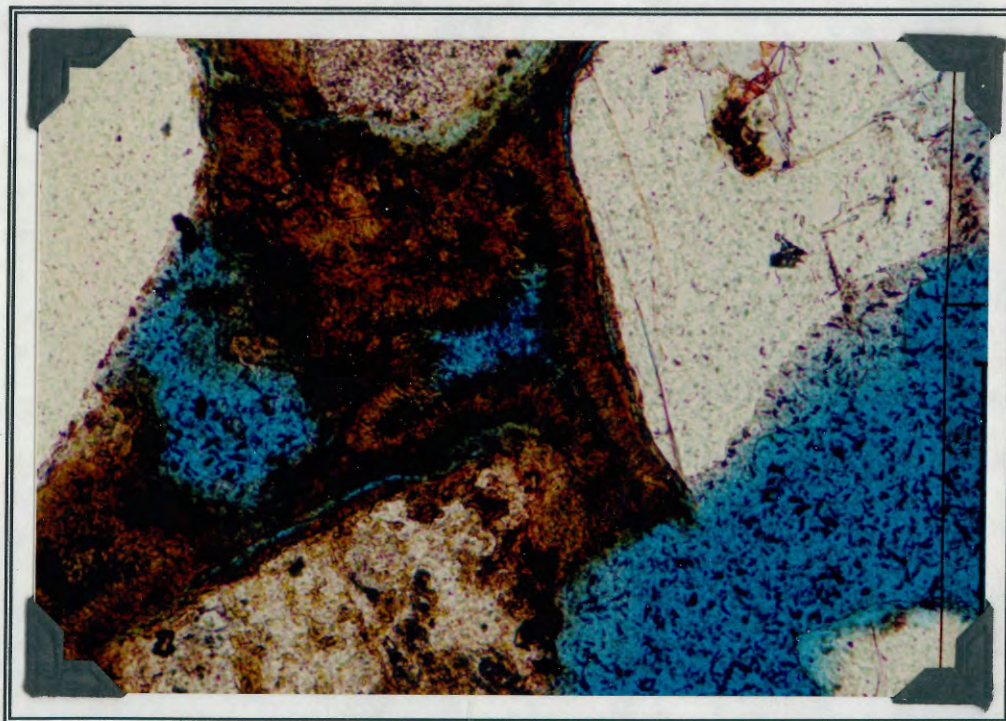


14900'-14930'  
(Crossed Nicols)





14900'-14930'




14900'-14930'






14900'-14930'

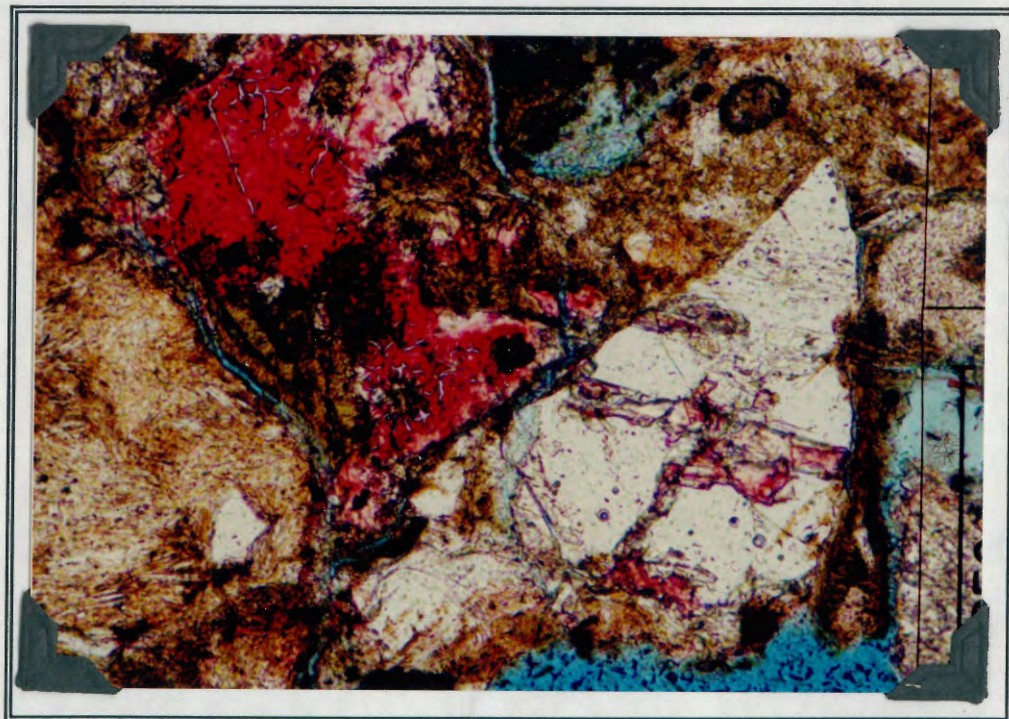


14900'-14930'



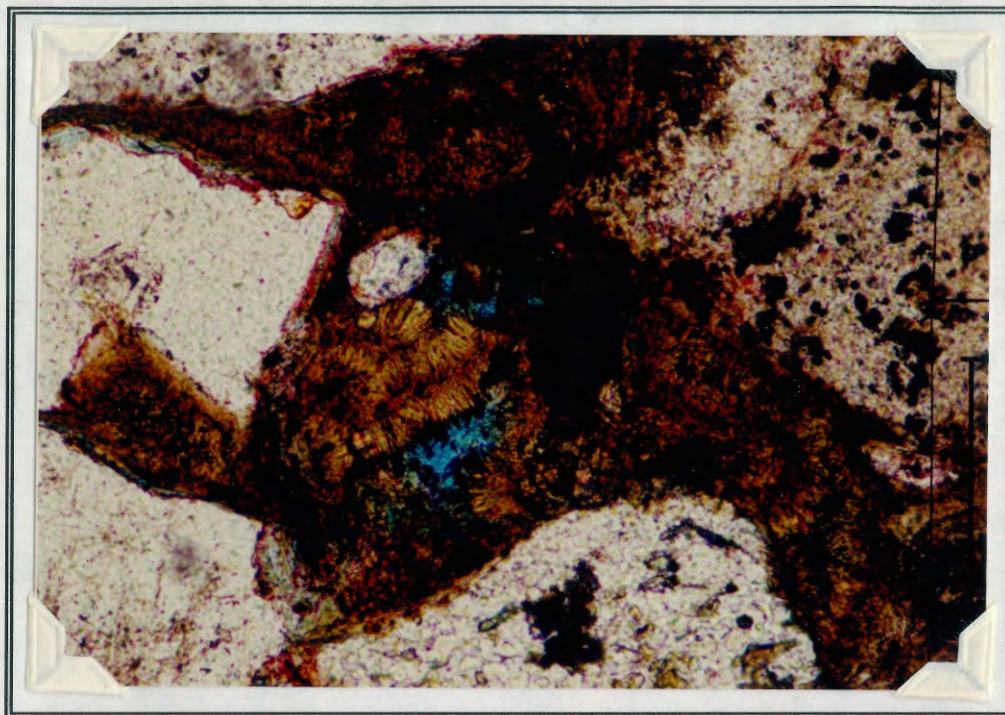


14900'-14930'




14900'-14930'






14900'-14930'




14900'-14930'



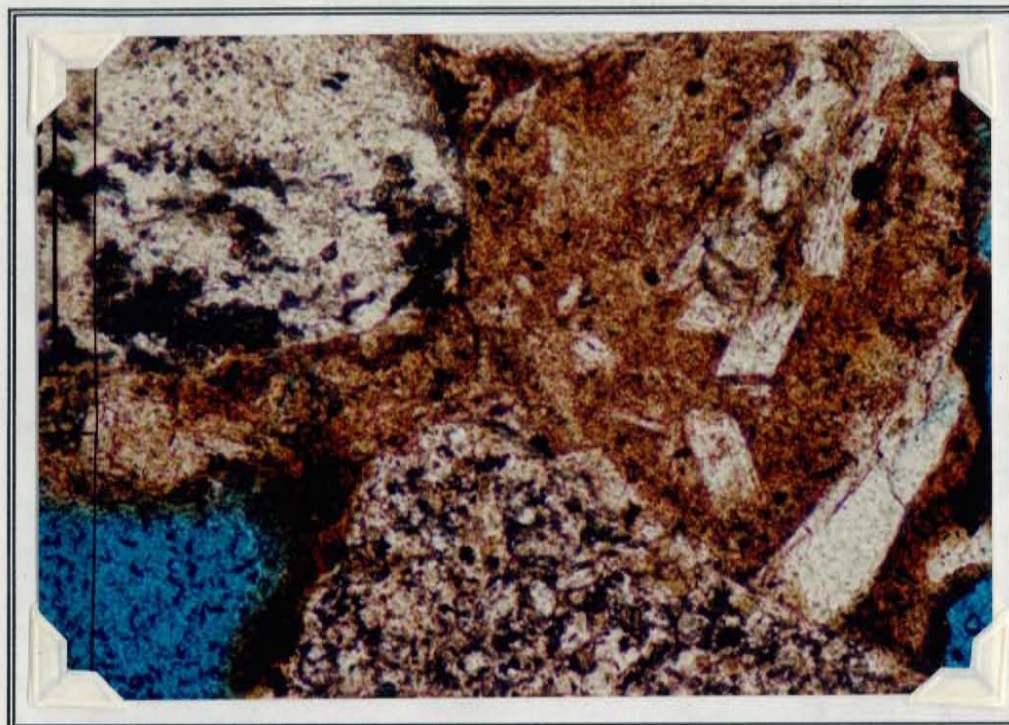


14900'-14930'

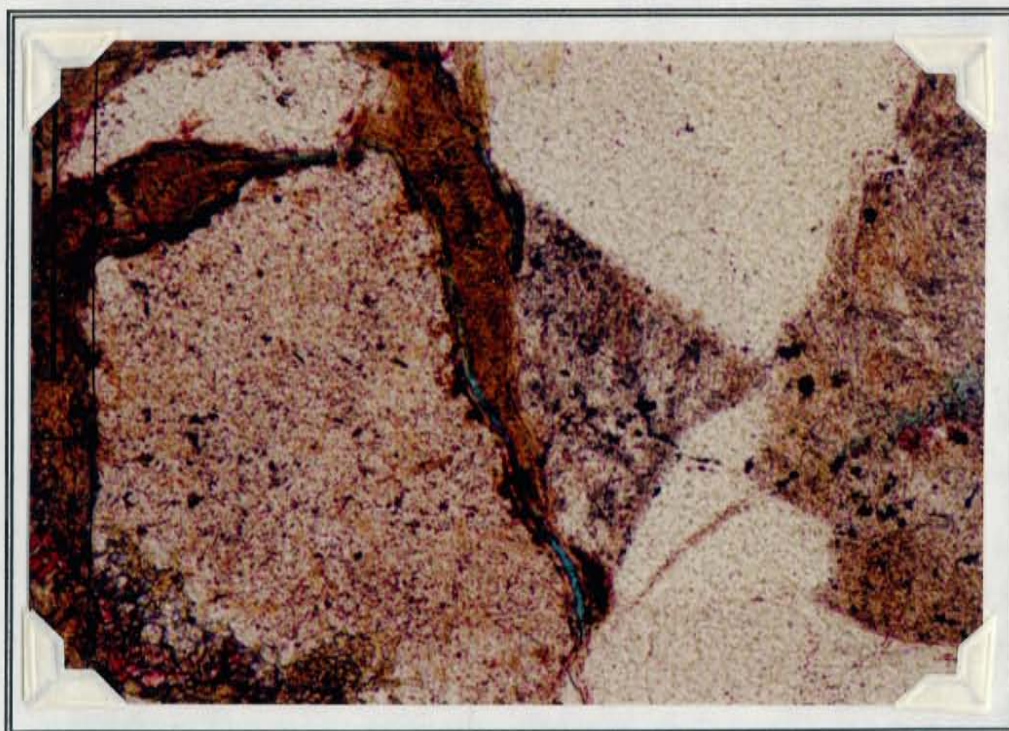


14900'-14930'



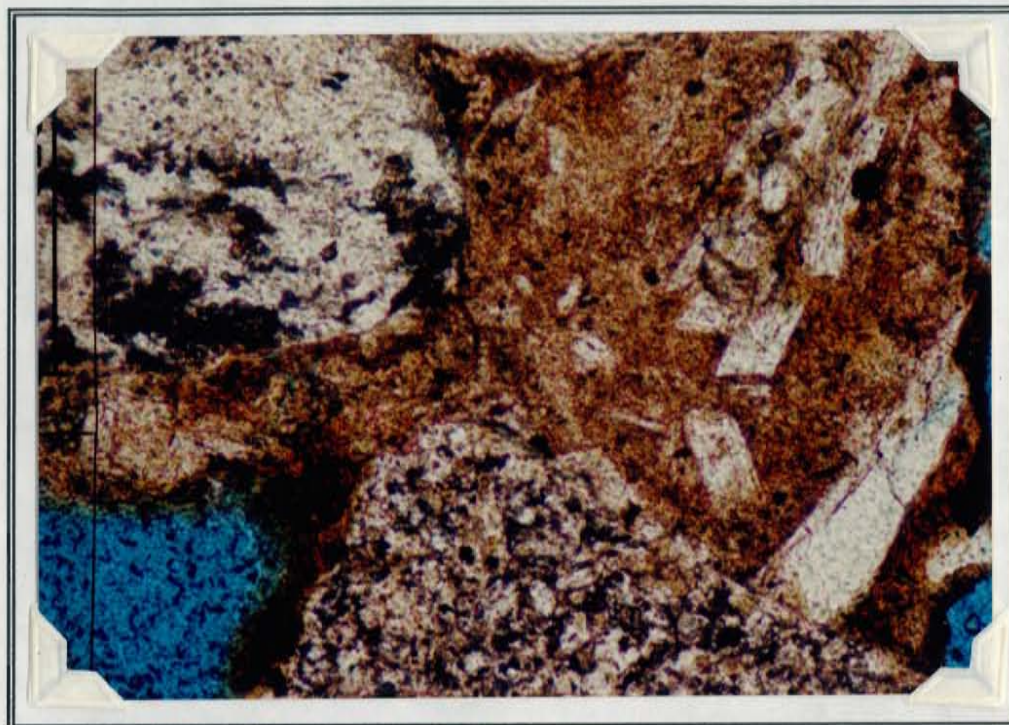


14900'-14930'

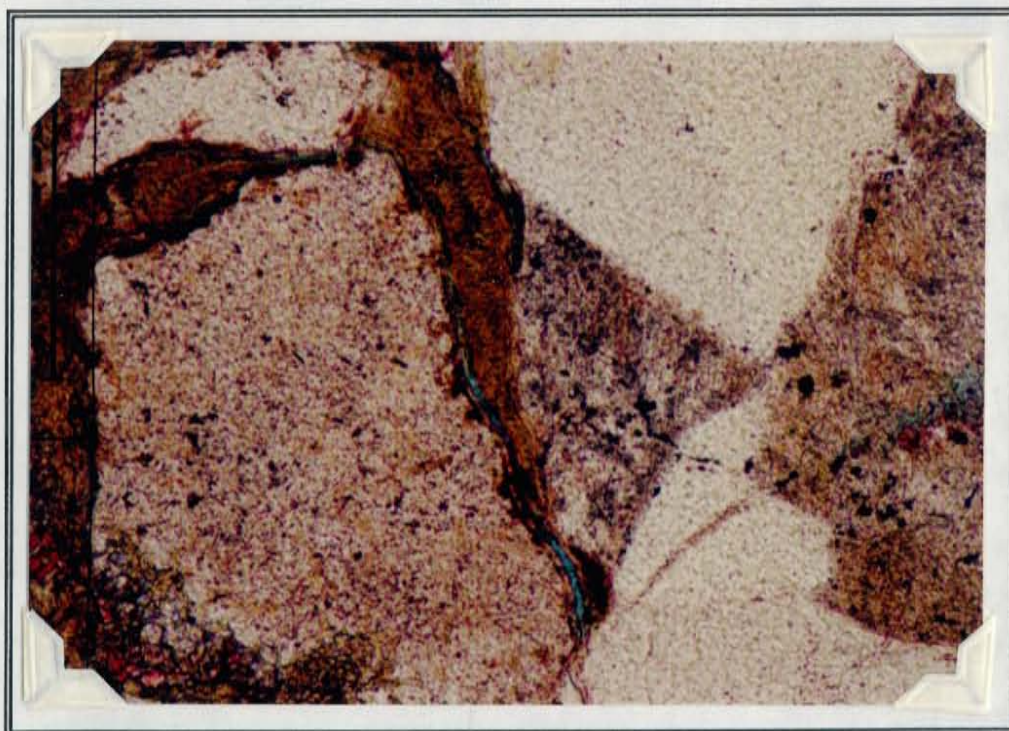


14900'-14930'



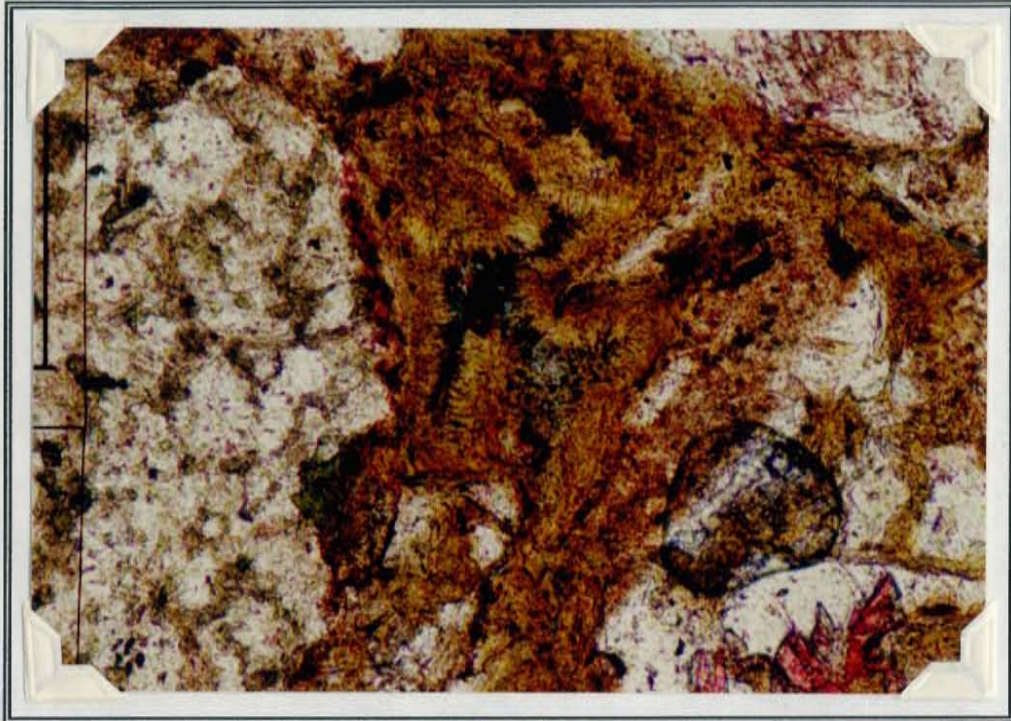


14900'-14930'




14900'-14930'






14900'-14930'




14900'-14930'






14900'-14930'




14900'-14930'



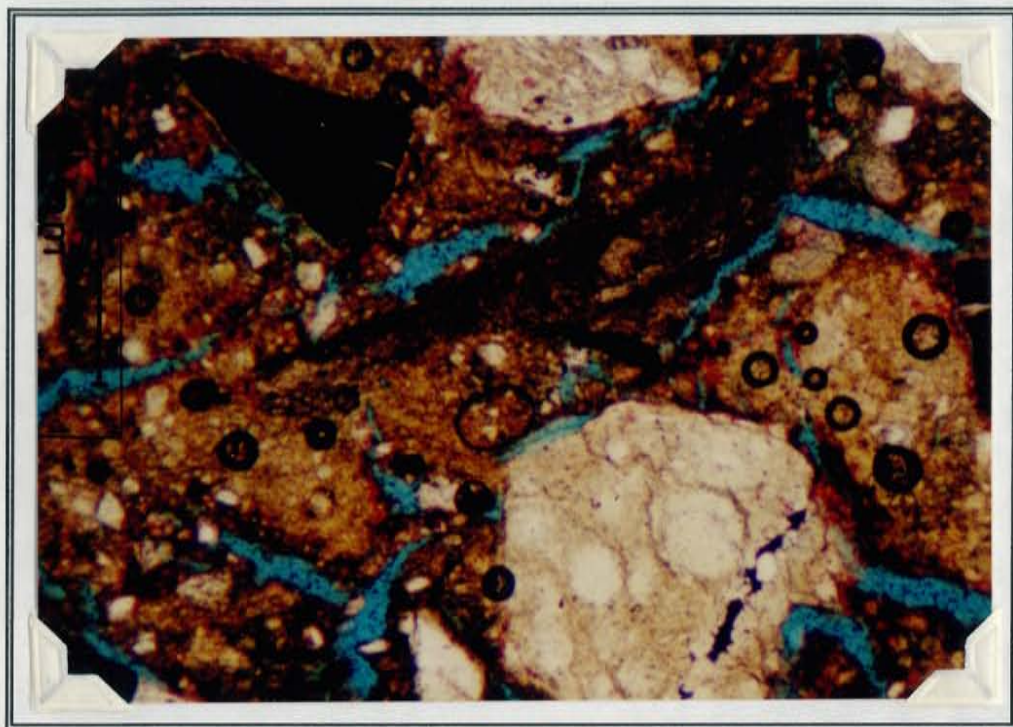


14900'-14930'

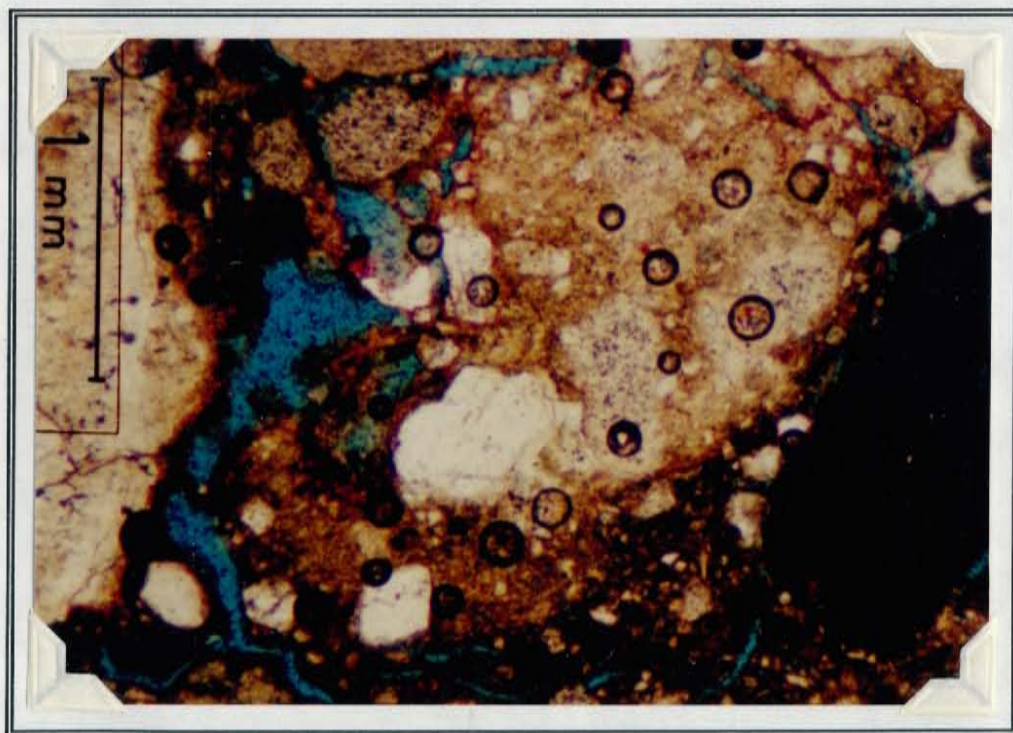


14900'-14930'






14900'-14930'

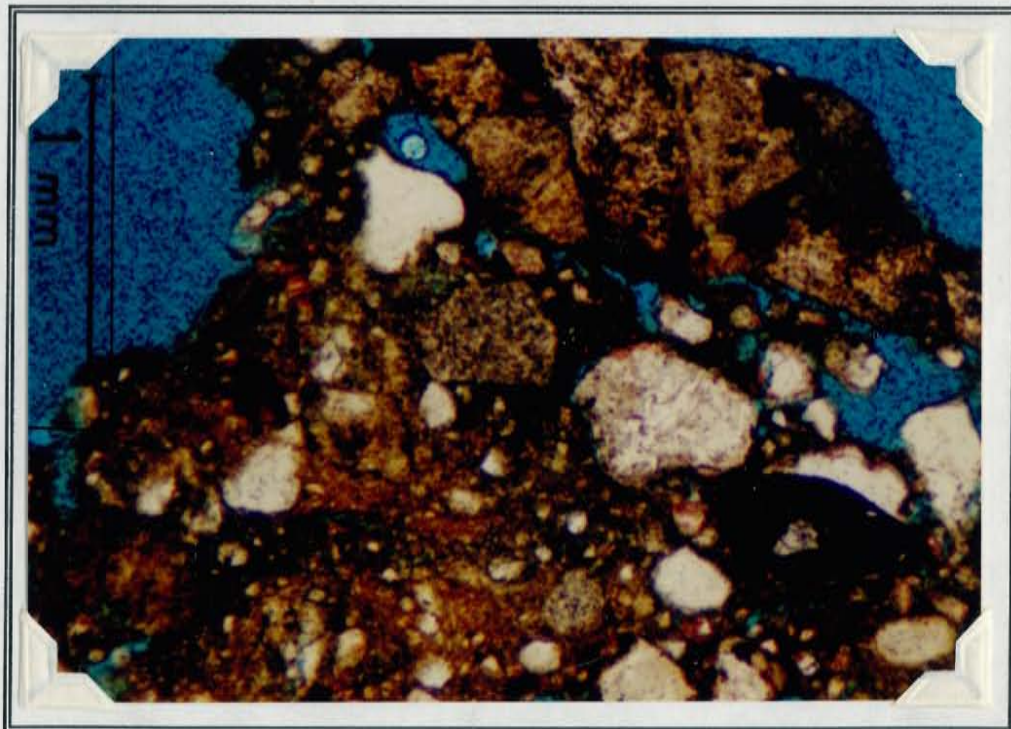


14900'-14930'






14900'-14930'



14900'-14930'





14900'-14930'