






EXPLANATION


- 


HORNBLENDITE OR PYROXENITE
- 


OBSERVED PEGMATITE ZONE
- 

PEGMATITE AREA INFERRED FROM STUDY OF AERIAL PHOTOGRAPHS
- 

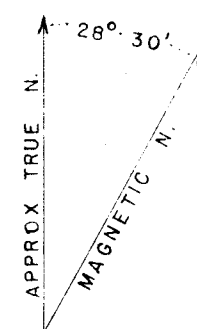
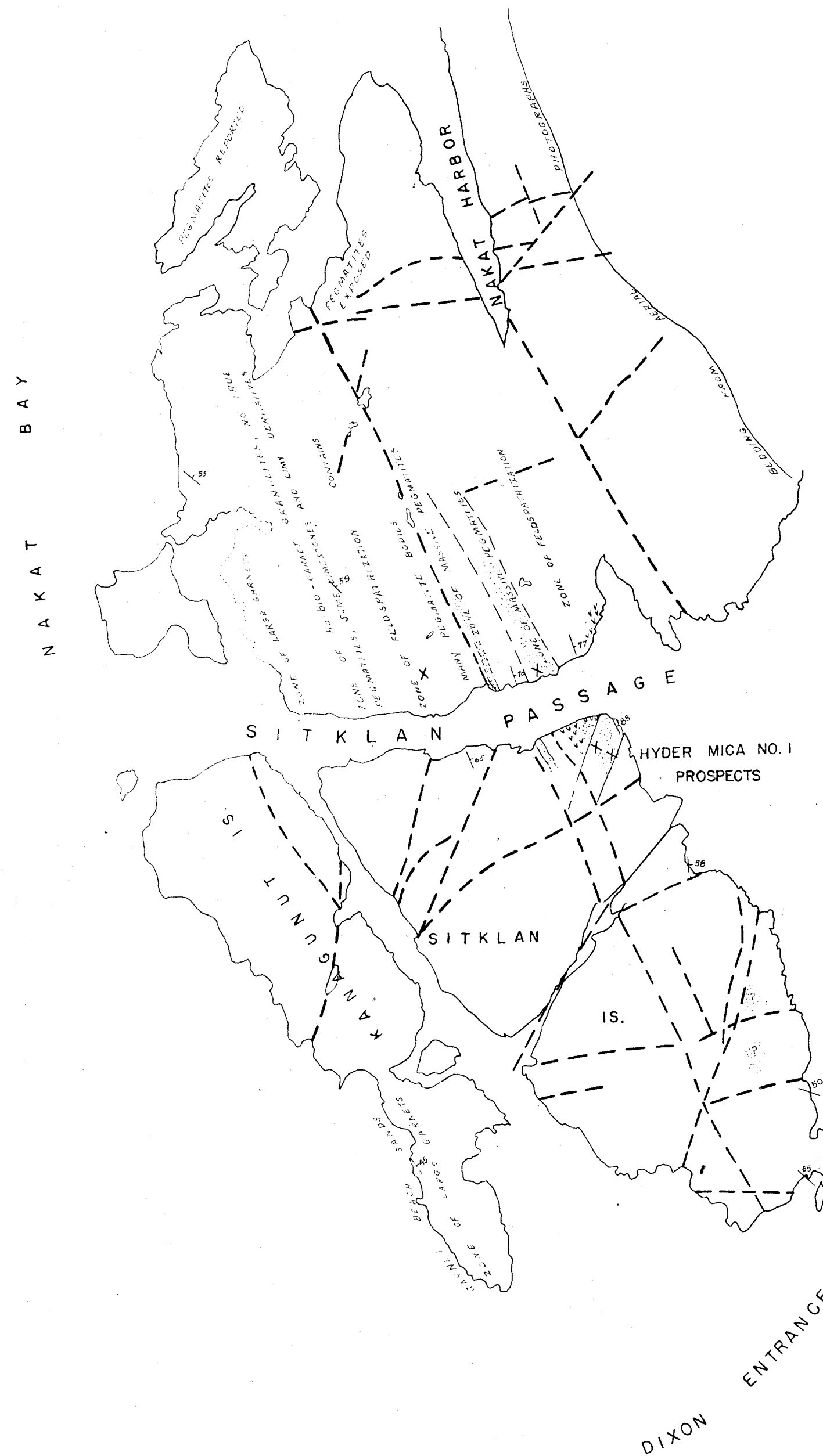
CONTACT, DASHED WHERE APPROXIMATE OR INFERRED
- 

OBSERVED FAULT
- 

FAULT INFERRED FROM AERIAL PHOTOGRAPHS
- 

STRIKE AND DIP OF BEDS
- 

MICA PROSPECT



This report is preliminary and has not been
edited or reviewed for conformity with U. S.
Geological Survey standards and nomenclature.

GEOLOGY BY C. L. SAINSBURY 1953-54

BASE MAP FROM AERIAL PHOTOGRAPHS

GENERALIZED GEOLOGIC MAP OF PEGMATITE AREA
NEAR SITKLAN PASSAGE, SOUTHEASTERN ALASKA