
Basemaps for Geologic Maps at the Indiana Geological and Water Survey

Matthew Johnson Cartographic Specialist & Digital Archivist

Not my first rodeo!

SAC Menre's Croek Recreation Area MONROE LAKE STATE ESERVOI CHARLES C AT P DEAN 2 ILDERNESS



Creating your own basemap...

Pros...

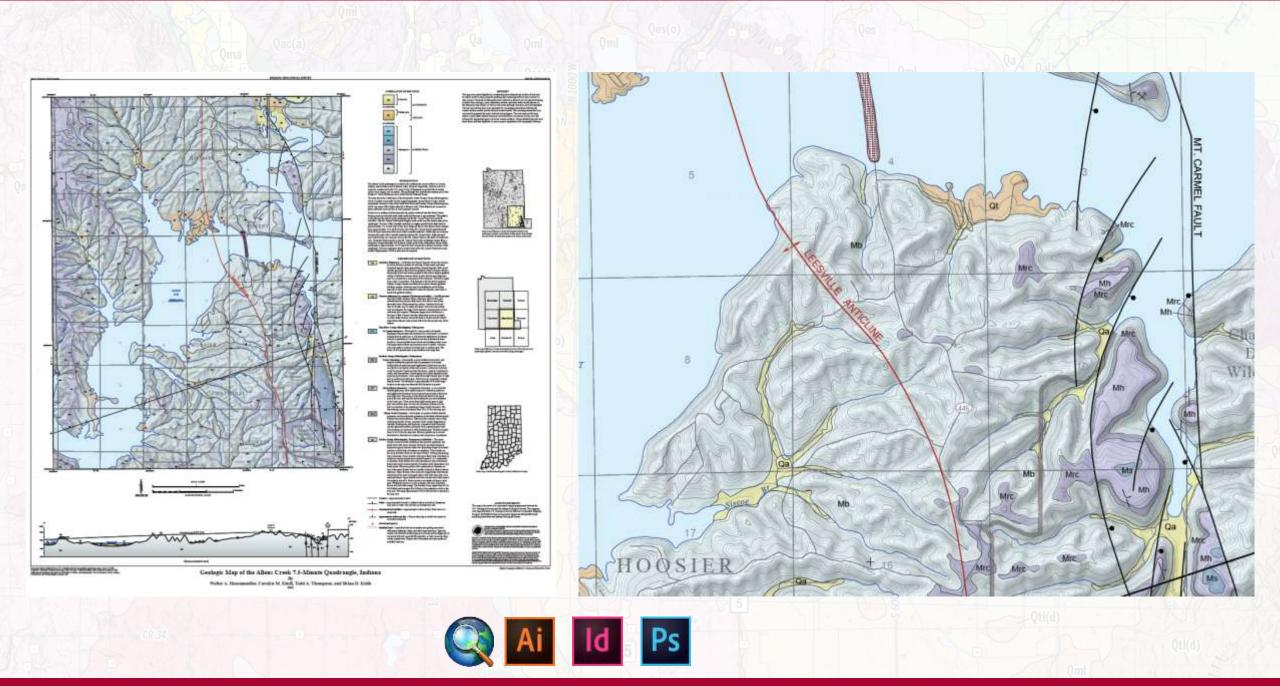
- Full control of symbology
- Label placement
- Opacity control
- Design for final use
- Updated map for field work
- Consistent look for maps
- Custom scales

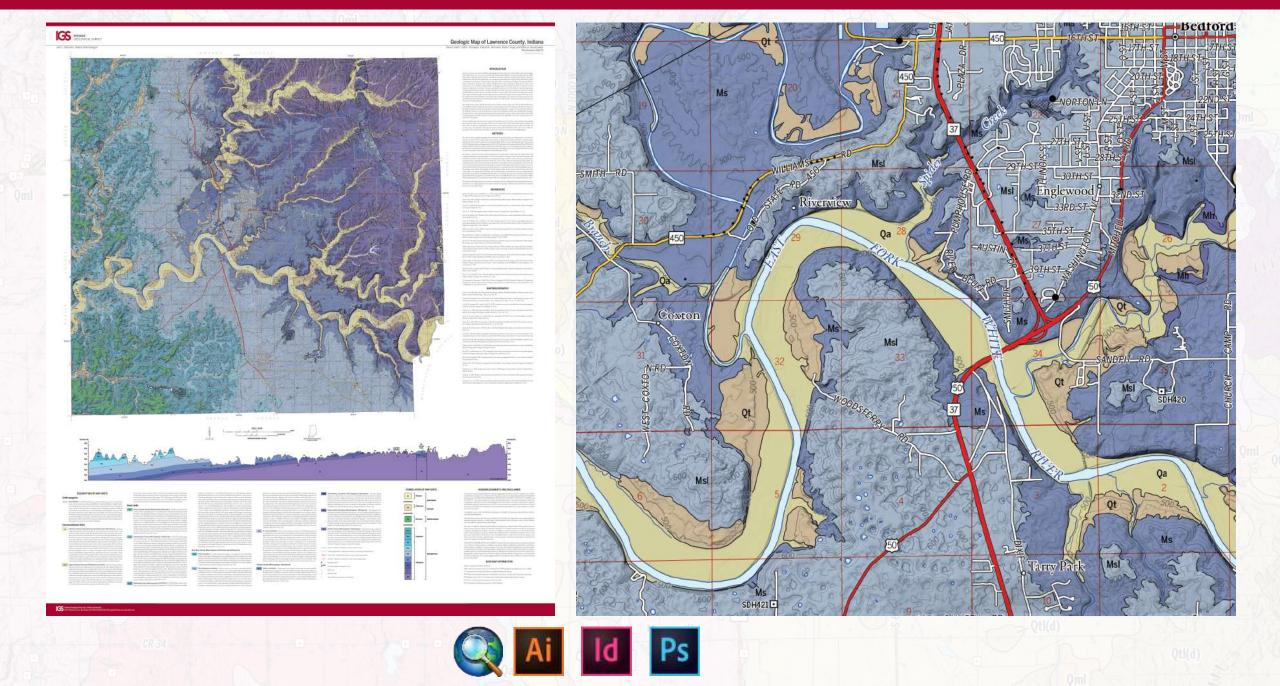
Cons...


- Time constraints
- Data availability
 - Software
- Limited staff
 - Lack of training

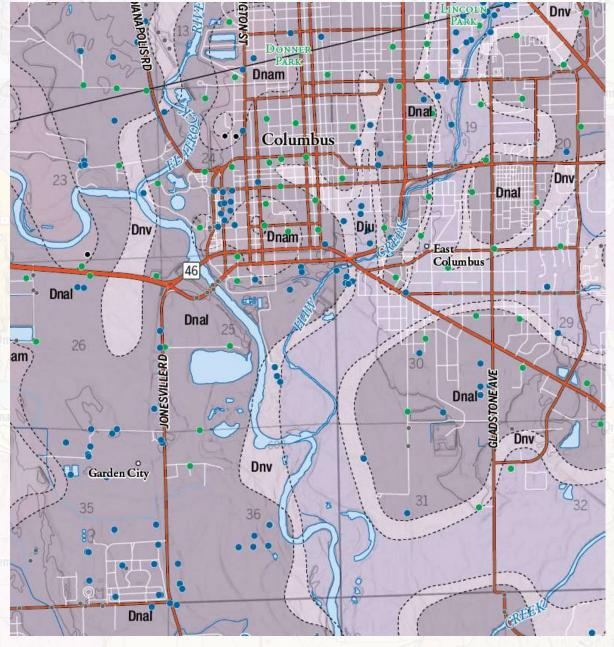
Data used for IGWS basemaps

- 2016–2020 Indiana lidar data for shading and contours
- Transportation network from county centerlines and/or OpenStreetMap.org
- Boundary data from IndianaMap.org
- Hydrography from U.S. Geological Survey NHD (local resolution)
- Census and USGS Populated places for towns and cities




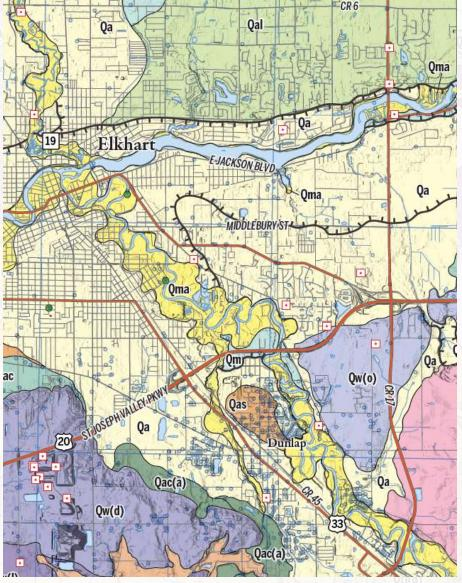





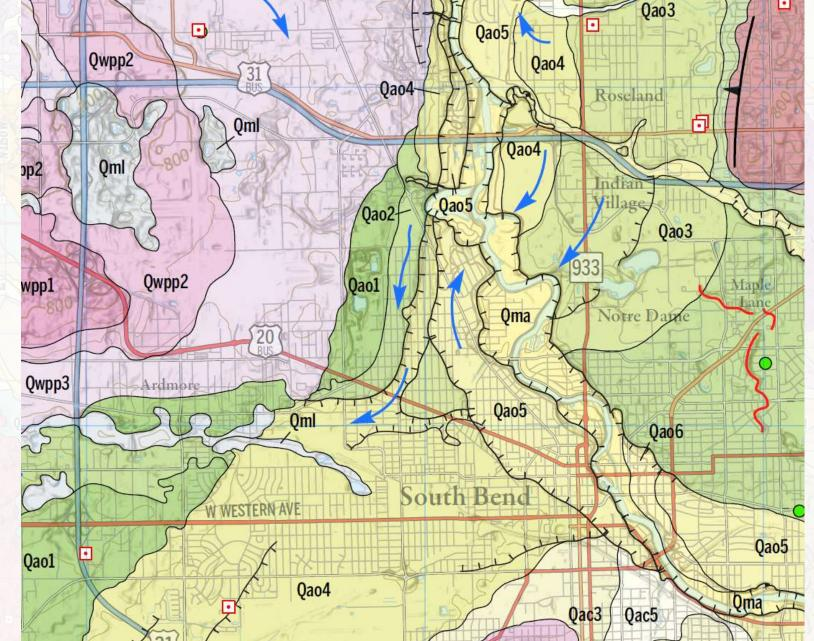


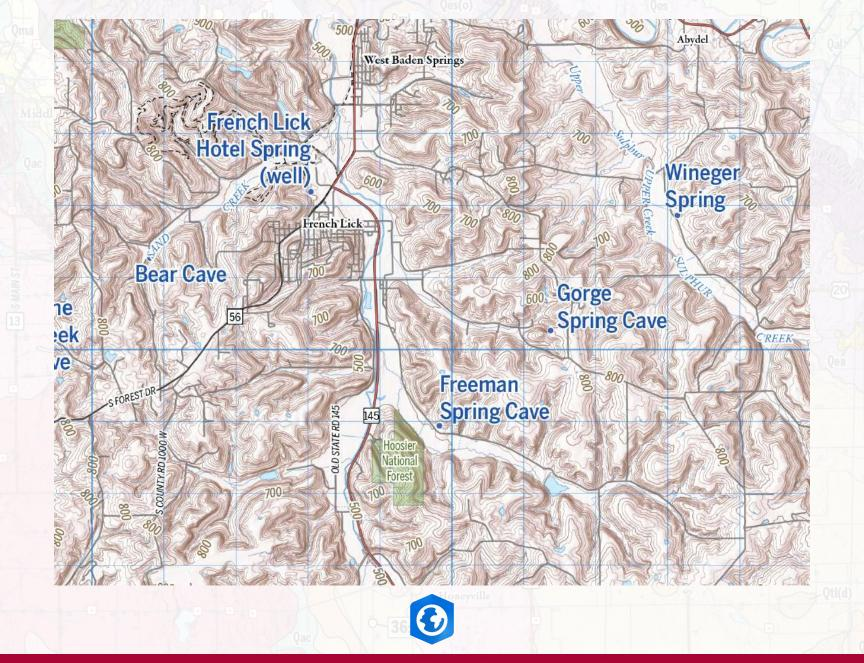
2020 Esri ICA/IMIA Recognition of Excellence in Cartography Award











Including the basemap with GeMS?

- User will be up and running quickly
- Include fonts and symbols
- Include a basemap.gbd
- Shading, DEMs, surfaces?
- Software issues?
- Basemap metadata?

quaternary_EastSouthBend_in_100k.gdb

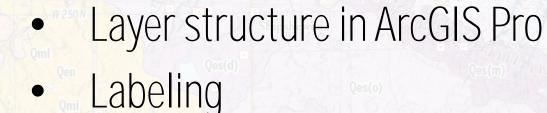
- CorrelationOfMapUnits
- GeologicMap
 - DataSources
- DescriptionOfMapUnits
- 📰 GeoMaterialDict
- 💷 Glossary
- 🔲 MapInformation
- 🔟 SouthBendMapExtent
- 🖌 🗇 southBendBasemap.gdb
 - SouthBend30X60MinQuad
 - 🔄 southBend100k_Basemap_gis_osm_roads_free_1_StudyArea
 - southBend100k_Basemap_IN_CensusGazetteer2010
 - 🔄 southBend100k_Basemap_IN_LandsurveyCountyLineIN
 - southBend100k_Basemap_IN_LandsurveyCountyPolyIN
 - southBend100k_Basemap_IN_NHDArea
 - 🔄 southBend100k_Basemap_IN_NHDFlowline
 - southBend100k_Basemap_IN_NHDWaterbody
 - 🗁 southBend100k_Basemap_IN_OSM_Geofabrik_2020_08_06
 - : southBend100k_Basemap_IN_USGSPopPlaces20150202
 - Image: SouthBend100k_contour20ft
 - A southBend100k_contour20ftAnno
 - Image: SouthBend100k_Contours20ft
 - SouthBendMapExtent

Why I have gone to the darkside (ArcGIS Pro)!

- Cartographer friendly
- Data stays spatially connected



- Label automation with option to covert to editable graphics
- Easy to collaborate internally (when people make the switch)
- Layouts almost fully connected to the database
- Near term release coming for blending raster's
- Fewer files so better organization of projects
- Overprinting recently implemented into symbology and labels



DEMO


3

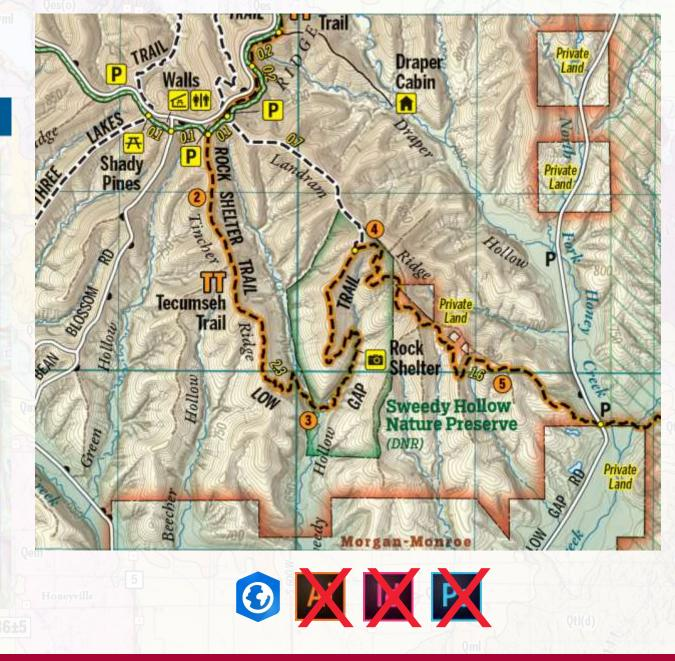
ArcGIS Pro

- Layout design and pulling in database attributes
 - Map automation using map series (used in our Petroleum well maps)

Some future work...

Topographic Trail Maps





Questions?

Matthew Johnson Cartographic Specialist and Digital Archivist mrj21@indiana.edu