

STATE OF ALASKA GEOPORTAL BEHIND THE SCENES

ERIN NOVAKOVICH, CO-CHAIR ENTERPRISE TECHNICAL WORKING GROUP

ALASKA GEOSPATIAL OFFICE GIS CELEBRATION

NOVEMBER 14, 2022



AGENDA

- What we've been up to
- How does the geoportal work?
- What is next?
- Questions?



REVISITING THE CHARTER GOALS

Goal 1	Build Data Roads • Streamline data access
Goal 2	Craft the Rules of the Road •Improve data management and governance
Goal 3	Connect the Roads •Interagency data sharing
Goal 4	Boost the Drivers • Spur data use and technical competency

METADATA FOCUS GROUP





AGC Enterprise GIS WG Metadata Data and Maps AGC Resources Members Only

Metadata

Metadata is information that describes an item. It provides a way to document information about your data so that potential users of that data will be able to see if it is suitable for their needs. Metadata allows for the effective sharing of data and knowledge across an organization or a larger community of GIS users.

In ArcGIS Online, an item's metadata is created, edited, and viewed on the item page. Item details include the title, the type, and the source, author, last modified date, thumbnail, and tags. Within ArcGIS, metadata is saved with the item it describes.

Tools

The Enterprise GIS Technical Working Group recommends these free and open source tools.

USGS Metadata Wizard

Create and update singular metadata files.

View

USGS Metadata Validator

Bulk creation and updates of metadata files.

View

USGS Resources

Bulk creation and updates of metadata files.

View

Tags

GeoJobe Admin Tools

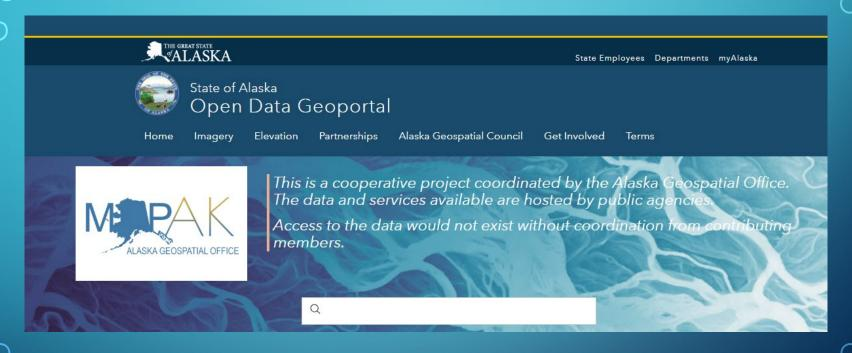
Maintain tagging and more in your organization with this tool.

View

Using Tags Effectively

Learn about tagging in this ESRI blog article.

besterne Geolortal BLM ACC Fire test ADD berry freetry and the feet of the control of the contro
Tagging Data for the Alaska Geoportal
Get awesome info with this informative StoryMan



• ArcGIS Hub site



DATA THEMES



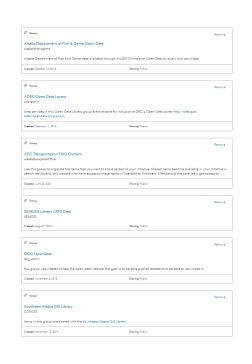
FRAMEWORK DATASETS

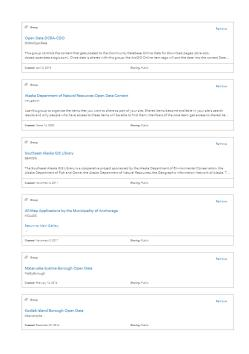


Tagging Story map:

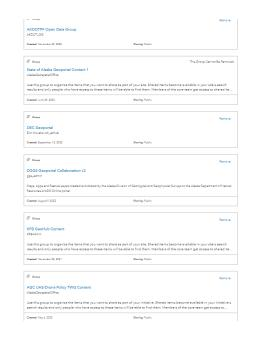
https://arcg.is/0Dia9C

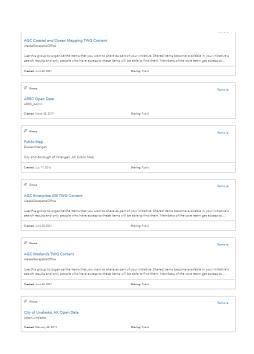


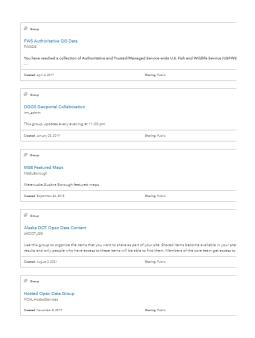




GROUPS







GROUPS



Local











Matanuska-Susitna Borough

Kenai Peninsula Borough

City and Borough Of Wrangell

Kodiak Island Borough

Anchorage







City of Unalaska

Alaska Railroad

Southeast Alaska GIS Library













City & Borough of Juneau

Denali Borough Lands

North Slope Borough

Fairbanks North Star Borough

Haines Borough

Gateway Borough

State



Department of Fish And Game



Department of Natural Resources



Department of Environmental Conservation



Department of Transportation & Public Facilities



Alaska Interagency Coordination Center



Division of Community and Regional Affairs

WHERE ARE WE GOING?

- Future for the geoportal
- Defining Alaska's data themes
- Continue to develop close agency partnerships
- Automation!

THE KEY TO SUCCESS IS YOU!



QUESTIONS CONTACT INFO

<u>Erin.Novakovich@alaska.gov</u>

907-269-8845

Tagging Story map: https://arcg.is/0Dia9C

Alaska Geoportal: https://gis.data.alaska.gov/

Enterprise Working Group:

https://agc-enterprise-gis-soa-dnr.hub.arcgis.com/