

STATE OF ALASKA DEPARTMENT OF NATURAL RESOURCES

Alaska Geologic Materials Center Data Report No. 364

No. 364: Advanced Rock Properties Study on Core samples from 8 wells in Alaska: Drew Pt #1, East Simpson Test Well #1, East Simpson #2, Ikpikpuk #1, J.W. Dalton #1, Seabee #1, Topogoruk Test #1, and W. Dease #1



Received June, 2009



Zip archive (378 Kb) available for download from DGGS

All data reports may be downloaded free of charge from the **DGGS website**.

GMC Data Report 364 1 of 154



Petroleum Services Division

Core Laboratories Canada, Ltd. 2810 - 12 Street N.E. Calgary, Alberta, Canada T2E 7P7 Tel: (403) 250-4000 Fax: (403) 250-5120 www.corelab.com

October 29, 2008

Talisman Energy Inc. 3400, 888 3rd Street SW Calgary, Alberta T2P 5C5

Attention:

Jim Deering

Subject:

Advanced Rock Properties Study

Alaska wells - Drew Point #1, East Simpson #1, East Simpson #2, Ikpikpuk #1, J.W. Dalton #1, Seabee #1, Topogoruk #1, W. Dease #1

File Number: 52132-08-6055

Dear Mr. Deering:

Core Laboratories is pleased to present this final report of *Mercury Injection Capillary Pressure* study performed on core samples from the subject wells.

We appreciate the opportunity to be of service to *Talisman Energy Inc*. Should you have any questions or if we may be of further assistance, please do not hesitate to contact us.

Sincerely,

CORE LABORATORIES CANADA LTD.

Lyle Melin, P.Eng.

Quality Control Engineer

Advanced Rock Properties

LM/RC/kb

Encl.

BSI (50 9001.2200 F5 51956

Raymond Chan, BAPET Project Coordinator

Advanced Rock Properties

ADVANCED ROCK PROPERTIES STUDY for TALISMAN ENERGY INC.

ALASKA WELLS (DREW POINT #1, EAST SIMPSON #1, EAST SIMPSON #2, IKPIKPUK #1, J.W. DALTON #1, SEABEE #1, TOPOGORUK #1, W. DEASE #1)

2008-10-29

52132-08-6055





PROGRAM PARTICIPANTS

Τa	horatory	Measurements	and	Data	Review
La	DOTARDIY	Measurements	and	Dum	

Wayne Ni

Dale Habermiller

Report Preparation and Review

Raymond Chan, BAPET

Technical and Final Review

vle Melin, P.Eng.





TABLE OF CONTENTS

Section 1

Results and Discussion Table 1.1: Alaska Summary of Mercury Injection Capillary Pressure Results

Section 2

Chronological Sequence of Events Advanced Rock Properties Procedures

Section 3

Sample Identification

Section 4

Alaska Mercury Injection Capillary Pressure





RESULTS AND DISCUSSION

At the request of Talisman Energy Inc., Core Laboratories Canada Ltd. has conducted an Advanced Rock Properties study on core samples from eight (8) wells in Alaska, i.e., Drew Point #1, East Simpson #1, East Simpson #2, Ikpikpuk #1, J.W. Dalton #1, Seabee #1, Topogoruk #1, and W. Dease #1. Samples represent the Albian – Torok and Albian – Nanushuk formations in Alaska.

In total, twenty (20) mercury injection capillary pressure tests were conducted. Sample W.Dease #1 1915' failed during the mercury injection capillary pressure measurement and as a result only nineteen (19) mercury injection capillary pressure results are presented in this report.

Results of the study are summarized in Table 1.1 in this section. Detailed discussion of test results is provided below.

Sample Preparation

A total of twenty (20) rock chunks were prepared for Mercury Injection Capillary Pressure testing. The samples were cleaned with toluene and methanol to ensure removal of all hydrocarbons and salts and then vacuum oven dried at 100°C for twenty-four hours. Due to the size and non-cylindrical shape of the samples, Pressure Decay Profile Permeameter was used to measure the ambient air permeability of all samples.

The ambient porosity and air permeability of all Alaska samples ranged from 8.4% to 29.0% and 0.05 mD to 776 mD, respectively.

The petrophysical properties of ambient porosity, air permeability, grain density and lithological description of the samples are presented in Section 3.

Alaska Mercury Injection Capillary Pressure

Table 1.1 summarizes mercury injection capillary pressure results with respect to minimum wetting phase saturation, threshold pressure, and median pore throat radius. Minimum wetting phase saturations are reported at an arbitrary laboratory air-mercury capillary pressure of 2020 psia.

The height above free water level was calculated based on provided oil and brine densities of 30 degree API oil and 15000 PPM NaCl, respectively for Alaska well





samples. The densities are then calculated to reservoir temperature using provided formula [Temperature (${}^{\circ}F$) = 40 + 0.0169269 * depth (feet)] with the exception of samples from the Seabee #1 well in which the reservoir temperature was 120 ${}^{\circ}F$. The details of the test results are presented in Section 4.

Drew Point #1 Well (Albian - Torok)

The minimum pressure for mercury to intrude into the largest pore space of sample, also known as threshold pressure for Sample 5904' was 570 psia. Minimum wetting phase saturation at 2020 psia air-mercury capillary pressure or 1820 feet above free water level was 48.3%. The height above free water level was calculated based on oil density gradient of 0.366 psi/ft and water density gradient of 0.431 psi/ft. The median pore throat radius was 0.057 micron.

This sample displayed uni-modal pore throat size distribution.

East Simpson #1 Well (Albian - Torok)

The threshold pressure for Sample 5130' was 370 psia. Minimum wetting phase saturation at 2020 psia air-mercury capillary pressure or 1850 feet above free water level was 38.8%. The height above free water level was calculated based on oil density gradient of 0.368 psi/ft and water density gradient of 0.432 psi/ft. The median pore throat radius was 0.086 micron.

This sample displayed uni-modal pore throat size distribution.

East Simpson #2 Well (Albian - Nanushuk)

The threshold pressure ranged from 11.5 psia to 53.2 psia. Minimum wetting phase saturation at 2020 psia air-mercury capillary pressure or 1960 feet above free water level ranged from 8.4% to 27.4%. The height above free water level was calculated based on oil density gradient of 0.376 psi/ft and water density gradient of 0.437 psi/ft. The median pore throat radius ranged from 0.477 micron to 6.260 microns.

All samples displayed uni-modal pore throat size distribution.

East Simpson #2 Well (Albian - Torok)

The threshold pressure ranged from 79.4 psia to 140 psia. Minimum wetting phase saturation at 2020 psia air-mercury capillary pressure or 1830 feet above free water level ranged from 19.9% to 31.4%. The height above free water level was calculated based on





oil density gradient of 0.365 psi/ft and water density gradient of 0.430 psi/ft. The median pore throat radius ranged from 0.202 micron to 0.433 micron.

All samples displayed uni-modal pore throat size distribution.

Ikpikpuk #1 Well (Albian – Torok)

The threshold pressure for Sample 7141.5' was 330 psia. Minimum wetting phase saturation at 2020 psia air-mercury capillary pressure or 1800 feet above free water level was 33.8%. The height above free water level was calculated based on oil density gradient of 0.362 psi/ft and water density gradient of 0.428 psi/ft. The median pore throat radius was 0.141 micron.

This sample displayed uni-modal pore throat size distribution.

J.W. Dalton #1 Well (Albian - Torok)

The threshold pressure ranged from 17.3 psia to 46.3 psia. Minimum wetting phase saturation at 2020 psia air-mercury capillary pressure or 1870 feet above free water level ranged from 28.3% to 34.3%. The height above free water level was calculated based on oil density gradient of 0.369 psi/ft and water density gradient of 0.433 psi/ft. The median pore throat radius ranged from 0.223 micron to 0.391 micron.

All samples displayed multi-modal pore throat size distribution.

Seabee #1 Well (Albian - Torok)

The threshold pressure ranged from 46.1 psia to 2010 psia. Minimum wetting phase saturation at 2020 psia air-mercury capillary pressure or 1870 feet above free water level ranged from 28.1% to 100%. The height above free water level was calculated based on oil density gradient of 0.369 psi/ft and water density gradient of 0.433 psi/ft. The median pore throat radius ranged from 0.014 micron to 0.278 micron.

Sample 5392' displayed multi-modal pore throat size distribution and Sample 5396' displayed uni-modal pore throat size distribution.

Topogoruk #1 Well (Albian – Torok)

The threshold pressure for Sample 5974' was 330 psia. Minimum wetting phase saturation at 2020 psia air-mercury capillary pressure or 1830 feet above free water level was 30.5%. The height above free water level was calculated based on oil density





gradient of 0.366 psi/ft and water density gradient of 0.431 psi/ft. The median pore throat radius was 0.133 micron.

This sample displayed uni-modal pore throat size distribution.

The mercury injection data are corrected for conformance. Conformance is defined as that apparent injection that occurs as mercury fills in around the irregular surfaces of the sample prior to actual injection. These data are removed from the injected volumes, otherwise the median pore throat size would be erroneously large and the reported saturations would be less than actual. The wetting phase refers to mercury vapor.

Pore Size Distribution

Pore size distribution was calculated from the mercury injection test results. These data are typically used for pore geometry characterizations and comparisons. The distribution of pore throat sizes can often help to evaluate the results of other analyses performed on the same, or similar companion, samples. It can also aid in designing filtration requirements for injection projects. Textural effects and pore size distribution are major factors affecting irreducible water saturations, and hence the extent and height of a reservoir's transition zone.

In general, pore throat radii can be divided into several categories which can be used in the classification and grouping of the test samples. Microporosity is often defined as pore throat radii of less than 0.50 microns. The following classification is utilized for this discussion:

Classification	Pore Radius	<u>Pore Radiu</u>	s, microns
Number	Classification	<u>Minimum</u>	Maximum
1	micro	< 0.50	0.50
2	meso	0.50	1.5
3	macro	1.5	>1.5

These ranges have been included on the pore throat radii histograms.

J-Function and System Conversions

Some of the additional data which are presented on the tabular pages are the "J - Function" and conversions of mercury injection data to (laboratory) gas-water, gas-oil, and oil-water systems. Leverett J-Function values can be used to normalize data from different samples, converting all capillary pressure data to a universal curve, which





represents a specific formation or zone. For these data, the historical J-Function equation has been modified to include a factor making the results dimensionless. Conversions of air-mercury pressures to other systems can be refined by inputting actual measured values for the "typical" parameters, which are used when measured values are not available.

Height Above Free Water

In order to calculate a corresponding height above free water for the mercury injection data, laboratory data are converted to equivalent reservoir oil-water or gas-water values and generic fluid density gradients used. Ideally, the density gradients should correspond to reservoir values at initial reservoir temperature and pressure. Height values are meant only as estimated values when standard, "typical" interfacial tension, contact angle, and density gradient parameters are used. While these values are often reasonable estimates, for more representative values actual reservoir parameter values should be input into the conversion equation.

52132-08-6055

COMPANY:

Talisman Energy Inc.

FORMATION:

Albian - Torok

WELL:

Drew Point #1

FIELD:

NA

LOCATION:

NA

COUNTRY:

Alaska

CONVERSIONS USED FOR CALCULATION OF PORE SIZE, RESERVOIR CAPILLARY PRESSURE AND HEIGHT ABOVE WATER

Mercury IFT, dynes/cm:	480
Mercury Contact Angle, degrees:	140
Reservoir Hydrocarbon IFT,dynes/cm:	25
Reservoir Contact Angle, degrees:	30
Ratio of Reservoir/Lab IFTxCOS(Contact Angle):	0.059
Hydrocarbon Density Gradient, psi/ft:	0.366
Water Density Gradient, psi/ft:	0.431

		AMBIENT	T CONDITION		MINIMUM	MEDIAN	
				MERCURY	WETTING PHASE	PORE	
			AIR	THRESHOLD	SATURATION	THROAT	
	DEPTH	POROSITY	PERMEABILITY	PRESSURE	AT 2020 psia	RADIUS	BIMODAL
SAMPLE	feet	fraction	millidarcies	psia	fraction Vp	microns	yes/no
Drew Point #1 5904'	5904.0	0.084	0.05	570	0.483	0.057	uni-modal

52132-08-6055

COMPANY:

Talisman Energy Inc.

FORMATION:

Albian - Torok

WELL:

East Simpson #1

FIELD:

NA

LOCATION:

NA

COUNTRY:

Alaska

CONVERSIONS USED FOR CALCULATION OF PORE SIZE, RESERVOIR CAPILLARY PRESSURE AND HEIGHT ABOVE WATER

480
140
25
30
0.059
0.368
0.432

		AMBIENT	CONDITION		MINIMUM	MEDIAN	
				MERCURY	WETTING PHASE	PORE	
			AIR	THRESHOLD	SATURATION	THROAT	
	DEPTH	POROSITY	PERMEABILITY	PRESSURE	AT 2020 psia	RADIUS	BIMODAL
SAMPLE	feet	fraction	millidarcies	psia	fraction Vp	microns	yes/no
East Simpson #1 5130'	5130.0	0.106	0.13	370	0.388	0.086	uni-modal

52132-08-6055

COMPANY:

Talisman Energy Inc.

FORMATION:

Albian - Nanushuk

WELL:

East Simpson #2

FIELD:

NA

LOCATION:

NA

COUNTRY:

Alaska

CONVERSIONS USED FOR CALCULATION OF PORE SIZE, RESERVOIR CAPILLARY PRESSURE AND HEIGHT ABOVE WATER

Mercury IFT, dynes/cm:	480
Mercury Contact Angle, degrees:	140
Reservoir Hydrocarbon IFT,dynes/cm:	25
Reservoir Contact Angle, degrees:	30
Ratio of Reservoir/Lab IFTxCOS(Contact Angle):	0.059
Hydrocarbon Density Gradient, psi/ft:	0.376
Water Density Gradient, psi/ft:	0.437

TABLE 1.1: ALASKA SUMMARY OF MERCURY INJECTION CAPILLARY PRESSURE RESULTS

		AMBIENT	CONDITION		MINIMUM	MEDIAN	
				MERCURY	WETTING PHASE	PORE	
			AIR	THRESHOLD	SATURATION	THROAT	
	DEPTH	POROSITY	PERMEABILITY	PRESSURE	AT 2020 psia	RADIUS	BIMODAL
SAMPLE	feet	fraction	millidarcies	psia	fraction Vp	microns	yes/no
East Simpson #2 2388'	2388.0	0.290	103	11.5	0.084	6.260	uni-modal
East Simpson #2 2392'	2392.0	0.281	776	14.4	0.120	4.980	uni-modal
East Simpson #2 2395.5'	2395.5	0.265	660	20.3	0.236	1.800	uni-modal
East Simpson #2 2399.5'	2399.5	0.213	3.29	53.2	0.185	0.477	uni-modal
East Simpson #2 2405'	2405.0	0.263	67.6	20.3	0.274	1.160	uni-modal

52132-08-6055

COMPANY:

Talisman Energy Inc.

FORMATION:

Albian - Torok

WELL:

East Simpson #2

FIELD:

NA

LOCATION:

NA

COUNTRY:

Alaska

CONVERSIONS USED FOR CALCULATION OF PORE SIZE, RESERVOIR CAPILLARY PRESSURE AND HEIGHT ABOVE WATER

Mercury IFT, dynes/cm:	480
Mercury Contact Angle, degrees:	140
Reservoir Hydrocarbon IFT,dynes/cm:	25
Reservoir Contact Angle, degrees:	30
Ratio of Reservoir/Lab IFTxCOS(Contact Angle):	0.059
Hydrocarbon Density Gradient, psi/ft:	0.365
Water Density Gradient, psi/ft:	0.430

TABLE 1.1: ALASKA SUMMARY OF MERCURY INJECTION CAPILLARY PRESSURE RESULTS

		AMBIENT	CONDITION		MINIMUM	MEDIAN	
				MERCURY	WETTING PHASE	PORE	
			AIR	THRESHOLD	SATURATION	THROAT	
	DEPTH	POROSITY	PERMEABILITY	PRESSURE	AT 2020 psia	RADIUS	BIMODAL
SAMPLE	feet	fraction	millidarcies	psia	fraction Vp	microns	yes/no
East Simpson #2 6064'	6064.0	0.145	0.77	110	0.264	0.284	uni-modal
East Simpson #2 6066.5'	6066.5	0.137	2.78	120	0.314	0.202	uni-modal
East Simpson #2 6070'	6070.0	0.137	0.90	92.5	0.235	0.355	uni-modal
East Simpson #2 6073'	6073.0	0.136	44.8	140	0.276	0.223	uni-modal
East Simpson #2 6075.5'	6075.5	0.154	1.20	79.4	0.199	0.433	uni-modal
East Simpson #2 6076'	6076.0	0.159	0.84	79.6	0.214	0.393	uni-modal

52132-08-6055

COMPANY:

Talisman Energy Inc.

FORMATION: .

Albian - Torok

WELL:

Ikpikpuk #1

FIELD:

NA

LOCATION:

NA

COUNTRY:

Alaska

CONVERSIONS USED FOR CALCULATION OF PORE SIZE, RESERVOIR CAPILLARY PRESSURE AND HEIGHT ABOVE WATER

Mercury IFT, dynes/cm:	480
Mercury Contact Angle, degrees:	140
Reservoir Hydrocarbon IFT,dynes/cm:	25
Reservoir Contact Angle, degrees:	30
Ratio of Reservoir/Lab IFTxCOS(Contact Angle):	0.059
Hydrocarbon Density Gradient, psi/ft:	0.362
Water Density Gradient, psi/ft:	0.428

		AMBIENT	CONDITION		MINIMUM	MEDIAN	
				MERCURY	WETTING PHASE	PORE	
			AIR	THRESHOLD	SATURATION	THROAT	
	DEPTH	POROSITY	PERMEABILITY	PRESSURE	AT 2020 psia	RADIUS	BIMODAL
SAMPLE	feet	fraction	millidarcies	psia	fraction Vp	microns	yes/no
lkpikpuk #1 7141.5'	7141.5	0.127	324	330	0.338	0.141	uni-modal

52132-08-6055

COMPANY:

Talisman Energy Inc.

FORMATION:

Albian - Torok

WELL:

J.W. Dalton#1

FIELD:

NA

LOCATION:

NA

COUNTRY:

Alaska

CONVERSIONS USED FOR CALCULATION OF PORE SIZE, RESERVOIR CAPILLARY PRESSURE AND HEIGHT ABOVE WATER

Mercury IFT, dynes/cm:	480
Mercury Contact Angle, degrees:	140
Reservoir Hydrocarbon IFT,dynes/cm:	25
Reservoir Contact Angle, degrees:	30
Ratio of Reservoir/Lab IFTxCOS(Contact Angle):	0.059
Hydrocarbon Density Gradient, psi/ft:	0.369
Water Density Gradient, psi/ft:	0.433

		AMBIENT	CONDITION		MINIMUM	MEDIAN	
				MERCURY	WETTING PHASE	PORE	
			AIR	THRESHOLD	SATURATION	THROAT	
	DEPTH	POROSITY	PERMEABILITY	PRESSURE	AT 2020 psia	RADIUS	BIMODAL
SAMPLE	feet	fraction	millidarcies	psia	fraction Vp	microns	yes/no
J.W. Dalton #1 4693.5'	4693.5	0.196	12.8	46.3	0.343	0.223	multi-modal
J.W. Dalton #1 4697.5'	4697.5	0.195	135	17.3	0.283	0.391	multi-modal

52132-08-6055

COMPANY:

Talisman Energy Inc.

FORMATION:

Albian - Torok

WELL:

Seabee #1

FIELD:

NA

LOCATION:

NA

COUNTRY:

Alaska

CONVERSIONS USED FOR CALCULATION OF PORE SIZE, RESERVOIR CAPILLARY PRESSURE AND HEIGHT ABOVE WATER

Mercury IFT, dynes/cm:	480
Mercury Contact Angle, degrees:	140
Reservoir Hydrocarbon IFT, dynes/cm:	25
Reservoir Contact Angle, degrees:	30
Ratio of Reservoir/Lab IFTxCOS(Contact Angle):	0.059
Hydrocarbon Density Gradient, psi/ft:	0.369
Water Density Gradient, psi/ft:	0.433

		AMBIENT	CONDITION		MINIMUM	MEDIAN	
				MERCURY	WETTING PHASE	PORE	
			AIR	THRESHOLD	SATURATION	THROAT	
:	DEPTH	POROSITY	PERMEABILITY	PRESSURE	AT 2020 psia	RADIUS	BIMODAL
SAMPLE	feet	fraction	millidarcies	psia	fraction Vp	microns	yes/no
Seabee #1 5392'	5392.0	0.145	0.27	46.1	0.281	0.278	multi-modal
Seabee #1 5396'	5396.0	0.087	0.48	2010	1.000	0.014	uni-modal

52132-08-6055

COMPANY:

Talisman Energy Inc.

FORMATION:

Albian - Torok

WELL:

Topogoruk #1

FIELD:

NA

LOCATION:

NA

COUNTRY:

Alaska

CONVERSIONS USED FOR CALCULATION OF PORE SIZE, RESERVOIR CAPILLARY PRESSURE AND HEIGHT ABOVE WATER

Mercury IFT, dynes/cm:	480
Mercury Contact Angle, degrees:	140
Reservoir Hydrocarbon IFT,dynes/cm:	25
Reservoir Contact Angle, degrees:	30
Ratio of Reservoir/Lab IFTxCOS(Contact Angle):	0.059
Hydrocarbon Density Gradient, psi/ft:	0.366
Water Density Gradient, psi/ft:	0.431

		AMBIEN	CONDITION		MINIMUM	MEDIAN	
				MERCURY	WETTING PHASE	PORE	
			AIR	THRESHOLD	SATURATION	THROAT	
	DEPTH	POROSITY	PERMEABILITY	PRESSURE	AT 2020 psia	RADIUS	BIMODAL
SAMPLE	feet	fraction	millidarcies	psia	fraction Vp	microns	yes/no
Topogoruk #1 5974'	5974.0	0.115	13.2	330	0.305	0.133	uni-modal





CHRONOLOGICAL SEQUENCE OF EVENTS

Sample and Fluids Preparation

- 1. Twenty (20) rock chunks from eight (8) Alaska were received from Talisman Energy Inc. at Core Laboratories Canada Ltd. The samples represented the Drew Point #1, East Simpson #1, East Simpson #2, Ikpikpuk #1, J.W. Dalton #1, Seabee #1, Topogoruk #1, and W.Dease #1 wells from the Albian Torok and Albian Nanushuk formations.
- 2. The samples were cleaned with toluene and methanol to ensure removal of all hydrocarbons and salts and vacuum oven dried at 100 °C for twenty-four hours.
- 3. Petrophysical properties of permeability, porosity and grain density were measured at ambient conditions and a lithological description provided.

Mercury Injection Capillary Pressure

- 4. The selected samples were loaded into an AutoPore 9220 (automated mercury injection apparatus). Mercury was injected into the samples at incrementally increasing pressures. The volume of mercury injected at each pressure was monitored and recorded.
- 5. The data are presented in tabular and graphical format.

Calculations - Mercury Injection

1. Pore throat radii were calculated using the formula:

$$R_i = \frac{2\sigma\cos\theta}{P_c}$$

where: R_i = pore throat radius, microns

 σ = interfacial tension, dynes/cm

 θ = contact angle

 P_c = mercury injection pressure, kPa.

2. J-Function values are calculated from capillary pressure (or mercury injection) data and basic sample properties using the following equation:





$$J-Function = \frac{0.0314 \times P_c \times (k/\phi)^{1/2}}{\sigma \cos \theta}$$

where: P_c = injection pressure, kPa.

= interfacial tension, dynes/cm

= contact angle

= permeability to air (or Klinkenberg), millidarcys

= porosity, fraction.

0.0314 =factor used to cancel units and make "J" dimensionless

3. Conversions of pressure from one fluid system to the others are calculated using the example formula:

$$P_{c(g-w)} = P_{c(meas)} \frac{(\sigma \cos \theta)_{(o-w)}}{(\sigma \cos \theta)_{(meas)}}$$

where:

Capillary pressure in an oil-water system $P_{c(o-w)} =$

Capillary pressure of the measured fluid system

interfacial tension

contact angle

4. Height above free water is calculated from laboratory capillary pressure data using the following equation:

$$P_{cR} = P_{cL} \frac{(\sigma \cos \theta)_R}{(\sigma \cos \theta)_L}$$

$$Height = \frac{P_{cR}}{(\rho_w - \rho_h)}$$

Where:

Laboratory measured capillary pressure

 $P_{cL} = (\sigma \cos \theta)_R =$ Interfacial tension * cosine of contact angle (reservoir)

 $(\sigma\cos\theta)_L =$ Interfacial tension * cosine of contact angle (laboratory)





 $\rho_w = reservoir\ density\ gradient,\ water$

 $\rho_h =$ reservoir density gradient, hydrocarbon

SUMMARY OF CALCULATION PARAMETERS USED

(Conversion of A-Hg data to other fluid systems) (Height above free water)

(θ)		(T)	
Contact	cosine	Interfacial	
Angle	Contact θ	Tension	T cosine θ
0.0	1.00	70.0	70.0
30.0	0.866	35.0	30.3
0.0	1.00	24.0	24.0
140	0.766	480	367.7
30.0	0.866	25.0	21.7
0.0	1.00	50.0	50.0
	Ontact Angle 0.0 30.0 0.0 140	Contact Angle cosine Contact θ 0.0 1.00 30.0 0.866 0.0 1.00 140 0.766 30.0 0.866	Contact Angle cosine Contact θ Interfacial Tension 0.0 1.00 70.0 30.0 0.866 35.0 0.0 1.00 24.0 140 0.766 480 30.0 0.866 25.0





ADVANCED ROCK PROPERTIES PROCEDURES

Net Overburden Pressure

Tests performed under overburden conditions are loaded under hydrostatic conditions in the laboratory. Because laboratory loading is hydrostatic, more strain results than under typical reservoir loading conditions. In order to obtain a hydrostatic net confining pressure that is equivalent to the reservoir loading conditions, the following formula is used:

NOB Hydrostatic =
$$\left[\frac{1}{3} + \frac{2}{3}\left(\frac{\mu}{1-\mu}\right)\right] \times \left[\text{(Depth \times Pressure Gradient)} - \text{Reservoir Pressure}\right]$$

where:

 μ = Poisson's Ratio

(Assumed to be 0.26 for Sandstones)

(Assumed to be 0.35 for Carbonates)

Depth = Reservoir True Vertical Depth, feet

Pressure Gradient = 1.0 psi/feet

Reservoir Pressure = psi

Mercury Injection Capillary Pressure

Prior to testing, the core sample is cleaned, dried and routine petrophysical properties of porosity, grain density and permeability to air are measured.

The sample is loaded into an Autopore 9220 (Automated Mercury Injection Apparatus), sealed in a mercury-filled cell and evacuated. Mercury is injected at increasing pressures from 2.9 to 59,000 psia for the drainage cycle, wetting phase saturation decreasing. The volume of mercury saturating the sample at each pressure is accurately determined by a calibrated "penetrometer". As mercury is injected into the sample, the volume of mercury remaining in the penetrometer decreases, causing a precise change in capacitance within the penetrometer. Equilibrium at each pressure is verified by a minimum injection rate equilibrium (0.001 μ L/gm/sec), monitored via the system software.

The data are presented in both a tabular and graphical format. Graphical presentation of data includes; air-mercury capillary pressure versus wetting phase saturation, pore volume fraction versus pore radius and height above free water versus wetting phase saturation.

52132-08-6055

COMPANY:

Talisman Energy Inc.

FORMATION:

Albian - Torok

WELL:

Drew Point #1

FIELD:

NA

LOCATION:

NA

COUNTRY:

Alaska

		AMBIENT	CONDITION		
## ## ## ## ## ## ## ## ## ## ## ## ##		week in the second seco	AIR	GRAIN	
	DEPTH,	POROSITY	, PERMEABILITY,	DENSITY,	
SAMPLE	feet	fraction	millidarcies	kg/m³	LITHOLOGICAL DESCRIPTION
Drew Point #1 5904'	5904.0	0.084	0.05	2670	Sst,gry,wl-ind,vfgr,wlsrt,dol,fri

52132-08-6055

COMPANY:

Talisman Energy Inc.

FORMATION:

Albian - Torok

WELL:

East Simpson #1

FIELD:

NA

LOCATION:

NA

COUNTRY:

Alaska

		AMBIENT	CONDITION		
			AIR	GRAIN	
	DEPTH,	POROSITY,	PERMEABILITY,	DENSITY,	
SAMPLE	feet	fraction	millidarcies	kg/m³	LITHOLOGICAL DESCRIPTION
East Simpson #1 5130'	5130.0	0.106	0.13	2650	Sst,gry,wl-ind,vfgr,wlsrt,dol

52132-08-6055

COMPANY:

Talisman Energy Inc.

FORMATION:

Albian - Nanushuk

WELL:

East Simpson #2

FIELD:

NA

LOCATION:

NΑ

COUNTRY:

Alaska

			AIR	GRAIN	
	DEPTH,	POROSITY,	PERMEABILITY,	DENSITY,	
SAMPLE	feet	fraction	millidarcies	kg/m³	LITHOLOGICAL DESCRIPTION
East Simpson #2 2388'	2388.0	0.290	103	2640	Sst,gry,wl-ind,vfgr,wlsrt
East Simpson #2 2392'	2392.0	0.281	776	2650	Sst,gry,wl-ind,fgr,modsrt,fri
East Simpson #2 2395.5'	2395.5	0.265	660	2670	Sst,gry,wl-ind,fgr,wlsrt,slty
East Simpson #2 2399.5'	2399.5	0.213	3.29	2670	Sst,gry,wl-ind,vfgr,wlsrt,slty
East Simpson #2 2405'	2405.0	0.263	67.6	2670	Sst,gry,wl-ind,vfgr,wlsrt,slty

52132-08-6055

COMPANY:

Talisman Energy Inc.

FORMATION:

Albian - Torok

WELL:

East Simpson #2

FIELD:

NA

LOCATION:

NA

COUNTRY:

Alaska

			AIR	GRAIN	
	DEPTH,	POROSITY,	PERMEABILITY,	DENSITY,	
SAMPLE	feet	fraction	millidarcies	kg/m³	LITHOLOGICAL DESCRIPTION
East Simpson #2 6064'	6064.0	0.145	0.77	2670	Sst,gry,wl-ind,vfgr,wlsrt
East Simpson #2 6066.5'	6066.5	0.137	2.78	2670	Sst,gry,wl-ind,vfgr,wlsrt,fe-st,dol
East Simpson #2 6070'	6070.0	0.137	0.90	2650	Sst,gry,wl-ind,vfgr,wlsrt,fe-st,dol
East Simpson #2 6073'	6073.0	0.136	44.8	2670	Sst,gry,wl-ind,vfgr,wlsrt,fri
East Simpson #2 6075.5'	6075.5	0.154	1.20	2650	Sst,gry,wl-ind,vfgr,wlsrt,slty
East Simpson #2 6076'	6076.0	0.159	0.84	2660	Sst,gry,wl-ind,vfgr,wlsrt,slty

52132-08-6055

COMPANY:

Talisman Energy Inc.

FORMATION:

Albian - Torok

WELL:

lkpikpuk #1

FIELD:

NA

LOCATION:

NA

COUNTRY:

Alaska

		AMBIENT	CONDITION		
			AIR	GRAIN	
	DEPTH,	POROSITY,	PERMEABILITY,	DENSITY,	
SAMPLE	feet	fraction	millidarcies	kg/m³	LITHOLOGICAL DESCRIPTION
lkpikpuk #1 7141.5'	7141.5	0.127	324	2650	Sst,gry,wl-ind,vfgr,wlsrt,dol

52132-08-6055

COMPANY:

Talisman Energy Inc.

FORMATION:

Albian - Torok

WELL:

J.W. Dalton #1

FIELD:

NA

LOCATION:

NA

COUNTRY:

Alaska

AMBIENT CONDITION							
			AIR	GRAIN			
	DEPTH,	POROSITY,	PERMEABILITY,	DENSITY,			
SAMPLE	feet	fraction	millidarcies	kg/m³	LITHOLOGICAL DESCRIPTION		
J.W. Dalton #1 4693.5'	4693.5	0.196	12.8	2650	Sst,gry,wl-ind,vfgr,modsrt,slty,frac		
J.W. Dalton #1 4697.5'	4697.5	0.195	135	2640	Sst,gry,wl-ind,vfgr,wlsrt,sh,lam		

52132-08-6055

COMPANY:

Talisman Energy Inc.

FORMATION:

Albian - Torok

WELL:

Seabee #1

FIELD:

NA

LOCATION:

NA

COUNTRY:

Alaska

		AMBIENT	CONDITION		
			AIR	GRAIN	
	DEPTH,	POROSITY,	PERMEABILITY,	DENSITY,	
SAMPLE	feet	fraction	millidarcies	kg/m³	LITHOLOGICAL DESCRIPTION
Seabee #1 5392'	5392.0	0.145	0.27	2670	Sst,gry,wl-ind,vfgr,wlsrt,sh
Seabee #1 5396'	5396.0	0.087	0.48	3000	Sst,gry,wl-ind,vfgr,wlsrt,fe-st,pyr,dns

52132-08-6055

COMPANY:

Talisman Energy Inc.

FORMATION:

Albian - Torok

WELL:

Topogoruk #1

FIELD:

NA

LOCATION:

NA

COUNTRY:

Alaska

		AMBIENT	CONDITION		
			AIR	GRAIN	
	DEPTH,	POROSITY,	PERMEABILITY,	DENSITY,	
SAMPLE	feet	fraction	millidarcies	kg/m³	LITHOLOGICAL DESCRIPTION
Topogoruk #1 5974'	5974.0	0.115	13.2	2660	Sst,gry,wl-ind,vfgr,wlsrt,slty,frac

52132-08-6055

COMPANY:

Talisman Energy Inc.

FORMATION:

Albian - Torok

WELL:

W. Dease #1

FIELD:

NA

LOCATION:

NA

COUNTRY:

Alaska

		AMBIENT	CONDITION		
			AIR	GRAIN	
	DEPTH,	POROSITY,	PERMEABILITY	, DENSITY,	
SAMPLE	feet	fraction	millidarcies	kg/m³	LITHOLOGICAL DESCRIPTION
W. Dease #1 1915'	1915.0	0.181	7.51	2670	Sst,gry,wl-ind,vfgr,wlsrt,slty

52132-08-6055

COMPANY:

Talisman Energy Inc.

FORMATION:

Albian - Torok

WELL:

Drew Point #1

FIELD:

NA Alaska

LOCATION:

NA COUNTRY:

CONVERSIONS USED FOR CALCULATION OF PORE SIZE, RESERVOIR
CAPILLARY PRESSURE AND HEIGHT ABOVE WATER

Mercury IFT, dynes/cm:	480
Mercury Contact Angle, degrees:	140
Reservoir Hydrocarbon IFT,dynes/cm:	25
Reservoir Contact Angle, degrees:	30
Ratio of Reservoir/Lab IFTxCOS(Contact Angle):	0.059
Hydrocarbon Density Gradient, psi/ft:	0.366
Water Density Gradient, psi/ft:	0.431

		AMBIENT	CONDITION		MINIMUM	MEDIAN	
				MERCURY	WETTING PHASE	PORE	
			AIR	THRESHOLD	SATURATION	THROAT	
	DEPTH	POROSITY	PERMEABILITY	PRESSURE	AT 2020 psia	RADIUS	BIMODAL
SAMPLE	feet	fraction	millidarcies	psia	fraction Vp	microns	yes/no
Drew Point #1 5904'	5904.0	0.084	0.05	570	0.483	0.057	uni-modal

52132-08-6055

COMPANY:

Talisman Energy Inc.

FORMATION:

Albian - Torok

WELL:

East Simpson #1

FIELD:

NA Alaska

LOCATION:

NA COUNTRY:

CONVERSIONS USED FOR CALCULATION OF PORE SIZE, RESERVOIR CAPILLARY PRESSURE AND HEIGHT ABOVE WATER

Mercury IFT, dynes/cm:	480
Mercury Contact Angle, degrees:	140
Reservoir Hydrocarbon IFT, dynes/cm:	25
Reservoir Contact Angle, degrees:	30
Ratio of Reservoir/Lab IFTxCOS(Contact Angle):	0.059
Hydrocarbon Density Gradient, psi/ft:	0.368
Water Density Gradient, psi/ft:	0.432

		AMBIENT	CONDITION		MINIMUM	MEDIAN	
				MERCURY	WETTING PHASE	PORE	
			AIR	THRESHOLD	SATURATION	THROAT	
	DEPTH	POROSITY	PERMEABILITY	PRESSURE	AT 2020 psia	RADIUS	BIMODAL
SAMPLE	feet	fraction	millidarcies	psia	fraction Vp	microns	yes/no
Fast Simpson #1 5130'	5130.0	0.106	0.13	370	0.388	0.086	uni-modal

52132-08-6055

COMPANY:

Talisman Energy Inc.

Fast Simpson #2

FORMATION:

Albian - Nanushuk

WELL: LOCATION:

East Simpson #2 NA FIELD: COUNTRY:

Alaska

NA

CONVERSIONS USED FOR CALCULATION OF PORE SIZE, RESERVOIR CAPILLARY PRESSURE AND HEIGHT ABOVE WATER

Mercury IFT, dynes/cm:	480
Mercury Contact Angle, degrees:	140
Reservoir Hydrocarbon IFT,dynes/cm:	25
Reservoir Contact Angle, degrees:	30
Ratio of Reservoir/Lab IFTxCOS(Contact Angle):	0.059
Hydrocarbon Density Gradient, psi/ft:	0.376
Water Density Gradient, psi/ft:	0.437

		AMBIENT	CONDITION		MINIMUM	MEDIAN	
				MERCURY	WETTING PHASE	PORE	
			AIR	THRESHOLD	SATURATION	THROAT	
	DEPTH	POROSITY	PERMEABILITY	PRESSURE	AT 2020 psia	RADIUS	BIMODAL
SAMPLE	feet	fraction	millidarcies	psia	fraction Vp	microns	yes/no
East Simpson #2 2388'	2388.0	0.290	103	11.5	0.084	6.260	uni-modal
East Simpson #2 2392'	2392.0	0.281	776	14.4	0.120	4.980	uni-modal
East Simpson #2 2395.5'	2395.5	0.265	660	20.3	0.236	1.800	uni-modal
East Simpson #2 2399.5'	2399.5	0.213	3.29	53.2	0.185	0.477	uni-modal
East Simpson #2 2405'	2405.0	0.263	67.6	20.3	0.274	1.160	uni-modal

52132-08-6055

COMPANY:

Talisman Energy Inc.

FORMATION:

Albian - Torok

WELL:

East Simpson #2 NA FIELD: COUNTRY: NA Alaska

LOCATION:

CONVERSIONS USED FOR CALCULATION OF PORE SIZE, RESERVOIR CAPILLARY PRESSURE AND HEIGHT ABOVE WATER

Mercury IFT, dynes/cm:	480
Mercury Contact Angle, degrees:	140
Reservoir Hydrocarbon IFT,dynes/cm:	25
Reservoir Contact Angle, degrees:	30
Ratio of Reservoir/Lab IFTxCOS(Contact Angle):	0.059
Hydrocarbon Density Gradient, psi/ft:	0.365
Water Density Gradient, psi/ft:	0.430

		AMBIENT	CONDITION		MINIMUM	MEDIAN	
				MERCURY	WETTING PHASE	PORE	
			AIR	THRESHOLD	SATURATION	THROAT	
	DEPTH	POROSITY	PERMEABILITY	PRESSURE	AT 2020 psia	RADIUS	BIMODAL
SAMPLE	feet	fraction	millidarcies	psia	fraction Vp	microns	yes/no
East Simpson #2 6064'	6064.0	0.145	0.77	110	0.264	0.284	uni-modal
East Simpson #2 6066.5'	6066.5	0.137	2.78	120	0.314	0.202	uni-modal
East Simpson #2 6070'	6070.0	0.137	0.90	92.5	0.235	0.355	uni-modal
East Simpson #2 6073'	6073.0	0.136	44.8	140	0.276	0.223	uni-modal
East Simpson #2 6075.5'	6075.5	0.154	1.20	79.4	0.199	0.433	uni-modal
East Simpson #2 6076	6076.0	0.159	0.84	79.6	0.214	0.393	uni-modal

52132-08-6055

COMPANY:

Talisman Energy Inc.

FORMATION:

Albian - Torok

WELL:

lkpikpuk #1

FIELD:

NA

LOCATION:

NA

COUNTRY:

Alaska

CONVERSIONS USED FOR CALCULATION OF PORE SIZE, RESERVOIR CAPILLARY PRESSURE AND HEIGHT ABOVE WATER

Mercury IFT, dynes/cm:	480
Mercury Contact Angle, degrees:	140
Reservoir Hydrocarbon IFT, dynes/cm:	25
Reservoir Contact Angle, degrees:	30
Ratio of Reservoir/Lab IFTxCOS(Contact Angle):	0.059
Hydrocarbon Density Gradient, psi/ft:	0.362
Water Density Gradient, psi/ft:	0.428

		AMBIENT	CONDITION		MINIMUM	MEDIAN	
				MERCURY	WETTING PHASE	PORE	
			AIR	THRESHOLD	SATURATION	THROAT	
	DEPTH	POROSITY	PERMEABILITY	PRESSURE	AT 2020 psia	RADIUS	BIMODAL
SAMPLE	feet	fraction	millidarcies	psia	fraction Vp	microns	yes/no
Ikpikpuk #1 7141.5'	7141.5	0.127	324	330	0.338	0.141	uni-modal

FILE:

52132-08-6055

COMPANY:

Talisman Energy Inc.

FORMATION:

Albian - Torok

WELL:

J.W. Dalton#1

FIELD:

NA Alaska

LOCATION:

NA

COUNTRY:

CONVERSIONS USED FOR CALCULATION OF PORE SIZE, RESERVOIR CAPILLARY PRESSURE AND HEIGHT ABOVE WATER

Mercury IFT, dynes/cm:	480
Mercury Contact Angle, degrees:	140
Reservoir Hydrocarbon IFT,dynes/cm:	25
Reservoir Contact Angle, degrees:	30
Ratio of Reservoir/Lab IFTxCOS(Contact Angle):	0.059
Hydrocarbon Density Gradient, psi/ft:	0.369
Water Density Gradient, psi/ft:	0.433

ALASKA SUMMARY OF MERCURY INJECTION CAPILLARY PRESSURE RESULTS

		AMBIENT	CONDITION		MINIMUM	MEDIAN	
				MERCURY	WETTING PHASE	PORE	
			AIR	THRESHOLD	SATURATION	THROAT	
	DEPTH	POROSITY	PERMEABILITY	PRESSURE	AT 2020 psia	RADIUS	BIMODAL
SAMPLE	feet	fraction	millidarcies	psia	fraction Vp	microns	yes/no
J.W. Dalton #1 4693.5	4693.5	0.196	12.8	46.3	0.343	0.223	multi-modal
J.W. Dalton #1 4697.5'	4697.5	0.195	135	17.3	0.283	0.391	multi-modal

FILE:

52132-08-6055

COMPANY:

Talisman Energy Inc.

FORMATION:

Albian - Torok

WELL:

Seabee #1

FIELD:

NA Alaska

LOCATION:

NA

COUNTRY:

CONVERSIONS USED FOR CALCULATION OF PORE SIZE, RESERVOIR CAPILLARY PRESSURE AND HEIGHT ABOVE WATER

Mercury IFT, dynes/cm:	480
Mercury Contact Angle, degrees:	140
Reservoir Hydrocarbon IFT,dynes/cm:	25
Reservoir Contact Angle, degrees:	30
Ratio of Reservoir/Lab IFTxCOS(Contact Angle):	0.059
Hydrocarbon Density Gradient, psi/ft:	0.369
Water Density Gradient, psi/ft:	0.433

ALASKA SUMMARY OF MERCURY INJECTION CAPILLARY PRESSURE RESULTS

	AMBIENT CONDITION				MINIMUM	MEDIAN	
				MERCURY	WETTING PHASE	PORE	
			AIR	THRESHOLD	SATURATION	THROAT	
	DEPTH	POROSITY	PERMEABILITY	PRESSURE	AT 2020 psia	RADIUS	BIMODAL
SAMPLE	feet	fraction	millidarcies	psia	fraction Vp	microns	yes/no
Seabee #1 5392'	5392.0	0.145	0.27	46.1	0.281	0.278	multi-modal
Seabee #1 5396'	5396.0	0.087	0.48	2010	1.000	0.014	uni-modal

FILE:

52132-08-6055

COMPANY:

Talisman Energy Inc.

FORMATION:

Albian - Torok

WELL:

Topogoruk #1

FIELD:

NA

LOCATION:

NA

COUNTRY:

Alaska

CONVERSIONS USED FOR CALCULATION OF PORE SIZE, RESERVOIR CAPILLARY PRESSURE AND HEIGHT ABOVE WATER

Mercury IFT, dynes/cm:	480
Mercury Contact Angle, degrees:	140
Reservoir Hydrocarbon IFT,dynes/cm:	25
Reservoir Contact Angle, degrees:	30
Ratio of Reservoir/Lab IFTxCOS(Contact Angle):	0.059
Hydrocarbon Density Gradient, psi/ft:	0.366
Water Density Gradient, psi/ft:	0.431

ALASKA SUMMARY OF MERCURY INJECTION CAPILLARY PRESSURE RESULTS

		AMBIENT	CONDITION		MINIMUM	MEDIAN	
				MERCURY	WETTING PHASE	PORE	
			AIR	THRESHOLD	SATURATION	THROAT	
	DEPTH	POROSITY	PERMEABILITY	PRESSURE	AT 2020 psia	RADIUS	BIMODAL
SAMPLE	feet	fraction	millidarcies	psia	fraction Vp	microns	yes/no
Topogoruk #1 5974'	5974.0	0.115	13.2	330	0.305	0.133	uni-modal

Company:

Talisman Energy Inc.

Sample Number:

Drew Point #1 (5904')

Well: Field: Drew Point #1

Depth, feet:

5904.0

Formation:

N/A

Air Permeability, mD:

0.05

Country:

Albian - Torok

Porosity, fraction: File Number:

0.084

Alaska

52132-08-6055

Injection	Mercury	1.0-Mercury	Pore			version to O			Est'd Height, feet	
Pressure,	Saturation,	Saturation,	Radius,	J		y Fluid Syste	•	Above Free Water		
psia	fraction	fraction	microns	Function	G-W	G-O	O-W	G-W	O-W	
0.80	0.000	1,000	136	0.000363	0.152	0.059	0.066	NIZA	0.70	
0.80	0.000	1.000	120.0	0.000363	0.152	0.052 0.059	0,066 0.074	N/A N/A	0.72 0.81	
1.04	0.000	1.000	104.0	0.000409						
1.04	0.000	1.000	89.8	0.000475	0.199 0.229	0.068 0.079	0.086	N/A	0.95	
1.39	0.000	1.000	77.6	0.000546			0.099	N/A	1.09	
1.6	0.000	1.000	77.8 67.8		0.265	0.091	0.115	N/A	1.26	
1.8	0.000			0.000726	0.304	0.104	0.132	N/A	1.45	
2.1		1.000	59.2	0.000832	0.348	0.119	0.151	N/A	1.66	
	0.000	1.000	52.1	0.000944	0.395	0.135	0.171	N/A	1.88	
2.4	0.000	1.000	44.90	0.0011	0.458	0.157	0.198	N/A	2.2	
2.8	0,000	1.000	39.20	0.00125	0,525	0.180	0.23	N/A	2.5	
3.2	0.000	1,000	33,90	0.00145	0.607	0.208	0.26	N/A	2.9	
3.6	0.000	1.000	29,90	0.00164	0.687	0,236	0.30	N/A	3.3	
4.2	0.000	1,000	25.90	0.0019	0.795	0.273	0.34	N/A	3.8	
4.8	0.000	1.000	22.70	0.00217	0.908	0.311	0.39	N/A	4.3	
5.6	0.000	1.000	19.30	0.00255	1.07	0.366	0.46	N/A	5.1	
6.3	0.000	1.000	17.10	0.00288	1.21	0.414	0.52	N/A	5.7	
7.4	0.000	1,000	14.70	0.00335	1,40	0.48	0.61	N/A	6.7	
8.6	0.000	1.000	12.50	0.00393	1.65	0.564	0.71	N/A	7.8	
10.1	0.000	1.000	10.70	0.00459	1.9	0.659	0.83	N/A	9.1	
11.5	0.000	1.000	9.38	0.00525	2.2	0.753	0.95	N/A	10.4	
13.0	0.000	1.000	8.34	0.0059	2.5	0.846	1.07	N/A	11.7	
14.4	0.000	1.000	7.500	0.00656	2.7	0,941	1.19	N/A	13.1	
17.3	0.000	1.000	6.250	0.00788	3,3	1.13	1.4	N/A	15.7	
20.3	0.000	1.000	5,330	0.00923	3.9	1,3	1.7	N/A	18.3	
23.2	0,000	1.000	4.660	0.0105	4.4	1.5	1.9	N/A	21.0	
26.0	0.000	1.000	4.150	0.0118	5.0	1.7	2.2	N/A	23,6	
30.4	0.000	1.000	3.560	0.0138	5.8	2.0	2.5	N/A	27.4	
34.7	0.000	1,000	3.110	0.0158	6,62	2.3	2.9	N/A	31.4	
39.0	0.000	1.000	2.770	0.0178	7.43	2.6	3.2	N/A	35.3	
46.4	0.000	1.000	2.330	0.0211	8.83	3.0	3.8	N/A	41.9	
52.1	0.000	1.000	2.0800	0.0237	9.92	3.4	4.29	N/A	47,1	
60.8	0.000	1.000	1.7800	0.0277	11.6	3.97	5.01	N/A	55.0	
69.5	0.000	1.000	1.5600	0.0316	13.2	4.54	5.73	N/A	62.9	
79.7	0.000	1.000	1.3600	0.0363	15.2	5.2	6.57	N/A	72.1	
92.5	0.000	1.000	1.1700	0.0421	17.6	6.04	7.63	N/A	83.7	
110	0.000	1.000	1.0200	0.048	20.1	6.88	8.69	N/A	95.4	
120	0.000	1.000	0.8900	0.0553	23.1	7.93	10	N/A	110.0	
140	0.000	1.000	0.7720	0.0637	26,7	9.14	11.5	N/A	126.0	
160	0,000	1.000	0.6690	0.0736	30.8	10.6	13.3	N/A	146.0	
190	0.000	1.000	0.5800	0.0849	35.5	12.2	15.4	N/A	169.0	
210	0.000	1.000	0.5060	0.0972	40.7	13.9	17.6	N/A	193.0	
250	0.000	1.000	0.4400	0.0972	46.7	16	20.2	N/A	222	
2.00	0.000	1.000	0.4400	0,112	40.7	10	20,2	JW/A		

Company:

Talisman Energy Inc.

Sample Number:

Drew Point #1 (5904')

Well:

Drew Point #1

Depth, feet:

5904.0

Field:

N/A

Air Permeability, mD:

0.05

Formation:

Albian - Torok

Porosity, fraction:

0.084

Country:

Alaska

File Number:

52132-08-6055

Injection	Mercury	1.0-Mercury	Pore		Co	nversion to C	Other	Est'd Height, feet	
Pressure,	Saturation,	Saturation,	Radius,	J		ry Fluid Syst		Above Free Water	
psia	fraction	fraction	microns	Function	G-W	G-0	O-W	G-W	o-w
						···			1
280	0.000	1.000	0.3820	0.129	53.9	18,5	23.3	N/A	256
320	0.000	1.000	0.3330	0.148	61.9	21.2	26.8	N/A	294
370	0.000	1.000	0.2880	0.171	71.3	24.5	30.9	N/A	339
430	0.000	1,000	0.2510	0.196	82.1	28.2	35.6	N/A	391
500	0.000	1.000	0.2180	0.226	94.5	32.4	40.9	N/A	449
570	0.000	1.000	0.1900	0.26	109	37.2	47	N/A	516
660	0.018	0.982	0.1650	0.299	125	42.8	54.1	N/A	594
760	0,064	0.936	0.1430	0.344	144	49.3	62.3	N/A	684
870	0.178	0.822	0.1240	0.397	166	56.9	71.9	N/A	789
1000	0.280	0.720	0,1080	0.456	191	65.4	82.5	N/A	905
1150	0.350	0.650	0.0940	0.524	219	75.1	94.8	N/A	1040
1320	0.403	0.597	0.0817	0.602	252	86.4	109	N/A	1200
1520	0.447	0.553	0.0709	0.694	290	99.5	126	N/A	1380
1750	0.482	0.518	0.0617	0.798	334	114	144	N/A	1580
2020	0.517	0.483	0.0536	0.918	384	132	166	N/A	1820
2320	0.549	0.451	0.0466	1.06	442	152	191	N/A	2100
2670	0.575	0.425	0.0405	1.21	508	174	220	N/A	2410
3070	0,607	0,393	0.0352	1.4	585	201	253	N/A	2780
3530	0.631	0.369	0.0306	1.61	672	231	291	N/A	3190
4070	0.657	0,343	0.0266	1.85	774	265	335	N/A	3680
4680	0.680	0.320	0.0231	2.13	890	305	386	N/A	4240
5380	0.703	0.297	0.0201	2.45	1020	351	444	N/A	4870
6200	0.727	0.273	0.0174	2.82	1180	405	511	N/A	5610
7130	0.744	0.256	0.0152	3.25	1360	466	588	N/A	6450
8210	0.765	0.235	0.0132	3,74	1560	536	677	N/A	7430
9440	0.779	0.221	0.0115	4.3	1800	616	778	N/A	8540
10860	0.797	0.203	0.0100	4.94	2070	709	895	N/A	9820
12490	0.809	0.191	0.0087	5.69	2380	815	1030	N/A	11300
14420	0.820	0.180	0.0075	6.56	2750	941	1190	N/A	13100
16570	0.835	0.165	0.0065	7.54	3150	1080	1370	N/A	15000
19040	0.844	0,156	0.0057	8.67	3630	1240	1570	N/A	17200
21900	0.855	0.145	0.0049	9.97	4170	1430	1810	N/A	19900
25210	0.864	0.136	0.0043	11.5	4800	1650	2080	N/A	22800
29000	0.873	0.127	0.0037	13.2	5520	1890	2390	N/A	26200
33380	0.882	0.118	0.0032	15.2	6350	2180	2750	N/A	30200
38480	0.890	0.110	0.0028	17,5	7330	2510	3170	N/A	34800
44240	0.893	0.107	0.0024	20.1	8420	2890	3650	N/A	40100

COMPANY:

Talisman Energy Inc.

FILE:

52132-08-6055

WELL:

Drew Point #1

FORMATION:

Albian - Torok

Sample:

Drew Point #1 (5904')

Ambient Condition Air Permeability, mD:

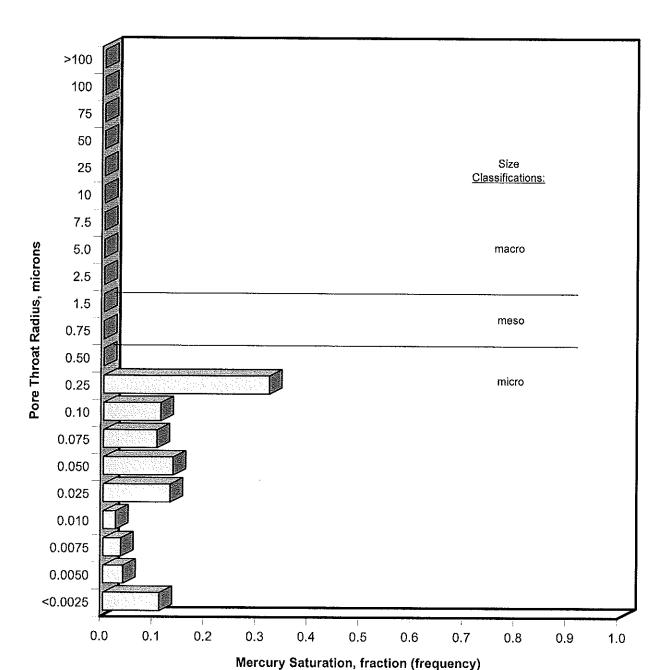
0.05

Depth, feet:

5904.0

Ambient Condition Porosity, fraction:

0.084



Median Pore Throat Radius, µm:

0.057

Hydrocarbon Density Gradient, psi/feet:

0.366

Water Density Gradient, psi/feet:

COMPANY:

Talisman Energy Inc.

FILE:

52132-08-6055

WELL:

Drew Point #1

FORMATION:

Albian - Torok

Sample:

Drew Point #1 (5904')

Ambient Condition Air Permeability, mD:

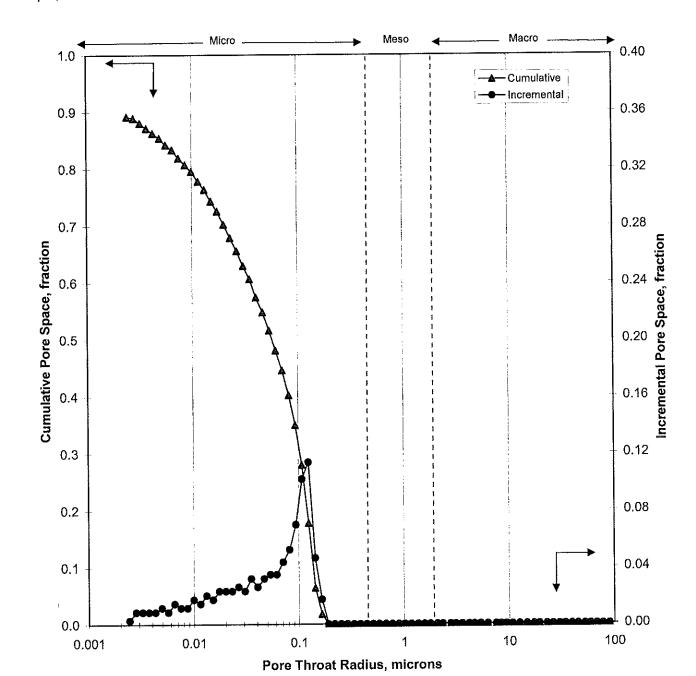
0.05

Depth, feet:

5904.0

Ambient Condition Porosity, fraction:

0.084



Median Pore Throat Radius, µm:

0.057

Hydrocarbon Density Gradient, psi/feet:

0.366

Water Density Gradient, psi/feet:

COMPANY:

Talisman Energy Inc.

FILE:

52132-08-6055

WELL:

Drew Point #1

FORMATION:

Albian - Torok

Sample:

Drew Point #1 (5904')

Ambient Condition Air Permeability, mD:

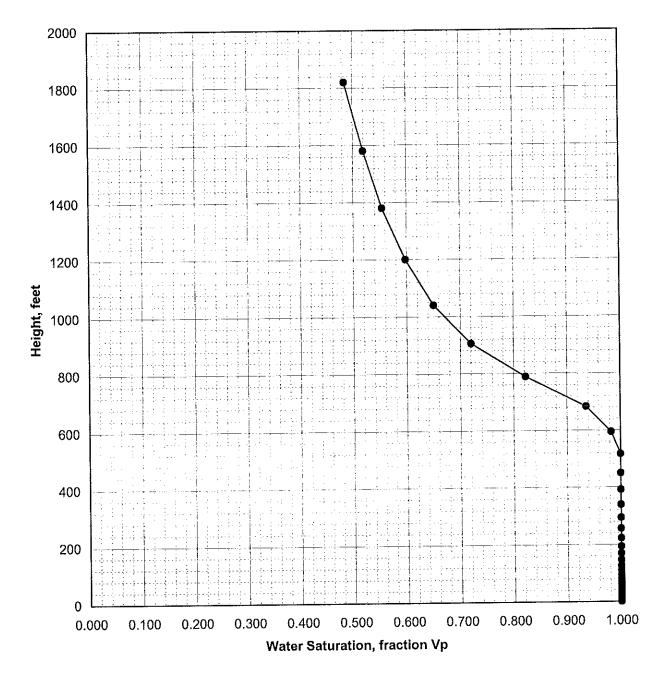
0.05

Depth, feet:

5904.0

Ambient Condition Porosity, fraction:

0.084



Median Pore Throat Radius, µm:

0.057

Hydrocarbon Density Gradient, psi/feet:

0.366

Water Density Gradient, psi/feet:

COMPANY:

Talisman Energy Inc.

FILE: FORMATION: Drew Point #1

52132-08-6055

Albian - Torok

WELL:

Ambient Condition Air Permeability, mD:

0.05

Depth, feet:

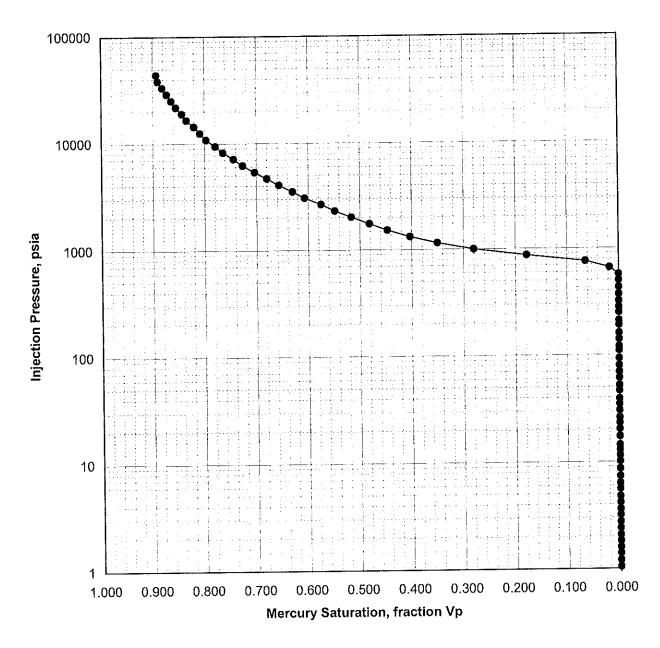
Sample:

Drew Point #1 (5904')

5904.0

Ambient Condition Porosity, fraction:

0.084



Median Pore Throat Radius, µm:

0.057

Hydrocarbon Density Gradient, psi/feet:

0.366

Water Density Gradient, psi/feet:

0.431

Company:

Talisman Energy Inc.

Sample Number:

East Simpson #1 (5130')

. Well: East Simpson #1

Depth, feet:

5130.0

Field: Formation:

N/A

Air Permeability, mD: Porosity, fraction:

0.13 0.106

Country:

Albian - Torok Alaska

File Number:

52132-08-6055

f2	Manager	1.0-Mercury	Pore		Conversion to Other Est'd Height, feet				ight, feet	
Injection	Mercury Saturation,	Saturation,	Radius,	J		y Fluid Syste			Above Free Water	
Pressure,	fraction	fraction	microns	Function	G-W	G-0	O-W	G-W	O-W	
psia	Haction	Haction	IIIICIOIIG	1 dhodon						
0.78	0.000	1.000	138	0.000512	0.149	0.051	0.065	N/A	0.72	
0.78	0.000	1.000	118.0	0.000597	0.174	0.060	0.075	N/A	0.84	
1.04	0.000	1,000	104.0	0.000682	0.199	0.068	0,086	N/A	0.96	
1.20	0.000	1.000	89.8	0.000786	0.229	0.079	0.099	N/A	1.10	
1.39	0.000	1.000	77.6	0.000909	0.265	0.091	0.115	N/A	1,28	
1.6	0.000	1.000	68.4	0.00103	0,301	0.103	0.130	N/A	1.45	
1.8	0,000	1.000	59.6	0.00118	0.345	0.118	0.149	N/A	1.66	
2.1	0.000	1,000	51.4	0.00137	0.40	0.137	0.173	N/A	1.93	
2.4	0.000	1,000	44.90	0.00157	0.458	0.157	0.198	N/A	2.2	
2.8	0.000	1,000	39.20	0.0018	0.525	0.180	0.23	N/A	2.5	
3,2	0.000	1.000	33.90	0.00208	0.607	0.208	0.26	N/A	2.9	
3.6	0.000	1.000	29.90	0,00236	0.687	0.236	0.30	N/A	3.3	
4,2	0.000	1.000	25.80	0.00274	0.798	0.274	0.35	N/A	3.9	
4.8	0.000	1.000	22.70	0.00311	0.906	0.31	0.39	N/A	4.4	
5,6	0.000	1.000	19.20	0.00368	1.07	0,367	0.46	N/A	5.2	
6.4	0.000	1.000	17.00	0.00415	1.21	0.415	0.52	N/A	5,8	
7.4	0.000	1.000	14.70	0.0048	1.40	0.48	0.61	N/A	6.7	
8.6	0.000	1.000	12.50	0.00565	1.65	0.564	0.71	N/A	7.9	
10.1	0.000	1.000	10.70	0.00659	1.9	0,659	0.83	N/A	9.3	
11.5	0.000	1.000	9.36	0.00754	2.2	0.754	0.95	N/A	10,6	
13.0	0.000	1,000	8.33	0.00848	2,5	0.847	1.07	N/A	11.9	
14.4	0.000	1,000	7,490	0.00943	2.8	0.942	1.19	N/A	13.2	
17.4	0.000	1.000	6.220	0.0114	3.3	1.14	1.4	N/A	15.9	
20.3	0.000	1.000	5,330	0.0132	3.9	1.3	1.7	N/A	18.6	
23.2	0.000	1.000	4,660	0.0151	4.4	1.5	1.9	N/A	21.3	
26.3	0.000	1,000	4.120	0.0172	5.0	1.7	2.2	N/A	24.2	
30.6	0.000	1.000	3,530	0.02	5.8	2.0	2.5	N/A	28.0	
35.0	0.000	1.000	3.090	0.0229	6.66	2.3	2.9	N/A	32.1	
39.3	0.000	1.000	2,750	0.0257	7.49	2.6	3.2	N/A	36.1	
46.6	0.000	1.000	2.320	0.0304	8.86	3.0	3,8	N/A	42.7	
52.4	0.000	1.000	2,0600	0.0342	9.97	3.4	4.32	N/A	48.1	
61.0	0.000	1.000	1.7700	0.0398	11.6	3.98	5.02	N/A	55.9	
69.6	0.000	1,000	1.5500	0.0454	13.2	4.54	5.74	N/A	63.9	
79.7	0.000	1.000	1.3600	0.052	15.2	5.2	6,57	N/A	73.1	
92.8	0.000	1.000	1,1700	0.0606	17.7	6.06	7.65	N/A	85.1	
110	0.000	1.000	1.0200	0.0691	20.1	6.9	8.71	N/A	96.9	
120	0,000	1.000	0,8900	0.0793	23,1	7.93	10	N/A	111.0	
140	0.000	1.000	0.7700	0.0917	26.7	9,16	11.6	N/A	129.0	
160	0,000	1,000	0.6680	0.106	30.8	10.6	13.3	N/A	148.0	
190	0.000	1.000	0,5800	0.122	35.5	12.2	15.4	N/A	171.0	
210	0.000	1.000	0,5050	0.14	40.7	14	17.6	N/A	196.0	
250	0.000	1,000	0.4400	0,16	46.8	16	20,3	N/A	226	
		.,,,,,,						Corela	boratories	

Company:

Talisman Energy Inc.

Sample Number:

East Simpson #1 (5130')

Well:

East Simpson #1

Depth, feet:

Field:

N/A

Air Permeability, mD:

5130.0

Formation:

Albian - Torok

Porosity, fraction:

0.13 0.106

Country:

ile Number:

52132-08-6055

	_
Alaska	F
, ,,,,,,,,,,,,,,,,,,,,,,,,,,,,,,,,,,,,,	

Injection	Mercury	1.0-Mercury	Pore		Con	version to C)ther	Est'd Height, feet	
Pressure,	Saturation,	Saturation,	Radius,	J	Laborator	y Fluid Syst	ems, psia	Above Free Water	
psia	fraction	fraction	microns	Function	G-W	G-O	O-W	G-W	O-W
280	0.000	1.000	0.3810	0.185	54	18.5	23.4	N/A	260
320	0.000	1.000	0.3330	0.212	61.9	21.2	26.8	N/A	298
370	0.000	1.000	0.2890	0.245	71.3	24.4	30.9	N/A	344
430	0.022	0.978	0.2500	0.283	82.3	28.2	35.7	N/A	397
500	0.094	0.906	0.2180	0.324	94.4	32.4	40.9	N/A	455
570	0.225	0.775	0,1890	0.373	109	37.3	47.1	N/A	524
660	0.303	0.697	0.1640	0.43	125	43	54.3	N/A	604
760	0.354	0.646	0.1430	0.494	144	49.4	62.4	N/A	694
870	0.403	0,597	0.1240	0.568	166	56.8	71.7	N/A	798
1000	0.441	0.559	0.1080	0.653	190	65.3	82.4	N/A	917
1150	0.479	0.521	0.0939	0,752	219	75.2	94.9	N/A	1060
1330	0.514	0.486	0.0814	0.867	253	86.6	109	N/A	1210
1530	0.548	0.452	0.0708	0.997	291	99.6	126	N/A	1400
1750	0.581	0,419	0.0617	1.14	334	114	144	N/A	1600
2020	0.612	0.388	0.0536	1.32	384	132	166	N/A	1850
2320	0.641	0,359	0.0466	1.51	442	151	191	N/A	2130
2670	0.673	0.327	0.0404	1.75	509	175	220	N/A	2450
3070	0.699	0.301	0.0352	2.01	585	200	253	N/A	2820
3540	0.724	0.276	0.0306	2.31	673	231	291	N/A	3240
4070	0.746	0.254	0.0266	2,66	774	265	335	N/A	3730
4690	0.771	0.229	0.0231	3.06	892	306	386	N/A	4300
5400	0.793	0.207	0.0200	3.52	1030	352	445	N/A	4950
6190	0.813	0.187	0.0175	4.05	1180	404	510	N/A	5680
7130	0.831	0.169	0.0152	4.65	1360	465	587	N/A	6530
8220	0.848	0.152	0.0132	5,37	1560	536	677	N/A	7530
9440	0.862	0.138	0.0115	6.17	1800	616	778	N/A	8660
10870	0.875	0.125	0.0100	7.1	2070	709	896	N/A	9970
12510	0.889	0.111	0.0086	8.17	2380	816	1030	N/A	11500
14390	0.900	0.100	0.0075	9,4	2740	939	1190	N/A	13200
16550	0.909	0,091	0.0065	10.8	3150	1080	1360	N/A	15100
19050	0.917	0.083	0.0057	12.4	3630	1240	1570	N/A	17500
21920	0.926	0.074	0.0049	14.3	4170	1430	1810	N/A	20100
25190	0.935	0,065	0.0043	16.5	4790	1640	2080	N/A	23100
29010	0.940	0.060	0.0037	18.9	5520	1890	2390	N/A	26600
33340	0.946	0.054	0.0032	21.8	6350	2180	2750	N/A	30600
38460	0.951	0.049	0.0028	25.1	7320	2510	3170	N/A	35300

COMPANY:

Talisman Energy Inc.

FILE:

52132-08-6055

WELL:

East Simpson #1

FORMATION:

Albian - Torok

Sample:

East Simpson #1 (5130')

Ambient Condition Air Permeability, mD:

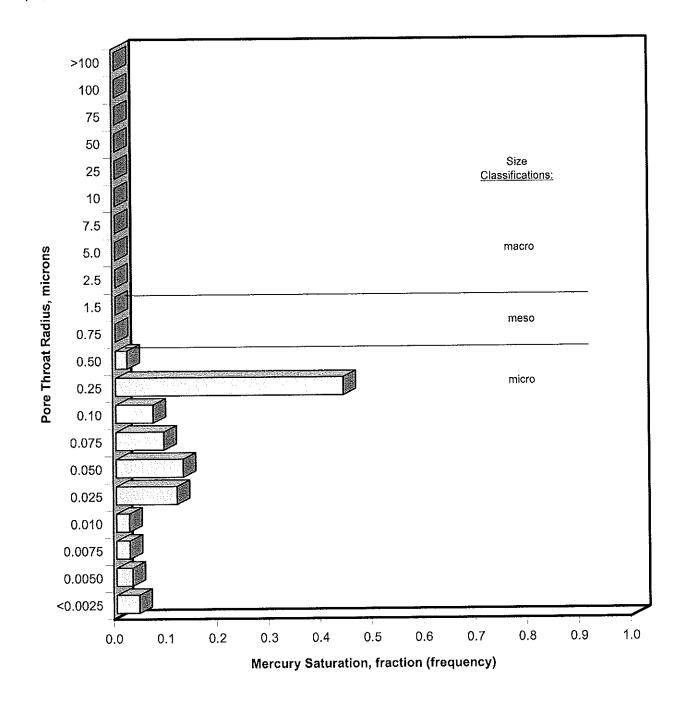
0.13

Depth, feet:

5130.0

Ambient Condition Porosity, fraction:

0.106



Median Pore Throat Radius, µm:

0.086

Hydrocarbon Density Gradient, psi/feet:

0.368

Water Density Gradient, psi/feet:

COMPANY:

Talisman Energy Inc.

FILE:

52132-08-6055

WELL:

East Simpson #1

FORMATION:

Albian - Torok

Sample:

East Simpson #1 (5130')

Ambient Condition Air Permeability, mD:

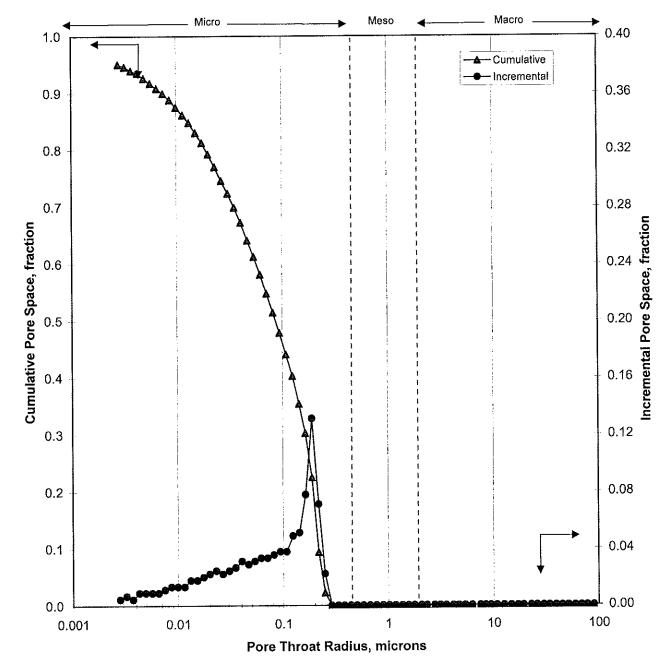
0.13

Depth, feet:

5130.0

Ambient Condition Porosity, fraction:

0.106



Median Pore Throat Radius, µm:

0.086 Hydrocarbon Density Gradient, psi/feet:

0.368

Water Density Gradient, psi/feet:

COMPANY:

Talisman Energy Inc.

FILE:

52132-08-6055

WELL:

East Simpson #1

FORMATION:

Albian - Torok

Sample:

East Simpson #1 (5130')

Ambient Condition Air Permeability, mD:

0.13

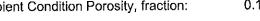
Depth, feet:

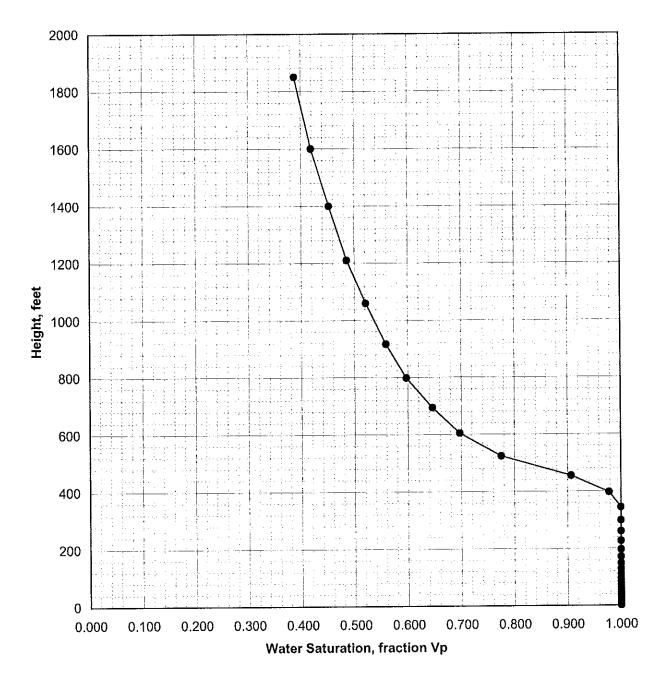
0.106



5130.0

Ambient Condition Porosity, fraction:





Median Pore Throat Radius, µm:

0.086

Hydrocarbon Density Gradient, psi/feet:

0.368

Water Density Gradient, psi/feet:

COMPANY: WELL:

Talisman Energy Inc.

East Simpson #1

FILE: FORMATION: 52132-08-6055

Albian - Torok

Sample:

East Simpson #1 (5130')

Ambient Condition Air Permeability, mD:

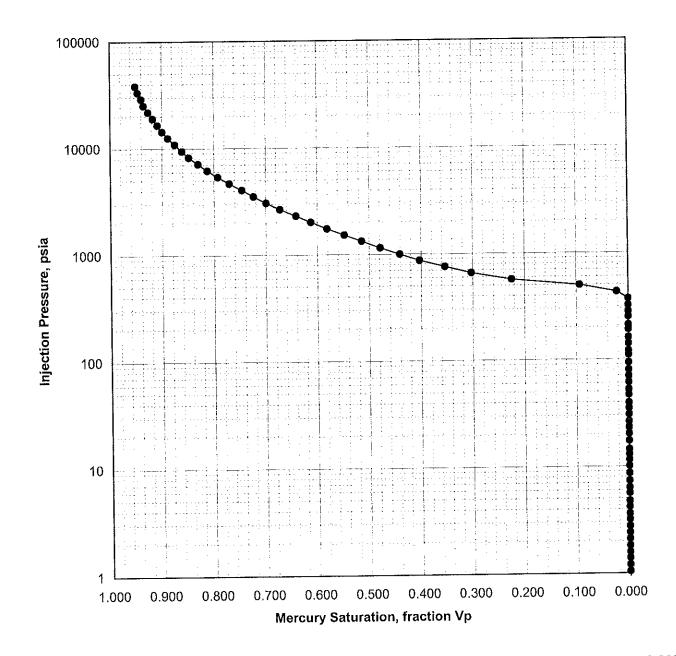
0.13

Depth, feet:

Ambient Condition Porosity, fraction:

5130.0

0.106



Median Pore Throat Radius, µm:

0.086

Hydrocarbon Density Gradient, psi/feet:

0.368

Water Density Gradient, psi/feet:

0.432

Company:

Talisman Energy Inc. East Simpson #2 Sample Number:

East Simpson #2 (2388')

Well: Field:

N/A

Depth, feet: Air Permeability, mD: 2388.0 103

Formation: Country: Albian - Nanushuk Alaska Porosity, fraction: File Number: 0.290 52132-08-6055

Injection	Mercury	1.0-Mercury	Pore		Con	version to O	ther	Est'd He	ight, feet
Injection Pressure,	Saturation,	Saturation,	Radius,	J		y Fluid Syst			ee Water
	fraction	fraction	microns	Function	G-W	Í G-O I	O-W	G-W	o-W
psia	Haction	Hadudir	THOTOTIO	, anonon		<u> </u>			
0.80	0.000	1.000	136	0.00887	0.152	0.052	0.066	N/A	0.78
0.90	0.000	1.000	120.0	0.01	0.171	0.059	0.074	N/A	0.87
1,03	0.000	1,000	105.0	0.0115	0.196	0.067	0.085	N/A	1.00
1,03	0.000	1.000	89.8	0.0134	0.229	0.079	0.099	N/A	1.17
1,20	0.000	1.000	77.6	0.0155	0,265	0,091	0.115	N/A	1.36
1.6	0.000	1,000	67.8	0.0177	0.304	0.104	0.132	N/A	1.56
1.8	0.000	1.000	59.2	0.0203	0.348	0.119	0.151	N/A	1.78
2.1	0.000	1,000	51.8	0.0232	0.398	0,136	0.172	N/A	2.03
2.4	0.000	1.000	44.90	0.0268	0.458	0.157	0,198	N/A	2.3
2.4	0.000	1.000	39.40	0.0305	0.522	0.179	0.23	N/A	2.7
3,2	0.000	1.000	34.00	0.0353	0.605	0.207	0.26	N/A	3.1
3.6	0.000	1.000	29.80	0.0403	0.69	0.237	0.30	N/A	3.5
4.2	0.000	1,000	25.80	0.0466	0.798	0,274	0.35	N/A	4.1
4.2 4.8	0.000	1.000	22.70	0.0529	0.906	0.31	0.39	N/A	4.6
5,6	0.000	1.000	19.30	0.0624	1.07	0.366	0.46	N/A	5.5
6.3	0.000	1.000	17.10	0,0705	1.21	0.414	0.52	N/A	6.2
7.4	0.000	1.000	14.70	0.082	1.40	0.481	0,61	N/A	7.2
8.6	0.000	1,000	12,50	0.0961	1.65	0.564	0.71	N/A	8.4
10.1	0.000	1.000	10.70	0.112	1.9	0.659	0.83	N/A	9.8
11.5	0.000	1.000	9.36	0.128	2.2	0,754	0.95	N/A	11.2
13.0	0.132	0.868	8.34	0.144	2.5	0.846	1.07	N/A	12.6
14.4	0.132	0.691	7.500	0.16	2.7	0.941	1.19	N/A	14.0
17.4	0.507	0.493	6.220	0.193	3.3	1.14	1.4	N/A	16.9
20.3	0.573	0.427	5.330	0.226	3.9	1.3	1.7	N/A	19.7
23.2	0.610	0.390	4.660	0.258	4.4	1.5	1.9	N/A	22.5
26.0	0.626	0.374	4.160	0,289	5.0	1.7	2.1	N/A	25.2
30.4	0.651	0.349	3,560	0.338	5.8	2.0	2.5	N/A	29.6
34.6	0.668	0.332	3.120	0.385	6.6	2.3	2.9	N/A	33.7
39.0	0.681	0.319	2.770	0.434	7.43	2.6	3.2	N/A	38.0
46.4	0.699	0.301	2.330	0.516	8,84	3.0	3.8	N/A	45.2
52.0	0.708	0.292	2.0800	0.579	9.9	3.4	4.29	N/A	50.6
60.7	0.721	0.279	1.7800	0.676	11.6	3.96	5.01	N/A	59.1
69,4	0.721	0.269	1,5600	0,771	13.2	4.53	5.72	N/A	67.4
79,6	0.742	0.258	1,3600	0.885	15.2	5.2	6.56	N/A	77.3
92.4	0.752	0.248	1.1700	1.03	17.6	6.03	7.62	N/A	89.8
110	0.761	0,239	1,0300	1.17	20.1	6.88	8.69	N/A	102.0
120	0.772	0,228	0.8910	1.35	23.1	7.92	10	N/A	118.0
140	0.782	0.218	0.7710	1.56	26.7	9.15	11.6	N/A	137.0
160	0.792	0.208	0,6680	1.8	30.8	10.6	13.3	N/A	157.0
190	0.801	0.199	0.5790	2.08	35.5	12.2	15,4	N/A	182.0
210	0.809	0.191	0.5060	2.38	40.7	14	17.6	N/A	208.0
	0.809	0.183	0.4400	2.73	46,8	16	20.3	N/A	239
250	0.017	0, 100	0.7700	4,,,	10,0				boratories

Company:

Talisman Energy Inc.

Sample Number:

East Simpson #2 (2388')

Well:

East Simpson #2

Depth, feet:

2388.0

Field:

N/A

Air Permeability, mD:

103

Formation:

Albian - Nanushuk

Porosity, fraction: File Number:

0.290

Country:

Alaska

52132-08-6055

Injection	Mercury	1.0-Mercury	Роге		Conversion to Other		Est'd Height, feet		
Pressure,	Saturation,	Saturation,	Radius,	J		y Fluid Syst			ee Water
psia	fraction	fraction	microns	Function	G-W	G-O	O-W	G-W	O-W
280	0.826	0.174	0.3820	3.15	53.8	18.5	23.3	N/A	275
320	0.835	0.165	0.3330	3.61	61.9	21.2	26.8	N/A	316
370	0.842	0.158	0.2890	4.16	71.2	24.4	30.8	N/A	363
430	0.849	0,151	0.2500	4.81	82.2	28.2	35.6	N/A	420
500	0.857	0.143	0.2180	5.51	94.4	32.4	40.9	N/A	482
570	0.863	0.137	0.1890	6.37	109	37.4	47.2	N/A	557
660	0.870	0.130	0.1650	7.3	125	42.8	54.1	N/A	638
760	0.876	0.124	0.1430	8.41	144	49.4	62.4	N/A	736
870	0.883	0.117	0.1240	9.67	166	56.8	71.7	N/A	845
1000	0.888	0.112	0.1080	11.1	191	65.3	82.5	N/A	973
1150	0.894	0.106	0.0939	12.8	219	75.1	94.9	N/A	1120
1320	0.899	0.101	0.0817	14.7	252	86.4	109	N/A	1290
1520	0.905	0.095	0.0710	16.9	290	99,4	126	N/A	1490
1750	0.910	0.090	0.0617	19.5	334	114	144	N/A	1700
2020	0.916	0.084	0.0536	22.4	384	132	166	N/A	1960
2320	0.920	0.080	0.0465	25.8	442	152	192	N/A	2260
2670	0.925	0.075	0.0405	29.7	509	174	220	N/A	2590
3070	0.930	0.070	0.0352	34.2	585	201	253	N/A	2980
3540	0.933	0.067	0.0306	39,3	673	231	291	N/A	3430
4070	0,937	0.063	0.0265	45.3	775	266	336	N/A	3960
4680	0.940	0.060	0.0231	52.1	891	305	386	N/A	4550
5390	0.944	0.056	0.0201	59,9	1030	352	444	N/A	5230
6210	0.946	0.054	0.0174	69.1	1180	405	512	N/A	6040
7130	0.951	0.049	0.0152	79,3	1360	465	588	N/A	6930
8210	0.954	0.046	0.0132	91.3	1560	536	677	N/A	7980
9450	0.956	0.044	0.0114	105	1800	617	779	N/A	9180
10880	0.959	0.041	0.0099	121	2070	710	897	N/A	10600
12490	0.961	0.039	0.0087	139	2380	815	1030	N/A	12100
14400	0.965	0.035	0.0075	160	2740	940	1190	N/A	14000
16560	0,966	0.034	0.0065	184	3150	1080	1370	N/A	16200
19060	0.968	0.032	0.0057	212	3630	1240	1570	N/A	18500
21910	0.969	0.031	0.0049	244	4170	1430	1810	N/A	21300
25250	0.970	0.030	0.0043	281	4810	1650	2080	N/A	24500
28990	0.973	0.027	0.0037	322	5520	1890	2390	N/A	28200
33370	0.974	0.026	0.0032	371	6350	2180	2750	N/A	32400
38400	0.975	0.025	0.0028	427	7310	2510	3170	N/A	37400
44250	0.977	0.023	0.0024	492	8420	2890	3650	N/A	43000
50910	0.977	0.023	0.0021	566	9690	3320	4200	N/A	49500
58590	0.978	0.022	0.0019	652	11200	3820	4830	N/A	56900

COMPANY:

Talisman Energy Inc.

FILE:

52132-08-6055

WELL:

East Simpson #2

FORMATION:

Albian - Nanushuk

Sample:

East Simpson #2 (2388')

Ambient Condition Air Permeability, mD:

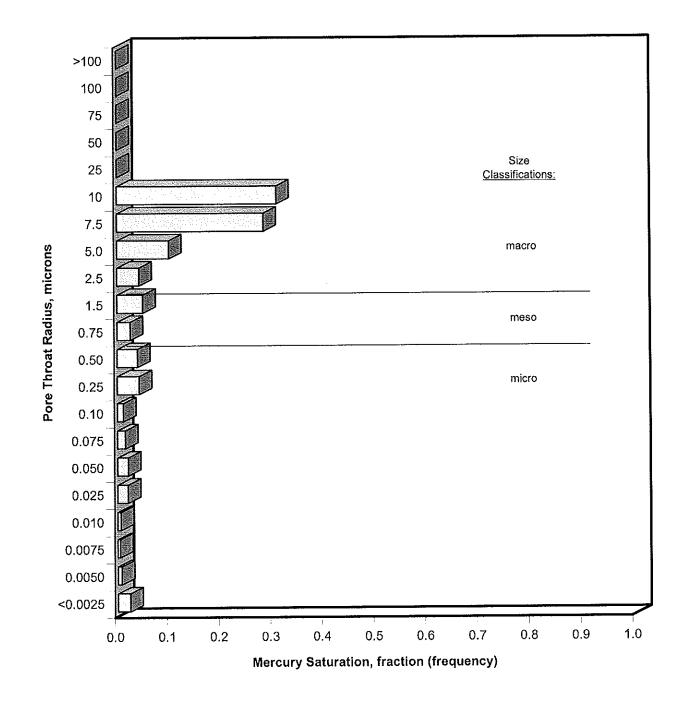
103

Depth, feet:

2388.0



0.290



Median Pore Throat Radius, µm:

Hydrocarbon Density Gradient, psi/feet: 6.26

0.376

Water Density Gradient, psi/feet:

COMPANY:

Talisman Energy Inc.

FILE:

52132-08-6055

WELL:

East Simpson #2

FORMATION:

Albian - Nanushuk

Sample:

East Simpson #2 (2388')

Ambient Condition Air Permeability, mD:

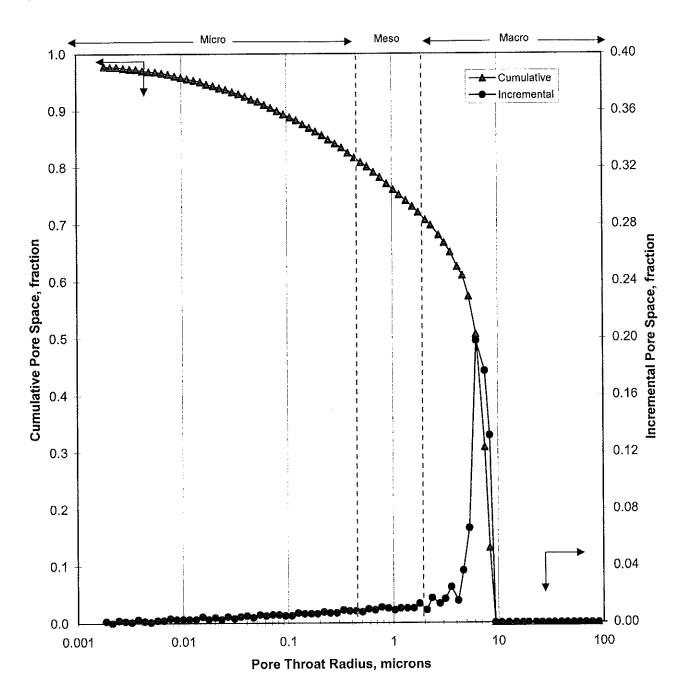
103

Depth, feet:

2388.0

Ambient Condition Porosity, fraction:

0.290



Median Pore Throat Radius, µm:

6.26 Hydrocarbon Density Gradient, psi/feet:

0.376

Water Density Gradient, psi/feet:

COMPANY:

Talisman Energy Inc.

FILE:

52132-08-6055

WELL:

East Simpson #2

FORMATION:

Albian - Nanushuk

Sample:

East Simpson #2 (2388')

Ambient Condition Air Permeability, mD:

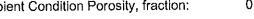
103

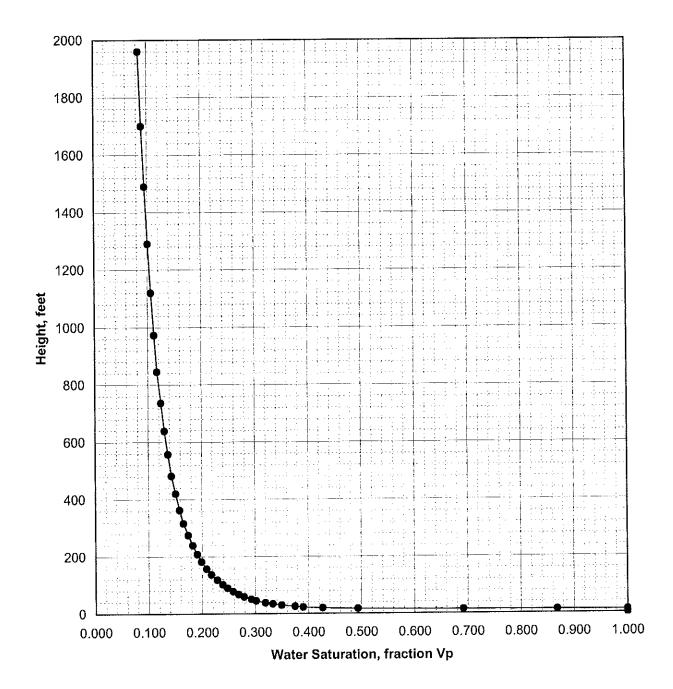
Depth, feet:

2388.0

Ambient Condition Porosity, fraction:

0.290





Median Pore Throat Radius, µm:

6.26

Hydrocarbon Density Gradient, psi/feet:

0.376

Water Density Gradient, psi/feet:

COMPANY:

Talisman Energy Inc.

FILE:

52132-08-6055

WELL:

East Simpson #2

FORMATION:

Albian - Nanushuk

Sample:

East Simpson #2 (2388')

Ambient Condition Air Permeability, mD:

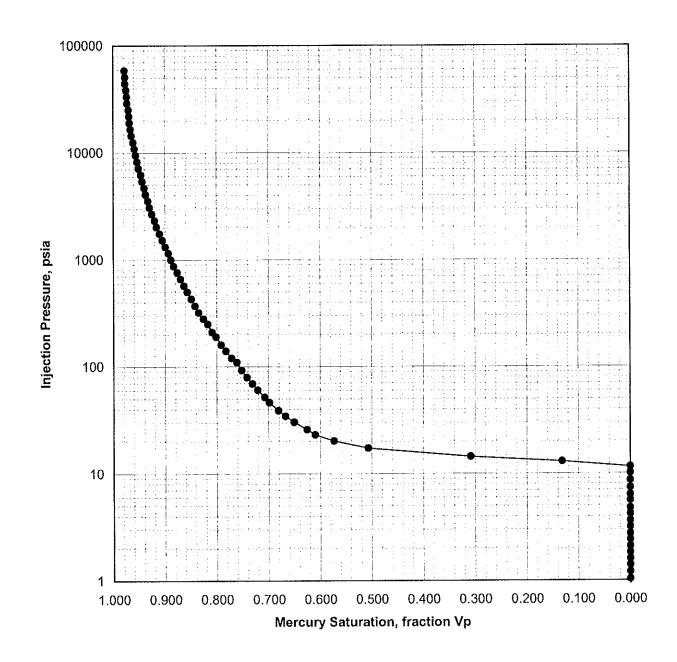
103

2388.0

0.290



Ambient Condition Porosity, fraction:



Median Pore Throat Radius, µm:

6.26

Hydrocarbon Density Gradient, psi/feet:

0.376

Water Density Gradient, psi/feet:

0.437

Company:

Talisman Energy Inc.

Sample Number:

East Simpson #2 (2392')

Well:

East Simpson #2

Depth, feet:

2392.0

Field: Formation: N/A

Air Permeability, mD:

776

Country:

Albian - Nanushuk Alaska Porosity, fraction: File Number:

0.281 52132-08-6055

Injection	Mercury	1.0-Mercury	Pore		Conversion to Other			Est'd Height, feet	
Pressure,	Saturation,	Saturation	Radius,	J	Laboratory			Above Fr	ee Water
psia	fraction	fraction	microns	Function	G-W	G-0	o-W	G-W	0-W
pola	, action			<u> </u>	<u> </u>				
0.80	0.000	1.000	136	0.0247	0.152	0.052	0,066	N/A	0.78
0.90	0.000	1,000	120.0	0.0279	0.171	0.059	0.074	N/A	0.87
1.03	0.000	1.000	105,0	0.0319	0.196	0.067	0.085	N/A	1.00
1,20	0.000	1.000	89.8	0.0373	0.229	0.079	0.099	N/A	1.17
1.39	0.000	1,000	77.6	0.0432	0.265	0.091	0.115	N/A	1.36
1.6	0,000	1.000	67.8	0.0495	0.304	0.104	0.132	N/A	1.56
1.8	0.000	1.000	59.2	0.0567	0.348	0.119	0.151	N/A	1.78
2.1	0.000	1.000	51.8	0.0648	0.398	0.136	0.172	N/A	2.03
2.4	0.000	1.000	44.90	0.0747	0.458	0.157	0.198	N/A	2.3
2.7	0.000	1.000	39.40	0.085	0.522	0.179	0.23	N/A	2.7
3.2	0.000	1.000	34.00	0.0985	0.605	0.207	0.26	N/A	3.1
3.6	0.000	1,000	29.80	0.112	0.69	0.237	0.30	N/A	3.5
4.2	0.000	1.000	25.80	0.13	0.798	0.274	0.35	N/A	4.1
4.8	0.000	1.000	22.70	0.148	0.906	0.31	0.39	N/A	4.6
5.6	0.000	1.000	19.30	0.174	1.07	0.366	0.46	N/A	5.5
6.3	0.000	1,000	17.10	0.197	1.21	0.414	0.52	N/A	6.2
7.4	0.000	1.000	14.70	0,228	1.40	0.481	0.61	N/A	7.2
8,6	0.000	1.000	12.50	0.268	1.65	0.564	0.71	N/A	8.4
10.1	0.000	1.000	10.70	0,313	1.9	0.659	0.83	N/A	9.8
11.5	0.000	1.000	9.36	0.358	2.2	0.754	0.95	N/A	11.2
13.0	0.000	1.000	8.34	0.402	2.5	0.846	1.07	N/A	12.6
14.4	0.000	1.000	7.500	0.447	2.7	0.941	1.19	N/A	14.0
17.4	0.207	0.793	6.220	0.539	3,3	1.14	1.4	N/A	16.9
20.3	0.454	0.546	5.330	0.629	3,9	1.3	1.7	N/A	19.7
23.2	0.542	0.458	4.660	0.719	4.4	1.5	1.9	N/A	22,5
25.9	0,559	0.441	4,170	0.805	4.9	1.7	2.1	N/A	25.2
30.4	0.577	0.423	3.560	0.941	5.8	2.0	2,5	N/A	29.5
34.6	0.605	0.395	3,130	1.07	6.59	2.3	2.9	N/A	33.6
38.9	0.624	0.376	2.780	1.21	7.41	2.5	3.2	N/A	37.8
46.3	0.648	0.352	2,330	1.44	8.82	3.0	3.8	N/A	45.0
51.9	0.661	0.339	2.0800	1.61	9.88	3.4	4.28	N/A	50.5
60.6	0.677	0.323	1.7800	1.88	11.5	3.96	5	N/A	59.0
69.2	0.690	0.310	1.5600	2.15	13.2	4.52	5.71	N/A	67.3
79.4	0.702	0.298	1.3600	2.46	15.1	5,19	6.55	N/A	77.2
92.2	0.714	0.286	1.1700	2.86	17.6	6.02	7.6	N/A	89.6
110	0.725	0.275	1.0300	3.26	20	6.87	8.67	N/A	102.0
120	0.736	0,264	0.8920	3.76	23.1	7.91	9.99	N/A	118.0
140	0.747	0.253	0.7720	4.34	26.7	9.14	11.5	N/A	136.0
160	0.758	0.242	0,6690	5.01	30.8	10.6	13.3	N/A	157.0
190	0.767	0.233	0.5800	5.78	35.5	12.2	15.4	N/A	182.0
210	0.775	0.225	0.5060	6.62	40.7	13.9	17.6	N/A	208.0
250	0.784	0.216	0.4400	7.61	46.7	16	20.2	N/A	238

Core Laboratories Advanced Rock Properties

58 of 154

Company:

Talisman Energy Inc.

Sample Number:

East Simpson #2 (2392')

Well:

East Simpson #2

Depth, feet:

2392.0

Field:

N/A

Air Permeability, mD:

Formation:

Albian - Nanushuk

Porosity, fraction:

776 0.281

Country:

Alaska

File Number:

52132-08-6055

Injection	Mercury	1.0-Mercury	Pore		Conversion to Other		Est'd Height, feet		
Pressure,	Saturation,	Saturation,	Radius,	J	Laborato	ry Fluid Syst	ems, psia	Above Free Water	
psia	fraction	fraction	microns	Function	G-W	G-O	O-W	G-W	O-W
							·		
280	0.792	0.208	0.3820	8.77	53.8	18,5	23.3	N/A	275
320	0.800	0.200	0.3330	10.1	61.8	21.2	26,8	N/A	316
370	0.808	0.192	0.2890	11.6	71.2	24.4	30.8	N/A	363
430	0.815	0.185	0.2500	13.4	82.2	28.2	35.6	N/A	420
500	0.822	0.178	0.2180	15,4	94.3	32.3	40.8	N/A	481
570	0.829	0.171	0.1890	17.7	109	37.4	47.2	N/A	557
660	0,835	0.165	0.1650	20.3	125	42.8	54.1	N/A	638
760	0.841	0.159	0.1430	23.4	144	49.4	62.3	N/A	735
870	0.848	0.152	0.1240	27	165	56.7	71.7	N/A	845
1000	0.854	0.146	0.1080	31	190	65.3	82.5	N/A	973
1150	0.859	0.141	0.0940	35.7	219	75.1	94.8	N/A	1120
1320	0,865	0.135	0.0817	41	252	86,4	109	N/A	1290
1520	0.870	0.130	0.0710	47.2	290	99.4	126	N/A	1490
1750	0.876	0.124	0.0617	54.3	334	114	144	N/A	1700
2020	0.880	0.120	0.0536	62.5	384	132	166	N/A	1960
2320	0.886	0.114	0,0465	72	442	152	191	N/A	2250
2670	0.890	0.110	0.0405	82.9	509	174	220	N/A	2590
3070	0.894	0.106	0.0352	95.3	585	201	253	N/A	2980
3540	0.898	0.102	0.0306	110	673	231	291	N/A	3430
4070	0.903	0.097	0.0265	126	775	266	336	N/A	3960
4680	0.905	0.095	0.0231	145	891	305	386	N/A	4550
5390	0.910	0.090	0.0201	167	1030	352	444	N/A	5230
6210	0.913	0.087	0.0174	192	1180	405	512	N/A	6040
7130	0.917	0.083	0.0152	221	1360	465	588	N/A	6930
8210	0.920	0.080	0.0132	254	1560	536	677	N/A	7980
9450	0.924	0.076	0.0114	293	1800	617	779	N/A	9180
10880	0,926	0.074	0.0099	337	2070	710	896	N/A	10600
12490	0.929	0.071	0.0087	387	2380	815	1030	N/A	12100
14400	0.932	0.068	0,0075	446	2740	940	1190	N/A	14000
16560	0.934	0.066	0.0065	513	3150	1080	1370	N/A	16200
19060	0.936	0.064	0.0057	591	3630	1240	1570	N/A	18500
21910	0,938	0.062	0.0049	679	4170	1430	1810	N/A	21300
25250	0.940	0,060	0.0043	783	4810	1650	2080	N/A	24500
28990	0.941	0.059	0.0037	899	5520	1890	2390	N/A	28200
33370	0.942	0.058	0.0032	1030	6350	2180	2750	N/A	32400
38400	0.944	0.056	0.0028	1190	7310	2510	3170	N/A	37400
44250	0.945	0.055	0.0024	1370	8420	2890	3650	N/A	43000
50910	0.945	0.055	0.0021	1580	9690	3320	4200	N/A	49500
58590	0.946	0.054	0.0019	1820	11200	3820	4830	N/A	56900

COMPANY:

Talisman Energy Inc.

FILE:

52132-08-6055

WELL:

East Simpson #2

FORMATION:

Albian - Nanushuk

Sample:

East Simpson #2 (2392')

Ambient Condition Air Permeability, mD:

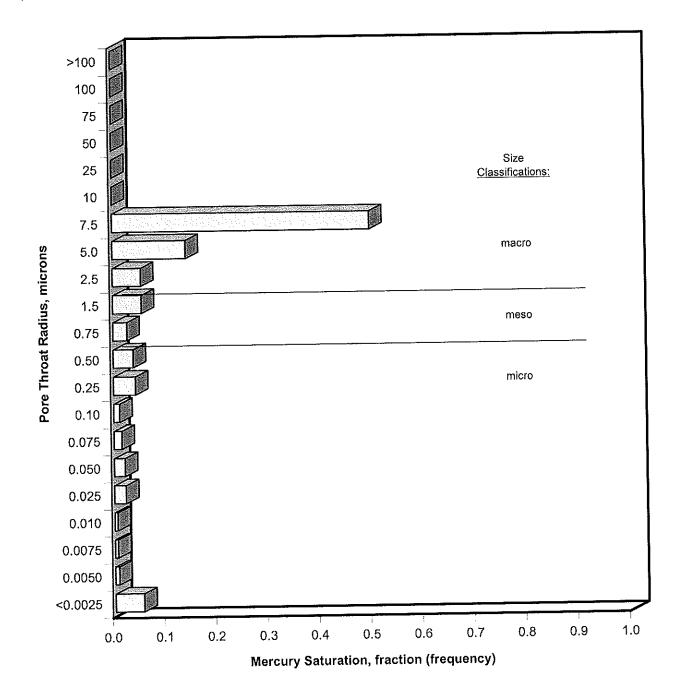
776

Depth, feet:

2392.0

Ambient Condition Porosity, fraction:

0.281



Median Pore Throat Radius, µm:

4.98

Hydrocarbon Density Gradient, psi/feet:

0.376

Water Density Gradient, psi/feet:

COMPANY:

Talisman Energy Inc.

FILE:

52132-08-6055

WELL:

East Simpson #2

FORMATION:

Albian - Nanushuk

Sample:

East Simpson #2 (2392')

Ambient Condition Air Permeability, mD:

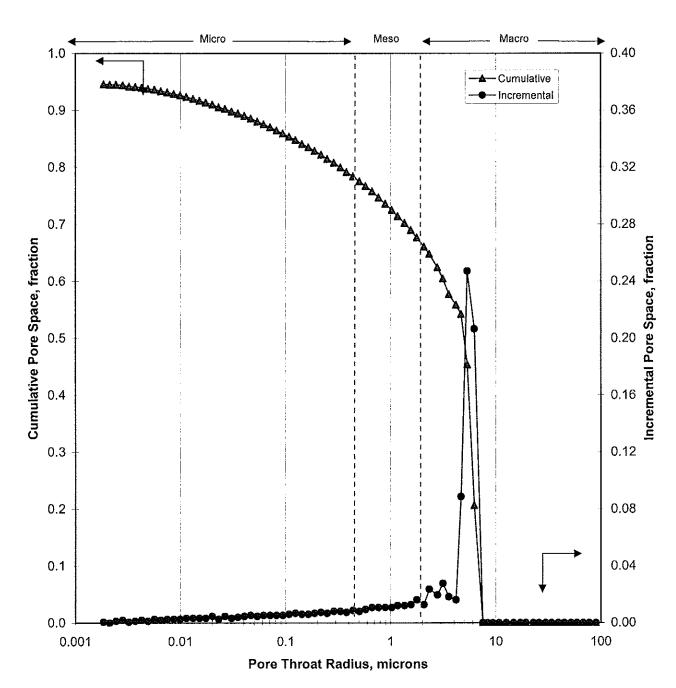
776

Depth, feet:

2392.0

Ambient Condition Porosity, fraction:

0.281



Median Pore Throat Radius, µm:

4.98 Hydrocarbon Density Gradient, psi/feet: 0.376

Water Density Gradient, psi/feet:

COMPANY:

Talisman Energy Inc.

FILE:

52132-08-6055

WELL:

East Simpson #2

FORMATION:

Albian - Nanushuk

Sample:

East Simpson #2 (2392')

Ambient Condition Air Permeability, mD:

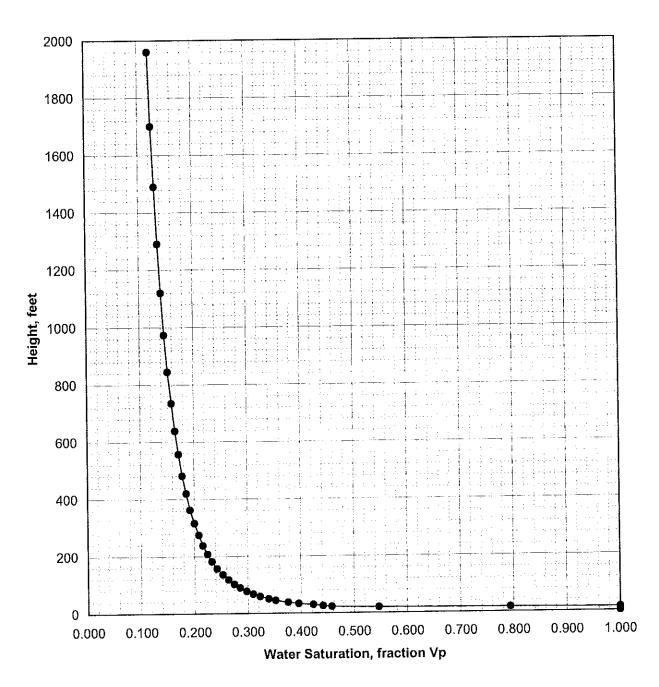
776

Depth, feet:

2392.0

Ambient Condition Porosity, fraction:

0.281



Median Pore Throat Radius, µm:

4.98

Hydrocarbon Density Gradient, psi/feet:

0.376

Water Density Gradient, psi/feet:

COMPANY: WELL: Talisman Energy Inc.

East Simpson #2

FILE: FORMATION:

52132-08-6055

Albian - Nanushuk

Sample:

East Simpson #2 (2392')

00.0

Ambient Condition Air Permeability, mD:

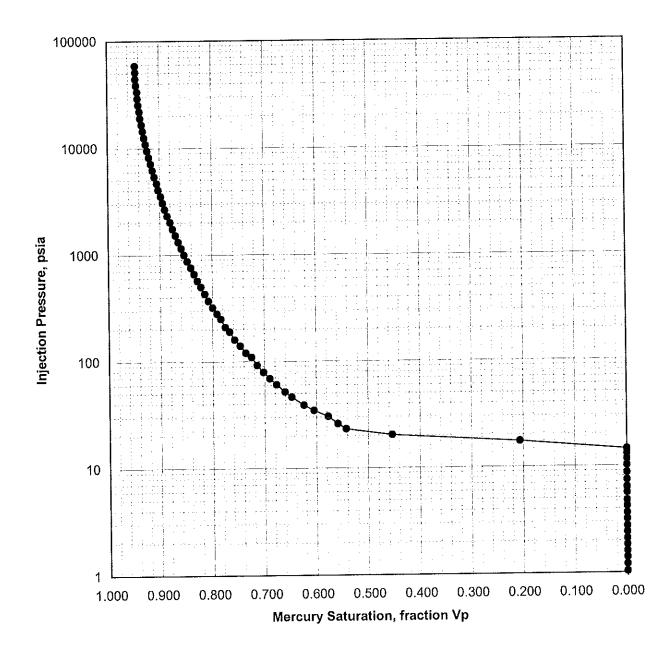
776

Depth, feet:

2392.0

Ambient Condition Porosity, fraction:

0.281



Median Pore Throat Radius, µm:

4.98

Hydrocarbon Density Gradient, psi/feet:

0.376

Water Density Gradient, psi/feet:

0.437

Company:

Talisman Energy Inc.

Sample Number: East Simpson #2

East Simpson #2 (2395.5')

Well:

Depth, feet:

2395.5

Field:

N/A

Air Permeability, mD:

660

Formation:

Albian - Nanushuk

Porosity, fraction: File Number:

0.265

Country:

Alaska

52132-08-6055

Injection	Mercury	1.0-Mercury	Pore			version to C		Est'd Height, feet Above Free Water	
Pressure,	Saturation,	₹ I	Radius,	J		y Fluid Syst			
psia	fraction	fraction	microns	Function	G-W	G-O	O-W	G-W	O-W
0.78	0.000	1.000	138	0.0231	0.149	0.051	0.065	N/A	0.76
0.91	0.000	1.000	118.0	0.0269	0.174	0.060	0.075	N/A	0.89
1.03	0.000	1.000	105.0	0.0304	0.196	0.067	0.085	N/A	1.00
1.19	0.000	1.000	90.9	0.0351	0.226	0.078	0.098	N/A	1.16
1.39	0.000	1,000	77.6	0.041	0.265	0.091	0.115	N/A	1.36
1.6	0.000	1.000	68.4	0,0466	0.301	0.103	0.130	N/A	1.53
1.8	0.000	1.000	59.6	0.0534	0.345	0.118	0.149	N/A	1.76
2.1	0.000	1,000	51.8	0.0616	0.398	0.136	0.172	N/A	2.03
2.4	0.000	1.000	44.90	0.071	0.458	0.157	0.198	N/A	2.3
2.7	0.000	1.000	39,40	0.0808	0.522	0,179	0.23	N/A	2.7
3,2	0.000	1.000	34.00	0,0936	0.605	0.207	0.26	N/A	3,1
3.6	0.000	1.000	29.90	0.106	0.687	0.236	0.30	N/A	3.5
4,2	0.000	1.000	25.80	0.124	0.798	0.274	0.35	N/A	4,1
4.8	0.000	1.000	22.70	0.14	0.906	0.31	0.39	N/A	4.6
5,6	0.000	1.000	19.20	0.166	1.07	0.367	0.46	N/A	5.5
6.3	0,000	1.000	17.10	0.187	1.21	0.414	0.52	N/A	6.2
7.4	0.000	1.000	14.70	0.217	1.40	0.481	0.61	N/A	7.2
8,6	0,000	1.000	12.50	0.255	1.65	0,564	0.71	N/A	8.4
10.1	0.000	1,000	10.70	0.297	1.92	0.658	0.83	N/A	9.8
11.5	0.000	1.000	9.39	0.339	2.19	0.752	0.95	N/A	11.2
13.0	0.000	1,000	8.34	0.382	2.47	0.846	1.07	N/A	12.6
14.4	0.000	1.000	7.500	0.425	2.74	0.941	1.19	N/A	14.0
17.4	0.000	1.000	6,220	0.513	3.31	1.14	1.4	N/A	16.9
20.3	0.000	1.000	5.330	0.598	3.86	1.3	1.7	N/A	19.7
23.2	0.040	0,960	4.670	0.683	4.41	1.5	1.9	N/A	22.5
26.0	0.125	0.875	4.160	0.766	4.94	1.7	2.1	N/A	25.2
30,3	0.276	0.724	3.560	0.894	5.77	2.0	2.5	N/A	29.5
34.7	0.367	0.633	3,120	1.02	6.60	2.3	2.9	N/A	33.7
39.0	0.409	0.591	2.770	1.15	7.42	2.5	3.2	N/A	37.8
46.3	0.454	0.546	2.340	1.36	8.81	3.0	3,8	N/A	45.0
52.1	0.477	0.523	2,0800	1.54	9.92	3.4	4.29	N/A	50.6
60.7	0,501	0.499	1.7800	1.79	11.5	3.96	5	N/A	59.0
69.3	0.520	0.480	1.5600	2.04	13,2	4.52	5.71	N/A	67.3
79.4	0.537	0.463	1.3600	2.34	15.1	5.18	6.54	N/A	77.1
92.4	0.553	0.447	1.1700	2.72	17.6	6.03	7.62	N/A	89.8
110	0,566	0.434	1.0200	3.11	20.1	6.89	8.7	N/A	103.0
120	0.579	0.421	0.8920	3.57	23.1	7.91	9.99	N/A	118.0
140	0.592	0.408	0.7720	4,13	26.7	9.15	11.6	N/A	137.0
160	0.604	0,396	0.6690	4.77	30.8	10.6	13.3	N/A	157.0
190	0.615	0,385	0.5810	5.49	35.5	12.2	15.4	N/A	182.0
210	0.627	0.373	0.5060	6.3	40.7	13.9	17.6	N/A	208.0
250	0.638	0.373	0.4400	7.24	46.7	16	20.2	N/A	238
200	0.030	0.30∠	0,4400	1,47	70,1		24.2	, 11/1	

Company:

Talisman Energy Inc.

East Simpson #2

Sample Number:

East Simpson #2 (2395.5')

Well:

Depth, feet:

2395,5

Field:

N/A

Air Permeability, mD:

660

Formation:

Albian - Nanushuk

Porosity, fraction:

0.265

Country:

Alaska

File Number:

52132-08-6055

Injection	Mercury	1.0-Mercury	Pore		Conversion to Other		Est'd Height, feet		
Pressure,	Saturation,	Saturation	Radius,	J		y Fluid Syst		Above Fr	ee Water
psia	fraction	fraction	microns	Function	G-W	G-O	O-W	G-W	O-W
		<u>,</u>			•				
280	0.648	0.352	0.3820	8.34	53.9	18.5	23.3	N/A	275
330	0.658	0.342	0.3320	9.59	62	21.2	26.8	N/A	316
370	0.668	0.332	0.2890	11	71.3	24,5	30.9	N/A	364
430	0.678	0.322	0.2510	12.7	81.9	28.1	35,5	N/A	419
500	0.687	0.313	0.2180	14.6	94.3	32.3	40.8	N/A	481
570	0.696	0.304	0.1900	16.8	109	37.2	47	N/A	554
660	0.705	0.295	0,1650	19.3	125	42.8	54	N/A	637
760	0.714	0.286	0.1430	22.3	144	49.5	62.5	N/A	737
870	0.721	0.279	0.1240	25.6	166	56.7	71.7	N/A	845
1000	0.730	0.270	0.1080	29.5	190	65.2	82.4	N/A	972
1150	0.737	0.263	0.0939	33.9	219	75.1	94.9	N/A	1120
1320	0.744	0.256	0.0817	39	252	86.3	109	N/A	1290
1520	0.751	0.249	0.0710	44.9	290	99.4	126	N/A	1490
1750	0.757	0.243	0.0618	51.6	333	114	144	N/A	1700
2020	0.764	0.236	0.0536	59.5	384	132	166	N/A	1960
2320	0.770	0,230	0.0466	68.4	442	151	191	N/A	2250
2670	0,776	0.224	0.0405	78.7	508	174	220	N/A	2590
3070	0.782	0.218	0.0352	90.6	585	201	253	N/A	2980
3530	0.788	0.212	0.0306	104	672	231	291	N/A	3430
4070	0.794	0.206	0.0266	120	775	266	335	N/A	3950
4680	0.799	0,201	0.0231	138	892	306	386	N/A	4550
5380	0.805	0.195	0.0201	159	1020	351	444	N/A	5230
6190	0.811	0.189	0.0175	183	1180	404	510	N/A	6010
7130	0.816	0.184	0.0152	210	1360	466	588	N/A	6930
8210	0.821	0.179	0.0132	242	1560	536	677	N/A	7980
9440	0.826	0.174	0.0115	278	1800	616	778	N/A	9170
10870	0.830	0.170	0.0100	320	2070	709	896	N/A	10600
12500	0,834	0.166	0.0087	368	2380	816	1030	N/A	12100
14390	0.838	0.162	0.0075	424	2740	939	1190	N/A	14000
16560	0.841	0.159	0.0065	488	3150	1080	1360	N/A	16000
19080	0,845	0.155	0.0057	562	3630	1250	1570	N/A	18500
21920	0.847	0.153	0.0049	646	4170	1430	1810	N/A	21300
25190	0.851	0.149	0.0043	742	4790	1640	2080	N/A	24500
29000	0,852	0.148	0.0037	855	5520	1890	2390	N/A	28200
33390	0.855	0.145	0.0032	984	6360	2180	2750	N/A	32400
38410	0.857	0.143	0.0028	1130	7310	2510	3170	N/A	37400
44160	0,858	0.142	0.0025	1300	8410	2880	3640	N/A	42900
50840	0.860	0.140	0.0021	1500	9680	3320	4190	N/A	49400
58450	0.861	0.139	0.0019	1720	11100	3820	4820	N/A	56800

COMPANY:

Talisman Energy Inc.

FILE:

52132-08-6055

WELL:

East Simpson #2

FORMATION:

Albian - Nanushuk

Sample:

East Simpson #2 (2395.5')

Ambient Condition Air Permeability, mD:

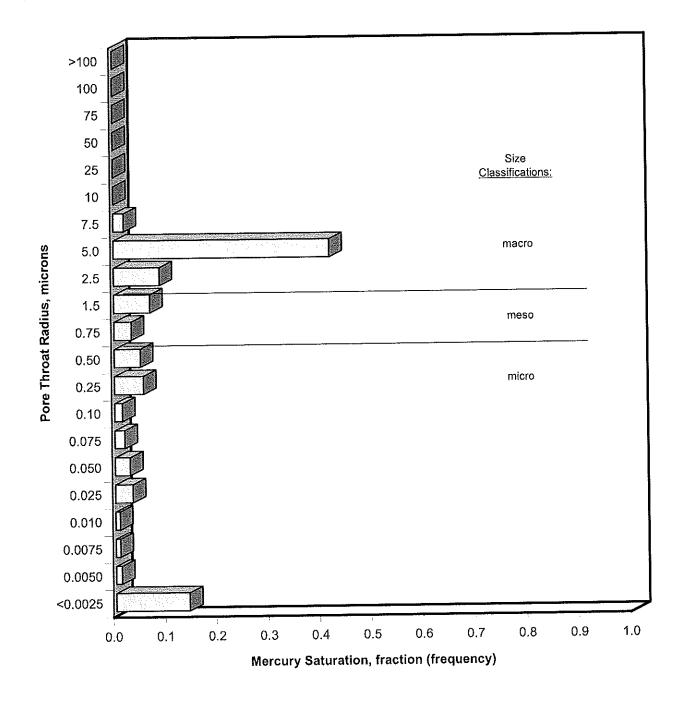
660

Depth, feet:

2395.5

Ambient Condition Porosity, fraction:

0.265



Median Pore Throat Radius, µm:

1.80

Hydrocarbon Density Gradient, psi/feet:

0.376

Water Density Gradient, psi/feet:

COMPANY:

Talisman Energy Inc.

FILE:

52132-08-6055

WELL:

East Simpson #2

FORMATION:

Albian - Nanushuk

Sample: Depth, feet: East Simpson #2 (2395.5')

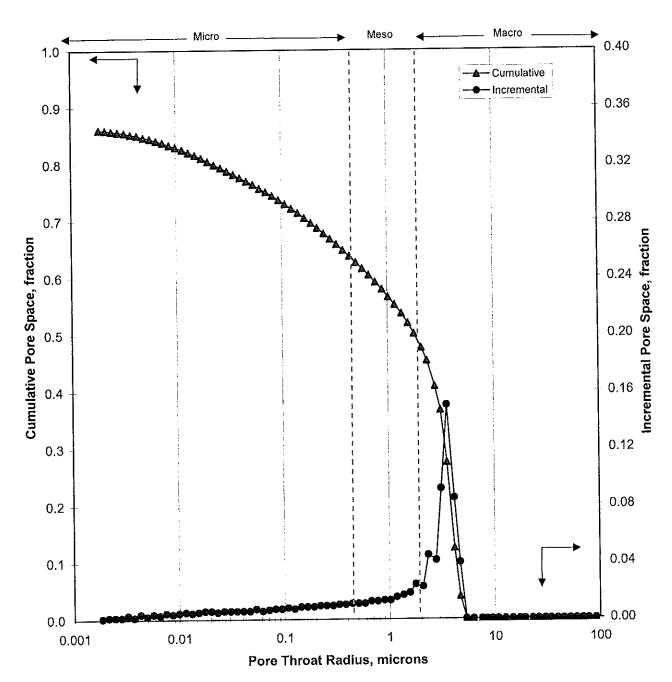
2395.5

Ambient Condition Air Permeability, mD:

660

Ambient Condition Porosity, fraction:

0.265



Median Pore Throat Radius, µm:

1.80 Hydrocarbon Density Gradient, psi/feet:

Water Density Gradient, psi/feet:

0.376

COMPANY:

Talisman Energy Inc.

FILE:

52132-08-6055

WELL:

East Simpson #2

FORMATION:

Albian - Nanushuk

Sample:

East Simpson #2 (2395.5')

Ambient Condition Air Permeability, mD:

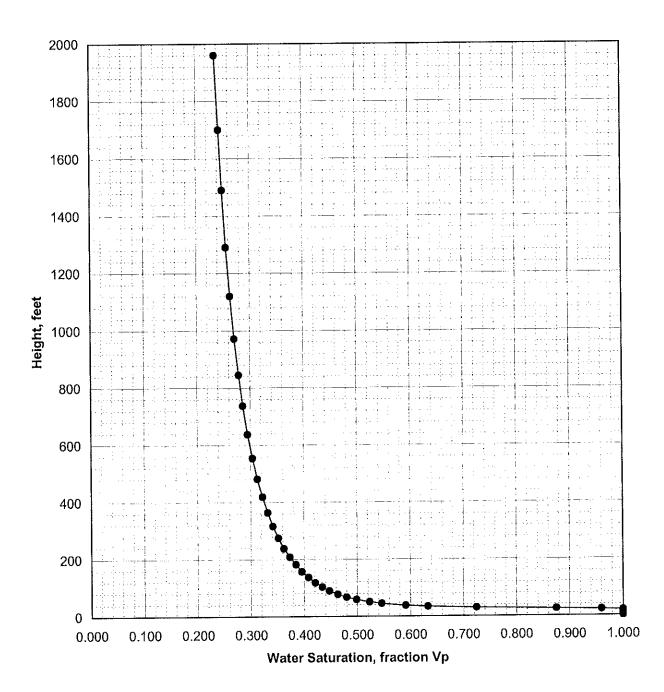
660

Depth, feet:

2395.5

Ambient Condition Porosity, fraction:

0.265



Median Pore Throat Radius, µm:

1.80

Hydrocarbon Density Gradient, psi/feet:

0.376

Water Density Gradient, psi/feet:

COMPANY:

Talisman Energy Inc.

FILE:

52132-08-6055

WELL:

East Simpson #2

FORMATION:

Albian - Nanushuk

Sample:

East Simpson #2 (2395.5')

Ambient Condition Air Permeability, mD:

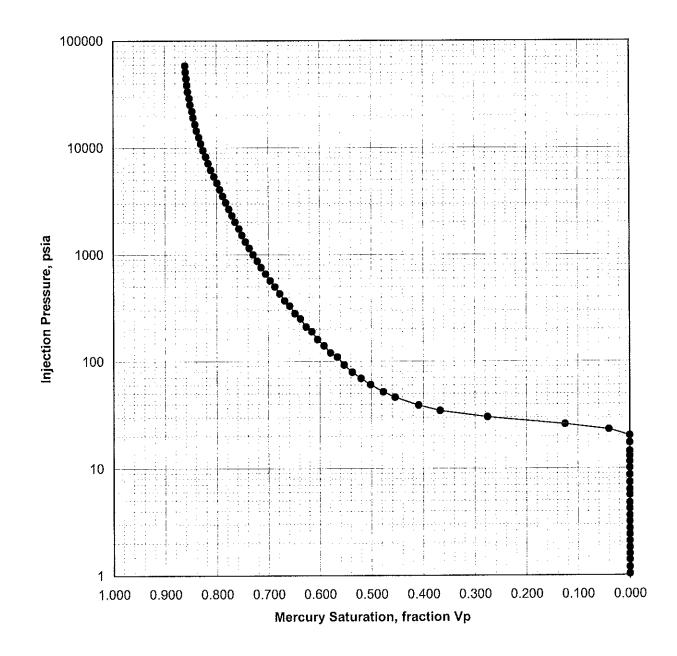
660

Depth, feet:

2395.5

Ambient Condition Porosity, fraction:

0.265



Median Pore Throat Radius, µm:

1.80

Hydrocarbon Density Gradient, psi/feet:

0.376

Water Density Gradient, psi/feet:

0.437

Company:

Talisman Energy Inc.

Sample Number:

East Simpson #2 (2399.5')

Well:

East Simpson #2

Depth, feet:

2399.5

Field:

N/A

Air Permeability, mD:

3.29

Formation:

Albian - Nanushuk

Porosity, fraction:

0.213

Country:

Alaska

File Number:

52132-08-6055

Injection	Mercury	1.0-Mercury	Pore	ı		version to O		Est'd Height, feet Above Free Water	
Pressure,	Saturation,	Saturation,	Radius,	J J	1	y Fluid Syste			
psia	fraction	fraction	microns	Function	G-W	G-O	O-W	G-W	0-W
0.78	0.000	1.000	138	0.00182	0.149	0.051	0.065	N/A	0.76
0.91	0.000	1.000	118.0	0.00212	0.174	0.060	0.075	N/A	0.89
1.03	0.000	1.000	105.0	0.00239	0.196	0.067	0.085	N/A	1.00
1.19	0.000	1.000	90.9	0.00276	0.226	0.078	0,098	N/A	1.15
1.39	0.000	1.000	77.6	0.00323	0.265	0.091	0.115	N/A	1.35
1.6	0.000	1.000	68.4	0.00366	0.301	0.103	0.130	N/A	1,53
1.8	0.000	1.000	59.6	0.0042	0.345	0.118	0.149	N/A	1.76
2.1	0.000	1.000	51.8	0.00484	0.398	0.136	0.172	N/A	2.03
2.4	0.000	1.000	44.90	0.00558	0.458	0.157	0.198	N/A	2.3
2.7	0.000	1.000	39.40	0.00635	0,522	0.179	0.23	N/A	2.7
3,2	0.000	1.000	34.00	0.00736	0.605	0.207	0.26	N/A	3.1
3.6	0.000	1.000	29,90	0.00730	0.687	0.236	0.30	N/A	3.5
4.2	0.000	1.000	25.80	0.00007	0.798	0.274	0.35	N/A	4.1
4.8	0.000	1.000	22.70	0.00372	0.906	0.31	0.39	N/A	4.6
5.6	0.000	1.000	19.20	0.013	1.07	0.367	0.46	N/A	5.5
6.3	0.000	1.000	17.10	0.0147	1.21	0.414	0.52	N/A	6.2
7.4	0.000	1.000	14.70	0.0171	1.40	0.481	0.61	N/A	7.2
8.6	0,000	1,000	12.50	0.02	1.65	0.564	0.71	N/A	8.4
10.1	0.000	1.000	10,70	0.0234	1.9	0.658	0.83	N/A	9.8
11.5	0.000	1.000	9.39	0.0267	2.2	0.752	0.95	N/A	11.2
13.0	0.000	1.000	8.34	0.0301	2.5	0.846	1.07	N/A	12.6
14.4	0.000	1.000	7.500	0.0334	2.7	0.941	1.19	N/A	14.0
17.4	0.000	1.000	6.220	0.0403	3.3	1.14	1.4	N/A	16.8
20.3	0.000	1.000	5.330	0.047	3.9	1,3	1.7	N/A	19.7
23.2	0.000	1.000	4.670	0.0537	4.4	1.5	1.9	N/A	22.5
26.3	0.000	1.000	4.110	0.061	5.0	1.7	2.2	N/A	25.6
31.0	0.000	1.000	3.490	0.0718	5.9	2.0	2.6	N/A	30.0
35,6	0.000	1,000	3.040	0.0825	6.77	2.3	2,9	N/A	34.5
40.0	0.000	1.000	2.710	0.0926	7.61	2.6	3.3	N/A	38.8
47.3	0.000	1.000	2.280	0.11	9.01	3.1	3.9	N/A	45.9
53.2	0.000	1.000	2.0300	0.123	10.1	3.5	4.39	N/A	51.7
61.8	0.014	0.986	1.7500	0.143	11.8	4,03	5.09	N/A	60.0
70.4	0.039	0.961	1.5400	0.163	13.4	4.59	5.8	N/A	68.3
80.3	0.101	0.899	1.3500	0.186	15.3	5,24	6.62	N/A	78.0
93,0	0.193	0.807	1.1600	0.216	17.7	6.07	7.67	N/A	90.4
110	0,256	0.744	1.0200	0.245	20.2	6.91	8.73	N/A	103.0
120	0.316	0.684	0,8900	0,282	23.1	7.93	10	N/A	118.0
140	0,370	0.630	0.7710	0,325	26.7	9.15	11.6	N/A	137.0
160	0.417	0.583	0,6690	0.375	30.8	10,5	13.3	N/A	157.0
190	0.453	0.547	0.5810	0.431	35.4	12.1	15.3	N/A	180.0
210	0.487	0.513	0.5070	0.494	40.6	13.9	17.6	N/A	207.0
210 250	0.467	0.484	0.3070	0.494	46.7	16	20.2	N/A	238
200	0.010	0.404	0.4410	0.000	40.1	IV		Coro Lab	200

Company:

Talisman Energy Inc.

Sample Number:

East Simpson #2 (2399.5')

Well:

East Simpson #2

Depth, feet:

Field:

2399.5

Formation:

N/A

Air Permeability, mD: Porosity, fraction:

3.29 0.213

Country:

Albian - Nanushuk Alaska

File Number:

52132-08-6055

Pressure, psia Saturation, psia Saturation, psia Above Free Waler psia G-W	Injection	Mercury	1.0-Mercury	Pore			version to C			ight, feet
280		Saturation.	Saturation,	Radius,		ł				
330	psia	fraction	fraction	microns	Function	G-W	G-0	O-W	G-W	0-W
330								00.5		075
370 0.596 0.404 0.2890 0.867 71.2 24.4 30.8 N/A 363 430 0.619 0.381 0.2520 0.996 81.8 28.1 35.4 N/A 417 490 0.643 0.357 0.2190 1.15 94.1 32.3 40.8 N/A 481 570 0.663 0.337 0.1900 1.15 94.1 32.3 40.8 N/A 553 650 0.685 0.315 0.1650 1.52 125 42.7 54 N/A 636 760 0.705 0.295 0.1440 1.75 144 49.4 62.4 N/A 735 870 0.722 0.228 0.1240 2.01 166 56.7 71.6 N/A 848 1000 0.740 0.220 0.0180 2.31 190 65.2 82.3 N/A 172 1150 0.776 0.2243 0.0940 2.67										
480	330									
490 0.643 0.357 0.2190 1.15 94.1 32.3 40.8 N/A 481 570 0.663 0.337 0.1900 1.32 108 37.2 46.9 N/A 553 650 0.6685 0.315 0.1660 1.52 125 42.7 54 N/A 636 760 0.705 0.295 0.1430 1.75 124 49.4 49.4 62.4 N/A 735 870 0.722 0.278 0.1240 2.01 165 56.7 71.6 N/A 644 1000 0.740 0.260 0.1080 2.31 190 65.2 82.3 N/A 970 1150 0.757 0.243 0.0940 2.67 219 75.1 94.8 N/A 1120 1320 0.772 0.228 0.0818 3.06 252 86.3 109 N/A 1280 1520 0.786 0.214 0.0710 3.53 290 99.3 125 N/A 1770 1750 0.800 0.200 0.0618 4.06 333 114 144 N/A 1770 1750 0.800 0.200 0.0618 4.06 333 114 144 N/A 1770 1750 0.800 0.200 0.0618 4.06 333 114 144 N/A 1700 2202 0.815 0.185 0.0538 4.68 384 132 166 N/A 1960 2320 0.827 0.173 0.0466 5.38 441 151 191 N/A 2250 230 0.827 0.173 0.0466 5.38 441 151 191 N/A 2250 230 0.865 0.148 0.0352 7.12 585 201 253 N/A 2980 370 0.8651 0.148 0.0306 8.18 672 230 291 N/A 2980 4070 0.872 0.128 0.0266 9.43 774 266 335 N/A 3950 4860 0.882 0.118 0.0231 10.9 891 306 386 N/A 4550 5380 0.891 0.109 0.0201 12.5 1020 351 444 N/A 5230 6190 0.901 0.099 0.0175 14.4 1180 404 510 N/A 6010 7130 0.910 0.099 0.0175 14.4 1180 404 510 N/A 6010 7130 0.910 0.099 0.0175 14.4 1180 404 510 N/A 6010 7130 0.910 0.090 0.0152 16.5 1360 466 588 N/A 9930 8210 0.991 0.081 0.092 0.0175 14.4 1180 404 510 N/A 6010 7130 0.910 0.099 0.0175 14.4 1180 404 510 N/A 6010 7130 0.910 0.099 0.0175 14.4 1180 404 510 N/A 6010 7130 0.910 0.099 0.0175 14.4 1180 404 510 N/A 6010 12500 0.991 0.081 0.0132 19 1560 536 677 N/A 7980 9440 0.928 0.072 0.0115 21.9 1800 616 778 N/A 7980 9440 0.928 0.072 0.0115 21.9 1800 616 778 N/A 1980 0.991 0.095 0.0087 29 2380 816 1030 N/A 12000 12500 0.991 0.096 0.0087 29 2380 816 1030 N/A 12000 12500 0.991 0.096 0.0087 39.4 3600 0.991 0.099 0.0075 33.4 2740 939 1190 N/A 12000 12500 0.991 0.096 0.0087 39.4 3600 0.991 0.0090 0.0065 38.4 3150 1080 1380 N/A 12000 12500 0.991 0.096 0.0087 39.4 3600 0.996 0.0086 38.4 3150 1080 1380 N/A 12000 12500 0.996 0.0968 0.032 0.0007 67.2 6520 1890 2390 N/A 28200 33390 0.991 0.096 0.0032 77.4 6360 2180 2390 N/A 28200 33390 0.99	370		0.404							
570 0.683 0.337 0.1900 1.32 108 37.2 46.9 N/A 553 650 0.885 0.315 0.1650 1.52 125 42.7 54 N/A 636 760 0.705 0.295 0.1430 1.75 144 49.4 62.4 N/A 735 870 0.722 0.278 0.1240 2.01 166 66.7 71.6 N/A 844 1000 0.740 0.260 0.1080 2.31 190 65.2 82.3 N/A 970 1150 0.757 0.243 0.0940 2.67 219 75.1 94.8 N/A 1120 1320 0.7772 0.228 0.0818 3.06 252 86.3 109 N/A 1470 150 0.800 0.200 0.0618 4.06 333 114 144 N/A 1470 2020 0.815 0.185 0.0536 4.68	430	0.619								
650 0.685 0.315 0.1650 1.52 125 42.7 54 N/A 636 760 0.705 0.295 0.1430 1.75 144 49.4 62.4 N/A 735 870 0.722 0.278 0.1240 2.01 165 56.7 71.6 N/A 844 1000 0.740 0.260 0.1080 2.31 190 65.2 82.3 N/A 970 1150 0.757 0.243 0.0940 2.67 219 75.1 94.8 N/A 1120 1320 0.772 0.228 0.0818 3.06 252 86.3 109 N/A 1280 1520 0.786 0.214 0.0710 3.53 290 99.3 125 N/A 1470 1750 0.800 0.200 0.0618 4.06 333 114 144 N/A 1700 2020 0.815 0.185 0.0536 4.68 384 132 166 N/A 1980 2320 0.827 0.173 0.0466 5.38 441 151 191 N/A 2250 2670 0.838 0.162 0.0405 6.18 508 174 220 N/A 2590 3070 0.851 0.149 0.0352 7.12 585 201 253 N/A 2980 3530 0.862 0.138 0.0306 8.18 672 230 291 N/A 3430 4070 0.872 0.128 0.0266 9.43 774 266 335 N/A 3950 4880 0.882 0.118 0.0231 10.9 891 306 386 N/A 4550 5380 0.891 0.109 0.0201 12.5 1020 351 444 N/A 5230 6190 0.901 0.090 0.0152 16.5 1380 466 588 N/A 6930 9440 0.901 0.090 0.0152 16.5 1380 466 588 N/A 6930 9440 0.902 0.0015 21.9 1800 616 778 N/A 6930 9440 0.902 0.0015 21.9 1800 616 778 N/A 6930 9440 0.902 0.0015 21.9 1800 616 778 N/A 6930 9440 0.902 0.0015 21.9 1800 616 778 N/A 6930 9440 0.902 0.0015 21.9 1800 616 778 N/A 6930 9440 0.902 0.0015 21.9 1800 616 778 N/A 6930 9440 0.902 0.0015 21.9 1800 616 778 N/A 9170 10860 0.934 0.066 0.0100 25.2 2070 709 896 N/A 10600 12500 0.941 0.059 0.0087 29 2380 816 1030 N/A 12000 12500 0.941 0.059 0.0087 29 2380 816 1030 N/A 12100 12500 0.941 0.059 0.0087 29 2380 816 1030 N/A 12100 12500 0.941 0.059 0.0087 29 2380 816 1030 N/A 12000 12500 0.961 0.009 0.0015 21.9 1800 616 778 N/A 9170 10860 0.934 0.066 0.0100 25.2 2070 709 896 N/A 12000 12500 0.961 0.009 0.0015 21.9 1800 616 778 N/A 9180 9440 0.9028 0.072 0.0115 21.9 1800 616 778 N/A 9170 10860 0.934 0.066 0.0100 25.2 2070 709 896 N/A 12000 12500 0.961 0.009 0.0057 33.4 2740 939 1190 N/A 14000 12500 0.961 0.009 0.0057 33.4 2740 939 1190 N/A 14000 12500 0.968 0.032 0.0037 67.2 6520 1890 2390 N/A 22500 0.968 0.032 0.0037 67.2 6520 1890 2390 N/A 22500 0.968 0.032 0.0037 67.2 6520 1890 2390 N/A 22500 0.968 0.032 0.0035 0.0035 89 7310 2510 31	490	0.643								
760 0.705 0.295 0.1430 1.75 144 49.4 62.4 N/A 735 870 0.722 0.278 0.1240 2.01 165 56.7 71.6 N/A 844 1000 0.740 0.260 0.1080 2.31 190 65.2 82.3 N/A 970 1150 0.757 0.243 0.0940 2.67 219 75.1 94.8 N/A 1120 1320 0.772 0.228 0.0818 3.06 252 86.3 109 N/A 1280 1520 0.786 0.214 0.0710 3.53 290 99.3 125 N/A 1470 1750 0.800 0.200 0.0618 4.06 333 114 144 N/A 170 2020 0.815 0.185 0.0536 4.68 384 132 166 N/A 1960 2320 0.827 0.173 0.0466 5.38										
870 0.722 0.278 0.1240 2.01 165 56.7 71.6 N/A 844 1000 0.740 0.260 0.1080 2.31 190 65.2 82.3 N/A 970 1150 0.757 0.243 0.0940 2.67 219 75.1 94.8 N/A 1120 1320 0.7772 0.228 0.0818 3.06 252 86.3 109 N/A 1280 1520 0.786 0.214 0.0710 3.53 290 99.3 125 N/A 1470 1750 0.800 0.200 0.0618 4.06 333 114 144 N/A 1770 2020 0.815 0.185 0.0536 4.68 384 132 166 N/A 1980 2320 0.827 0.173 0.0466 5.38 441 151 191 N/A 2250 3670 0.851 0.149 0.0352 7.12	650	0.685								
1000	760									
1150 0.757 0.243 0.0940 2.67 219 75.1 94.8 N/A 1120 1320 0.772 0.228 0.0818 3.06 252 86.3 109 N/A 1280 1520 0.786 0.214 0.0710 3.53 290 99.3 125 N/A 1470 1750 0.800 0.200 0.0618 4.06 333 114 144 N/A 1700 2020 0.816 0.185 0.0536 4.68 384 132 166 N/A 1960 2320 0.827 0.173 0.0466 5.38 441 151 191 N/A 2250 2670 0.838 0.162 0.0405 6.18 508 174 220 N/A 2590 3070 0.851 0.149 0.0352 7.12 585 201 253 N/A 2980 3530 0.862 0.138 0.0368 8.18	870	0.722								
1320 0.772 0.228 0.0818 3.06 252 86.3 109 N/A 1280 1520 0.786 0.214 0.0710 3.53 290 99.3 125 N/A 1470 1750 0.800 0.200 0.0618 4.06 333 114 144 N/A 1700 2020 0.815 0.185 0.0536 4.68 384 132 166 N/A 1960 2320 0.827 0.173 0.0466 5.38 441 151 191 N/A 2590 3070 0.851 0.149 0.0352 7.12 585 201 253 N/A 2980 3530 0.862 0.138 0.0366 9.43 774 266 335 N/A 2980 4680 0.882 0.118 0.0231 10.9 891 306 386 N/A 4550 5380 0.881 0.109 0.0201 12.5										
1520 0.786 0.214 0.0710 3.53 290 99.3 125 N/A 1470 1750 0.800 0.200 0.0618 4.06 333 114 144 N/A 1700 2020 0.815 0.185 0.0536 4.68 384 132 166 N/A 1960 2320 0.827 0.173 0.0466 5.38 441 151 191 N/A 2250 2670 0.838 0.162 0.0405 6.18 508 174 220 N/A 2590 3070 0.851 0.149 0.0352 7.12 585 201 253 N/A 2980 3530 0.862 0.138 0.0366 8.18 672 230 291 N/A 3430 4070 0.872 0.128 0.0266 9.43 774 266 335 N/A 3950 4680 0.882 0.118 0.0231 10.9		0.757								
1750 0.800 0.200 0.0618 4.06 333 114 144 N/A 1700 2020 0.815 0.185 0.0536 4.68 384 132 166 N/A 1960 2320 0.827 0.173 0.0466 5.38 441 151 191 N/A 2250 2670 0.838 0.162 0.0405 6.18 508 174 220 N/A 2590 3070 0.851 0.149 0.0352 7.12 585 201 253 N/A 2980 3530 0.862 0.138 0.0266 9.43 774 266 335 N/A 3950 4680 0.882 0.118 0.0231 10.9 891 306 386 N/A 4550 5380 0.891 0.109 0.0201 12.5 1020 351 444 N/A 5230 6190 0.901 0.099 0.0175 14.4	1320									
2020 0.815 0.185 0.0536 4.68 384 132 166 N/A 1960 2320 0.827 0.173 0.0466 5.38 441 151 191 N/A 2250 2670 0.838 0.162 0.0405 6.18 508 174 220 N/A 2590 3070 0.851 0.149 0.0352 7.12 585 201 253 N/A 2980 3530 0.862 0.138 0.0306 8.18 672 230 291 N/A 3430 4070 0.872 0.128 0.0266 9.43 774 266 335 N/A 3950 4680 0.882 0.118 0.0231 10.9 891 306 386 N/A 4550 5380 0.891 0.109 0.0201 12.5 1020 351 444 N/A 5230 6190 0.901 0.099 0.0175 14.4	1520	0.786								
2320 0.827 0.173 0.0466 5.38 441 151 191 N/A 2250 2670 0.838 0.162 0.0405 6.18 508 174 220 N/A 2590 3070 0.851 0.149 0.0352 7.12 585 201 253 N/A 2980 3530 0.862 0.138 0.0306 8.18 672 230 291 N/A 3430 4070 0.872 0.128 0.0266 9.43 774 266 335 N/A 3950 4680 0.882 0.118 0.0221 12.5 1020 351 444 N/A 5230 6190 0.901 0.099 0.0175 14.4 1180 404 510 N/A 6930 8210 0.910 0.090 0.0152 16.5 1360 456 588 N/A 6930 9440 0.928 0.072 0.0115 21.9	1750	0.800								
2670 0.838 0.162 0.0405 6.18 508 174 220 N/A 2590 3070 0.851 0.149 0.0352 7.12 585 201 253 N/A 2980 3530 0.862 0.138 0.0306 8.18 672 230 291 N/A 3430 4070 0.872 0.128 0.0266 9.43 774 266 335 N/A 3950 4680 0.882 0.118 0.0231 10.9 891 306 386 N/A 4550 5380 0.891 0.109 0.0201 12.5 1020 351 444 N/A 5230 6190 0.901 0.099 0.0175 14.4 1180 404 510 N/A 6010 7130 0.910 0.090 0.0152 16.5 1360 466 588 N/A 6930 8210 0.919 0.081 0.0132 19	2020	0,815	0.185							
3070 0.851 0.149 0.0352 7.12 585 201 253 N/A 2980 3530 0.862 0.138 0.0306 8.18 672 230 291 N/A 3430 4070 0.872 0.128 0.0266 9.43 774 266 335 N/A 3950 4680 0.882 0.118 0.0231 10.9 891 306 386 N/A 4550 5380 0.891 0.109 0.0201 12.5 1020 351 444 N/A 5230 6190 0.901 0.099 0.0175 14.4 1180 404 510 N/A 6010 7130 0.910 0.090 0.0152 16.5 1360 466 588 N/A 6930 8210 0.919 0.081 0.0132 19 1560 536 677 N/A 7980 9440 0.928 0.072 0.0115 21.9	2320	0.827	0.173							
3530 0.862 0.138 0.0306 8.18 672 230 291 N/A 3430 4070 0.872 0.128 0.0266 9.43 774 266 335 N/A 3950 4680 0.882 0.118 0.0231 10.9 891 306 386 N/A 4550 5380 0.891 0.109 0.0201 12.5 1020 351 444 N/A 5230 6190 0.901 0.099 0.0175 14.4 1180 404 510 N/A 6010 7130 0.910 0.090 0.0152 16.5 1360 466 588 N/A 6930 8210 0.919 0.081 0.0132 19 1560 536 677 N/A 7980 9440 0.928 0.072 0.0115 21.9 1800 616 778 N/A 1970 10860 0.934 0.066 0.0100 25.2	2670	0.838	0.162							
4070 0.872 0.128 0.0266 9.43 774 266 335 N/A 3950 4680 0.882 0.118 0.0231 10.9 891 306 386 N/A 4550 5380 0.891 0.109 0.0201 12.5 1020 351 444 N/A 5230 6190 0.901 0.099 0.0175 14.4 1180 404 510 N/A 6010 7130 0.910 0.090 0.0152 16.5 1360 466 588 N/A 6930 8210 0.919 0.081 0.0132 19 1560 536 677 N/A 7980 9440 0.928 0.072 0.0115 21.9 1800 616 778 N/A 9170 10860 0.934 0.066 0.0100 25.2 2070 709 896 N/A 10600 12500 0.941 0.059 0.0087 29	3070	0.851								
4680 0.882 0.118 0.0231 10.9 891 306 386 N/A 4550 5380 0.891 0.109 0.0201 12.5 1020 351 444 N/A 5230 6190 0.901 0.099 0.0175 14.4 1180 404 510 N/A 6010 7130 0.910 0.090 0.0152 16.5 1360 466 588 N/A 6930 8210 0.919 0.081 0.0132 19 1560 536 677 N/A 7980 9440 0.928 0.072 0.0115 21.9 1800 616 778 N/A 9170 10860 0.934 0.066 0.0100 25.2 2070 709 896 N/A 10600 12500 0.941 0.059 0.0087 29 2380 816 1030 N/A 12100 14390 0.947 0.053 0.0075 33.4	3530	0.862	0.138							
5380 0.891 0.109 0.0201 12.5 1020 351 444 N/A 5230 6190 0.901 0.099 0.0175 14.4 1180 404 510 N/A 6010 7130 0.910 0.090 0.0152 16.5 1360 466 588 N/A 6930 8210 0.919 0.081 0.0132 19 1560 536 677 N/A 7980 9440 0.928 0.072 0.0115 21.9 1800 616 778 N/A 9170 10860 0.934 0.066 0.0100 25.2 2070 709 896 N/A 10600 12500 0.941 0.059 0.0087 29 2380 816 1030 N/A 12100 14390 0.947 0.053 0.0075 33.4 2740 939 1190 N/A 14000 19070 0.957 0.043 0.0065 38.4 </td <td>4070</td> <td>0.872</td> <td>0.128</td> <td></td> <td></td> <td></td> <td></td> <td></td> <td></td> <td></td>	4070	0.872	0.128							
6190 0.901 0.099 0.0175 14.4 1180 404 510 N/A 6010 7130 0.910 0.090 0.0152 16.5 1360 466 588 N/A 6930 8210 0.919 0.081 0.0132 19 1560 536 677 N/A 7980 9440 0.928 0.072 0.0115 21.9 1800 616 778 N/A 9170 10860 0.934 0.066 0.0100 25.2 2070 709 896 N/A 10600 12500 0.941 0.059 0.0087 29 2380 816 1030 N/A 12100 14390 0.947 0.053 0.0075 33.4 2740 939 1190 N/A 14000 16560 0.951 0.049 0.0065 38.4 3150 1080 1360 N/A 16000 19070 0.957 0.043 0.0057 44	4680	0.882	0,118	0.0231						
7130 0.910 0.090 0.0152 16.5 1360 466 588 N/A 6930 8210 0.919 0.081 0.0132 19 1560 536 677 N/A 7980 9440 0.928 0.072 0.0115 21.9 1800 616 778 N/A 9170 10860 0.934 0.066 0.0100 25.2 2070 709 896 N/A 10600 12500 0.941 0.059 0.0087 29 2380 816 1030 N/A 12100 14390 0.947 0.053 0.0075 33.4 2740 939 1190 N/A 14000 16560 0.951 0.049 0.0065 38.4 3150 1080 1360 N/A 16000 19070 0.957 0.043 0.0057 44.2 3630 1250 1570 N/A 18500 21920 0.961 0.039 0.0049 <t< td=""><td>5380</td><td>0.891</td><td>0.109</td><td>0.0201</td><td></td><td></td><td></td><td></td><td></td><td></td></t<>	5380	0.891	0.109	0.0201						
8210 0.919 0.081 0.0132 19 1560 536 677 N/A 7980 9440 0.928 0.072 0.0115 21.9 1800 616 778 N/A 9170 10860 0.934 0.066 0.0100 25.2 2070 709 896 N/A 10600 12500 0.941 0.059 0.0087 29 2380 816 1030 N/A 12100 14390 0.947 0.053 0.0075 33.4 2740 939 1190 N/A 14000 16560 0.951 0.049 0.0065 38.4 3150 1080 1360 N/A 16000 19070 0.957 0.043 0.0057 44.2 3630 1250 1570 N/A 18500 21920 0.961 0.039 0.0049 50.8 4170 1430 1810 N/A 24500 29000 0.968 0.032 0.0035	6190	0.901	0.099	0.0175						
9440 0.928 0.072 0.0115 21.9 1800 616 778 N/A 9170 10860 0.934 0.066 0.0100 25.2 2070 709 896 N/A 10600 12500 0.941 0.059 0.0087 29 2380 816 1030 N/A 12100 14390 0.947 0.053 0.0075 33.4 2740 939 1190 N/A 14000 16560 0.951 0.049 0.0065 38.4 3150 1080 1360 N/A 16000 19070 0.957 0.043 0.0057 44.2 3630 1250 1570 N/A 18500 21920 0.961 0.039 0.0049 50.8 4170 1430 1810 N/A 21300 25180 0.965 0.035 0.0043 58.4 4790 1640 2080 N/A 24500 29000 0.968 0.032 0.0037 67.2 5520 1890 2390 N/A 28200 33390 0.971 0.029 0.0032 77.4 6360 2180 2750 N/A 32400 38410 0.974 0.026 0.0028 89 7310 2510 3170 N/A 37300 44160 0.975 0.025 0.0025 102 8410 2880 3640 N/A 42900 50840 0.977 0.023 0.0021 118 9680 3320 4190 N/A 49400	7130	0.910	0.090	0.0152						
10860 0.934 0.066 0.0100 25.2 2070 709 896 N/A 10600 12500 0.941 0.059 0.0087 29 2380 816 1030 N/A 12100 14390 0.947 0.053 0.0075 33.4 2740 939 1190 N/A 14000 16560 0.951 0.049 0.0065 38.4 3150 1080 1360 N/A 16000 19070 0.957 0.043 0.0057 44.2 3630 1250 1570 N/A 18500 21920 0.961 0.039 0.0049 50.8 4170 1430 1810 N/A 21300 25180 0.965 0.035 0.0043 58.4 4790 1640 2080 N/A 24500 29000 0.968 0.032 0.0037 67.2 5520 1890 2390 N/A 28200 33390 0.971 0.029 0.0032 </td <td>8210</td> <td>0.919</td> <td>0.081</td> <td>0,0132</td> <td></td> <td></td> <td></td> <td></td> <td></td> <td></td>	8210	0.919	0.081	0,0132						
12500 0.941 0.059 0.0087 29 2380 816 1030 N/A 12100 14390 0.947 0.053 0.0075 33.4 2740 939 1190 N/A 14000 16560 0.951 0.049 0.0065 38.4 3150 1080 1360 N/A 16000 19070 0.957 0.043 0.0057 44.2 3630 1250 1570 N/A 18500 21920 0.961 0.039 0.0049 50.8 4170 1430 1810 N/A 21300 25180 0.965 0.035 0.0043 58.4 4790 1640 2080 N/A 24500 29000 0.968 0.032 0.0037 67.2 5520 1890 2390 N/A 28200 33390 0.971 0.029 0.0032 77.4 6360 2180 2750 N/A 32400 38410 0.975 0.025 0.0025	9440	0.928	0.072	0.0115						
14390 0.947 0.053 0.0075 33.4 2740 939 1190 N/A 14000 16560 0.951 0.049 0.0065 38.4 3150 1080 1360 N/A 16000 19070 0.957 0.043 0.0057 44.2 3630 1250 1570 N/A 18500 21920 0.961 0.039 0.0049 50.8 4170 1430 1810 N/A 21300 25180 0.965 0.035 0.0043 58.4 4790 1640 2080 N/A 24500 29000 0.968 0.032 0.0037 67.2 5520 1890 2390 N/A 28200 33390 0.971 0.029 0.0032 77.4 6360 2180 2750 N/A 32400 38410 0.974 0.026 0.0028 89 7310 2510 3170 N/A 42900 50840 0.977 0.023 0.002	10860	0.934	0.066	0.0100						
16560 0.951 0.049 0.0065 38.4 3150 1080 1360 N/A 16000 19070 0.957 0.043 0.0057 44.2 3630 1250 1570 N/A 18500 21920 0.961 0.039 0.0049 50.8 4170 1430 1810 N/A 21300 25180 0.965 0.035 0.0043 58.4 4790 1640 2080 N/A 24500 29000 0.968 0.032 0.0037 67.2 5520 1890 2390 N/A 28200 33390 0.971 0.029 0.0032 77.4 6360 2180 2750 N/A 32400 38410 0.974 0.026 0.0028 89 7310 2510 3170 N/A 42900 44160 0.975 0.025 0.0025 102 8410 2880 3640 N/A 42900 50840 0.977 0.023 0.002	12500	0.941	0.059							
19070 0.957 0.043 0.0057 44.2 3630 1250 1570 N/A 18500 21920 0.961 0.039 0.0049 50.8 4170 1430 1810 N/A 21300 25180 0.965 0.035 0.0043 58.4 4790 1640 2080 N/A 24500 29000 0.968 0.032 0.0037 67.2 5520 1890 2390 N/A 28200 33390 0.971 0.029 0.0032 77.4 6360 2180 2750 N/A 32400 38410 0.974 0.026 0.0028 89 7310 2510 3170 N/A 37300 44160 0.975 0.025 0.0025 102 8410 2880 3640 N/A 49400 50840 0.977 0.023 0.0021 118 9680 3320 4190 N/A 49400	14390	0.947	0.053	0.0075						
21920 0.961 0.039 0.0049 50.8 4170 1430 1810 N/A 21300 25180 0.965 0.035 0.0043 58.4 4790 1640 2080 N/A 24500 29000 0.968 0.032 0.0037 67.2 5520 1890 2390 N/A 28200 33390 0.971 0.029 0.0032 77.4 6360 2180 2750 N/A 32400 38410 0.974 0.026 0.0028 89 7310 2510 3170 N/A 37300 44160 0.975 0.025 0.0025 102 8410 2880 3640 N/A 42900 50840 0.977 0.023 0.0021 118 9680 3320 4190 N/A 49400	16560	0.951	0.049	0.0065						
25180	19070	0.957	0.043	***						
29000 0.968 0.032 0.0037 67.2 5520 1890 2390 N/A 28200 33390 0.971 0.029 0.0032 77.4 6360 2180 2750 N/A 32400 38410 0.974 0.026 0.0028 89 7310 2510 3170 N/A 37300 44160 0.975 0.025 0.0025 102 8410 2880 3640 N/A 42900 50840 0.977 0.023 0.0021 118 9680 3320 4190 N/A 49400	21920	0.961	0.039	0.0049	50.8					
33390 0.971 0.029 0.0032 77.4 6360 2180 2750 N/A 32400 38410 0.974 0.026 0.0028 89 7310 2510 3170 N/A 37300 44160 0.975 0.025 0.0025 102 8410 2880 3640 N/A 42900 50840 0.977 0.023 0.0021 118 9680 3320 4190 N/A 49400	25180	0.965	0.035							
38410 0.974 0.026 0.0028 89 7310 2510 3170 N/A 37300 44160 0.975 0.025 0.0025 102 8410 2880 3640 N/A 42900 50840 0.977 0.023 0.0021 118 9680 3320 4190 N/A 49400	29000	0.968	0.032	0.0037						
44160 0.975 0.025 0.0025 102 8410 2880 3640 N/A 42900 50840 0.977 0.023 0.0021 118 9680 3320 4190 N/A 49400	33390	0.971	0.029	0.0032						
50840 0.977 0.023 0.0021 118 9680 3320 4190 N/A 49400	38410	0.974	0.026							
50040 0,677 0,020 0,0021 110 0,002	44160	0.975	0.025	0.0025						
58450 0.978 0.022 0.0019 135 11100 3820 4820 N/A 56800	50840	0.977	0.023	0.0021						
	58450	0.978	0.022	0.0019	135	11100	3820	4820	N/A	56800

COMPANY:

Talisman Energy Inc.

FILE:

52132-08-6055

WELL:

East Simpson #2

FORMATION:

Albian - Nanushuk

Sample:

East Simpson #2 (2399.5')

Ambient Condition Air Permeability, mD:

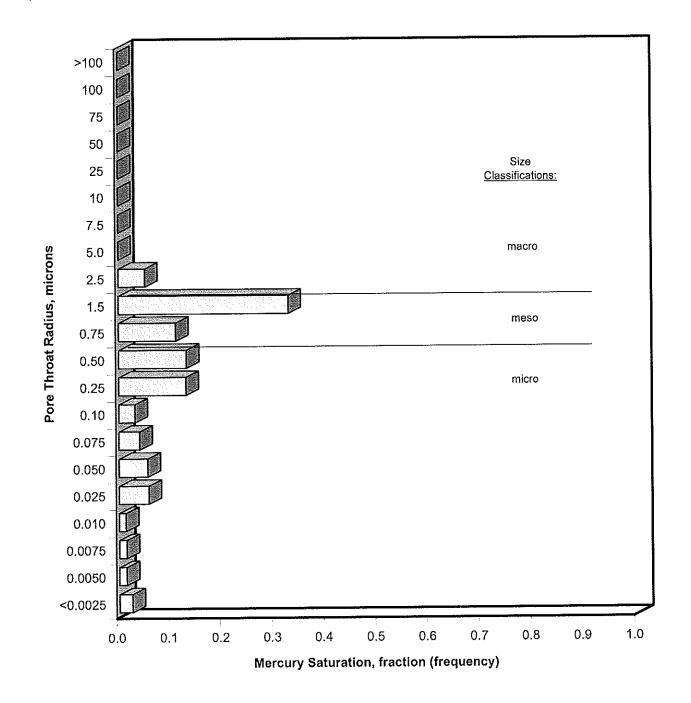
3,29

Depth, feet:

2399.5

Ambient Condition Porosity, fraction:

0.213



Median Pore Throat Radius, µm:

0.477

Hydrocarbon Density Gradient, psi/feet:

0.376

Water Density Gradient, psi/feet:

COMPANY:

Talisman Energy Inc.

FILE:

52132-08-6055

WELL:

East Simpson #2

FORMATION:

Albian - Nanushuk

Sample:

East Simpson #2 (2399.5')

Ambient Condition Air Permeability, mD:

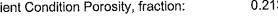
3.29

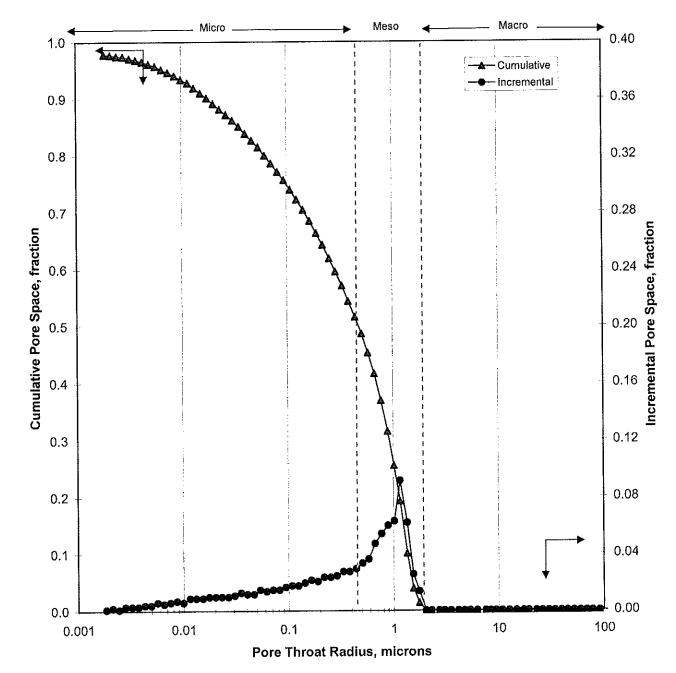
Depth, feet:

2399.5

Ambient Condition Porosity, fraction:

0.213





Median Pore Throat Radius, µm:

Hydrocarbon Density Gradient, psi/feet: 0.477

0.376

Water Density Gradient, psi/feet:

COMPANY:

Talisman Energy Inc.

FILE:

52132-08-6055

WELL:

East Simpson #2

FORMATION:

Albian - Nanushuk

Sample:

East Simpson #2 (2399.5')

Ambient Condition Air Permeability, mD:

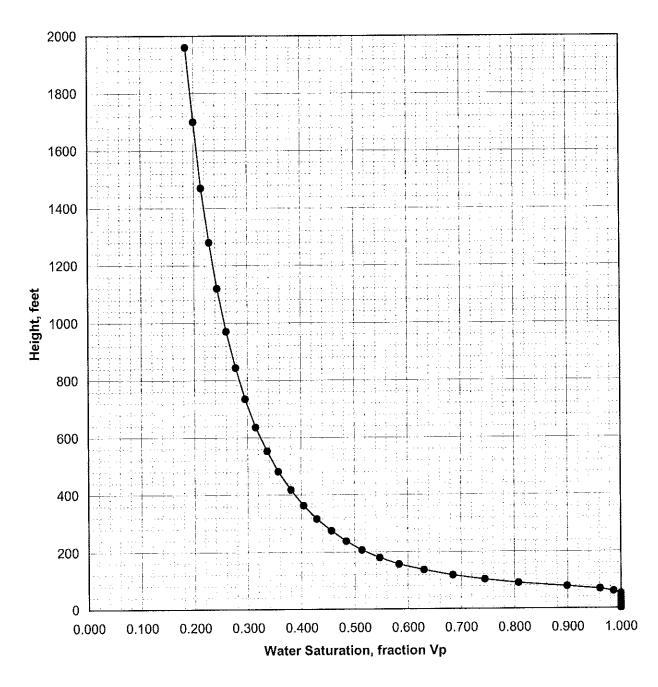
3.29

Depth, feet:

2399.5

Ambient Condition Porosity, fraction:

0.213



Median Pore Throat Radius, µm:

0.477

Hydrocarbon Density Gradient, psi/feet:

0.376

Water Density Gradient, psi/feet:

COMPANY:

Talisman Energy Inc.

FILE:

52132-08-6055

WELL:

East Simpson #2

FORMATION:

Albian - Nanushuk

Sample:

East Simpson #2 (2399.5')

Ambient Condition Air Permeability, mD:

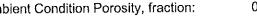
3.29

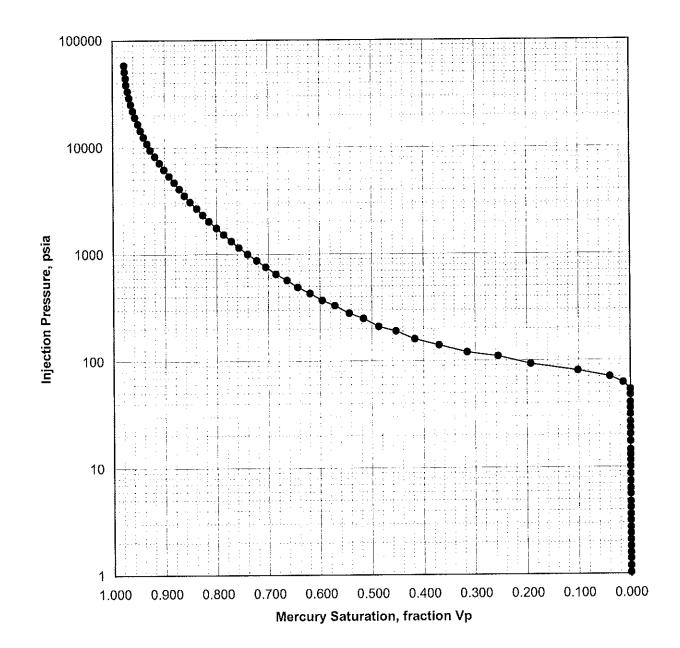
Depth, feet:

2399.5

Ambient Condition Porosity, fraction:

0.213





Median Pore Throat Radius, µm:

0.477

Hydrocarbon Density Gradient, psi/feet:

0.376

Water Density Gradient, psi/feet:

0.437

Company:

Talisman Energy Inc.

Sample Number:

East Simpson #2 (2405')

Well:

East Simpson #2

Depth, feet:

2405.0

Field:

N/A

Air Permeability, mD:

67.6

Formation:

Albian - Nanushuk

Porosity, fraction:

0.263

Country:

Alaska

File Number:

52132-08-6055

Injection	Mercury	1.0-Mercury	Роге		Conversion to Other			Est'd Hei	ght, feet
Pressure,	Saturation,	Saturation,	Radius,	J	Laboratory			Above Fr	
psia	fraction	fraction	microns	Function	G-W	G-0	O-W	G-W	O-W
pola	naodon	114,00,011	,,,,,,,,,,,		I				
0.80	0.000	1,000	136	0.00755	0.152	0.052	0.066	N/A	0.78
1.03	0.000	1.000	105.0	0.00975	0.196	0.067	0.085	N/A	1.00
1,20	0.000	1,000	89.8	0.0114	0.229	0.079	0.099	N/A	1.17
1.38	0.000	1.000	78.5	0.013	0.262	0.090	0.114	N/A	1.34
1.60	0.000	1.000	67.8	0.0151	0.304	0.104	0.132	N/A	1.56
1.8	0.000	1,000	59.2	0.0173	0.348	0.119	0.151	N/A	1.78
2.1	0.000	1.000	51.4	0.0199	0.40	0.137	0.173	N/A	2.04
2.4	0.000	1.000	45.2	0.0226	0.456	0.156	0.197	N/A	2.32
2.7	0.000	1.000	39.40	0.0259	0.522	0.179	0.226	N/A	2.7
3.2	0.000	1.000	34.00	0.0301	0.605	0.207	0.26	N/A	3.1
3.6	0.000	1.000	29.90	0.0342	0.687	0.236	0.30	N/A	3.5
4.2	0.000	1.000	25.80	0.0397	0.798	0.274	0.35	N/A	4.1
4.8	0,000	1.000	22,70	0.045	0.906	0.31	0.39	N/A	4.6
5,6	0.000	1.000	19.20	0.0533	1.07	0.367	0.46	N/A	5,5 6,2
6.3	0.000	1.000	17.10	0.06	1.21	0,414	0.52	N/A	7.1
7.4	0.000	1.000	14.70	0.0696	1.40	0.48	0.61	N/A N/A	7.1 8.4
8.6	0.000	1.000	12.50	0.0818	1.65	0.564	0.71	N/A	9,8
10.1	0.000	1.000	10.70	0.0954	1.92	0.658	0.83 0.95	N/A	11.2
11.5	0.000	1,000	9.38	0.109	2.2	0.753 0.845	1.07	N/A	12.6
13.0	0.000	1.000	8.35	0.123	2.5	0.645	1.07	N/A	14.0
14.4	0.000	1.000	7.51	0.136	2.7 3.3	1.13	1.43	N/A	16.8
17.3	0.000	1.000	6.240	0.164 0.192	3,3 3.9	1.13	1,7	N/A	19.7
20.3	0.000	1.000	5.330 4.670	0.192	3.9 4.4	1.52	1.9	N/A	22.5
23.2	0.020	0.980	4.070 4.160	0.219	5.0	1.7	2,1	N/A	25.2
26.0	0.077	0.923 0.763	3.560	0.240	5.8	2.0	2.5	N/A	29.5
30.3	0.237 0.311	0.763	3.110	0.328	6,6	2.3	2.9	N/A	33.7
34.7	0.311	0.647	2.770	0.37	7.44	2.6	3.2	N/A	37.9
39.1 46.4	0.397	0.603	2.330	0.439	8.83	3.0	3.8	N/A	45.0
40.4 52.1	0.419	0.581	2.070	0.493	9.92	3.4	4.3	N/A	50.7
60.8	0.445	0.555	1.7800	0.575	11.6	4.0	5,01	N/A	59.0
69.4	0.464	0.536	1,5600	0.657	13.2	4.53	5.72	N/A	67.4
79.6	0.481	0.519	1.3600	0.754	15.2	5.2	6.56	N/A	77.3
92.5	0.499	0.501	1.1700	0.875	17.6	6.03	7.62	N/A	89.8
105.5	0.513	0.487	1.0200	0.999	20.1	6.89	8.7	N/A	103.0
120	0.526	0.474	0.8900	1.15	23.1	7.93	10	N/A	118.0
140	0.540	0,460	0.7710	1.33	26.7	9.15	11.6	N/A	137.0
160	0,552	0.448	0.6680	1.53	30,8	10.6	13.3	N/A	157.0
190	0.566	0.434	0.5810	1,76	35.4	12.2	15.3	N/A	180.0
210	0,577	0.423	0,5060	2.02	40.7	14	17.6	N/A	207.0
250	0,588	0.412	0.4410	2.32	46.7	16	20.2	N/A	238.0
280	0.599	0.401	0.3820	2,68	53.9	18.5	23.3	N/A	275
	0.000	01701						Core Lat	oratories

76 of 154

Company:

Talisman Energy Inc.

Sample Number:

East Simpson #2 (2405')

Well:

East Simpson #2

Depth, feet:

2405.0

Field:

N/A

Air Permeability, mD:

67.6

Formation:

Albian - Nanushuk

Porosity, fraction:

0.263

Country:

Alaska

File Number:

52132-08-6055

Injection	Mercury	1.0-Mercury	Pore		Con	version to C	Other	Est'd He	ight, feet
Pressure,	Saturation,	Saturation,	Radius,	J		y Fluid Syst			ee Water
psia	fraction	fraction	microns	Function	G-W	G-O	O-W	G-W	O-W
· · · · · · · · · · · · · · · · · · ·									
330	0.611	0.389	0.3320	3.08	61.9	21.2	26.8	N/A	316
370	0.622	0.378	0,2880	3.55	71,3	24.5	30.9	N/A	364
430	0.633	0.367	0.2510	4.08	82.1	28.1	35.5	N/A	418
500	0.643	0.357	0.2180	4.69	94.4	32.4	40.9	N/A	482
570	0.654	0.346	0.1900	5.4	109	37.2	47	N/A	554
660	0.664	0.336	0.1650	6.21	125	42.8	54.1	N/A	637
760	0.673	0.327	0.1430	7.17	144	49.5	62.5	N/A	736
870	0.681	0.319	0.1240	8,22	165	56.7	71.6	N/A	844
1000	0,690	0.310	0.1080	9,46	190	65.3	82.4	N/A	971
1150	0.696	0.304	0.0941	10.9	219	75	94.7	N/A	1120
1320	0.705	0,295	0.0817	12.5	252	86.4	109	N/A	1280
1520	0.712	0.288	0.0709	14.4	290	99.5	126	N/A	1480
1750	0.719	0.281	0.0617	16.6	333	114	144	N/A	1700
2020	0.726	0.274	0.0536	19.1	384	132	166	N/A	1960
2320	0.732	0.268	0.0466	22	442	152	191	N/A	2250
2670	0.738	0.262	0.0405	25.3	508	174	220	N/A	2590
3070	0.745	0.255	0.0352	29.1	585	201	253	N/A	2980
3530	0.750	0,250	0.0306	33.4	672	231	291	N/A	3430
4070	0,756	0.244	0.0266	38.5	774	266	335	N/A	3950
4690	0.762	0.238	0.0231	44.3	892	306	386	N/A	4550
5390	0.767	0,233	0.0201	51	1030	352	444	N/A	5230
6200	0.773	0.227	0.0174	58.7	1180	404	511	N/A	6020
7130	0.779	0,221	0.0152	67.5	1360	466	588	N/A	6930
8200	0.783	0.217	0.0132	77.6	1560	535	676	N/A	7960
9430	0.787	0.213	0.0115	89.3	1800	616	778	N/A	9170
10860	0.793	0.207	0.0100	103	2070	709	895	N/A	10500
12490	0.795	0.205	0.0087	118	2380	815	1030	N/A	12100
14390	0.799	0.201	0.0075	136	2740	939	1190	N/A	14000
16600	0.803	0.197	0.0065	157	3160	1080	1370	N/A	16100
19030	0.806	0.194	0.0057	180	3620	1240	1570	N/A	18500
21920	0.808	0.192	0.0049	207	4170	1430	1810	N/A	21300
25230	0.811	0.189	0.0043	239	4800	1650	2080	N/A	24500
29010	0.813	0.187	0.0037	275	5520	1890	2390	N/A	28200
33480	0.814	0.186	0.0032	317	6370	2190	2760	N/A	32500
38490	0.816	0.184	0.0028	364	7330	2510	3170	N/A	37300
44220	0.817	0.183	0.0024	419	8420	2890	3650	N/A	43000
50940	0.818	0.182	0.0021	482	9700	3330	4200	N/A	49500
58550	0.818	0,182	0.0019	554	11100	3820	4830	N/A	56900

COMPANY:

Talisman Energy Inc.

FILE:

52132-08-6055

WELL:

East Simpson #2

FORMATION:

Albian - Nanushuk

Sample:

East Simpson #2 (2405')

Ambient Condition Air Permeability, mD:

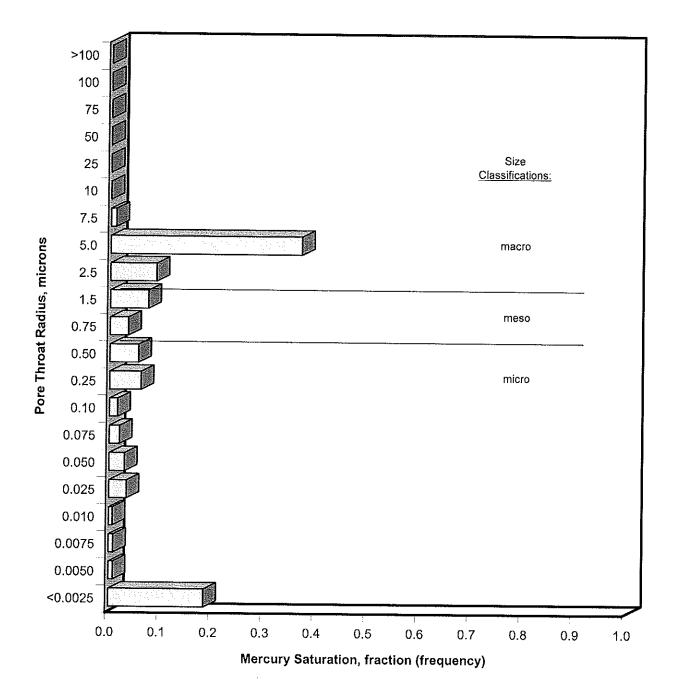
67.6

Depth, feet:

2405.0

Ambient Condition Porosity, fraction:

0.263



Median Pore Throat Radius, µm:

1.16

Hydrocarbon Density Gradient, psi/feet:

0.376

Water Density Gradient, psi/feet:

COMPANY:

Talisman Energy Inc.

FILE:

52132-08-6055

WELL:

East Simpson #2

FORMATION:

Albian - Nanushuk

Sample: Depth, feet: East Simpson #2 (2405')

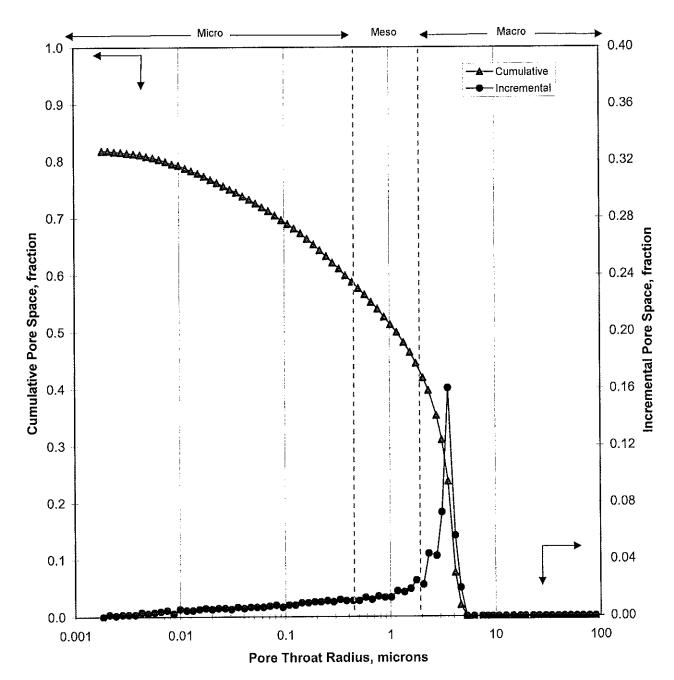
2405.0

Ambient Condition Air Permeability, mD:

67.6

Ambient Condition Porosity, fraction:

0.263



Median Pore Throat Radius, µm:

1.16 Hydrocarbon Density Gradient, psi/feet:

0.376

Water Density Gradient, psi/feet:

COMPANY:

Talisman Energy Inc.

FILE:

52132-08-6055

WELL:

East Simpson #2

FORMATION:

Albian - Nanushuk

Sample:

East Simpson #2 (2405')

Ambient Condition Air Permeability, mD:

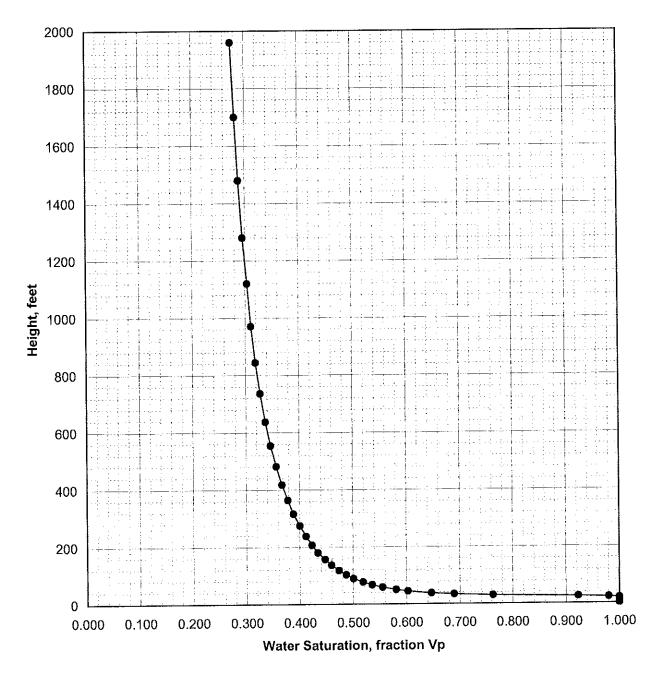
67.6

Depth, feet:

2405.0

Ambient Condition Porosity, fraction:

0.263



Median Pore Throat Radius, µm:

Hydrocarbon Density Gradient, psi/feet: 1.16

0.376

Water Density Gradient, psi/feet:

COMPANY:

Talisman Energy Inc.

FILE:

52132-08-6055

WELL:

East Simpson #2

FORMATION:

Albian - Nanushuk

Sample:

East Simpson #2 (2405')

Ambient Condition Air Permeability, mD:

67.6

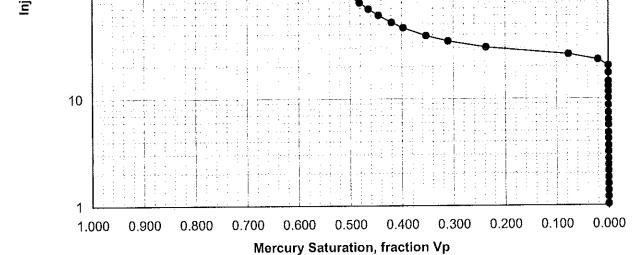
Depth, feet:

2405.0

0.263

Ambient Condition Porosity, fraction:

100000 10000 Injection Pressure, psia 1000



Median Pore Throat Radius, µm:

100

Hydrocarbon Density Gradient, psi/feet: 1.16

0.376

Water Density Gradient, psi/feet:

0.437

Company:

Talisman Energy Inc.

East Simpson #2 (6064')

Well: East Simpson #2

Depth, feet:

6064.0

Field: Formation: N/A

Air Permeability, mD:

0.77

Country:

Albian - Torok Alaska Porosity, fraction: File Number:

Sample Number:

0.145 52132-08-6055

1-1-11	T M	4 0 14	n	1	^	ramaiana ta O	thar	Eath Ha	ight foot
Injection	Mercury	1.0-Mercury	Pore	J		version to O y Fluid Syst			ight, feet ee Water
Pressure,	Saturation,	Saturation,	Radius,		5		-		. 1
psia	fraction	fraction	microns	Function	G-W	G-O	O-W	G-W	O-W
0.80	0.000	1.000	136	0.00108	0.152	0.052	0.066	N/A	0.73
0.80	0.000	1.000	120.0	0.00108	0.132	0.052	0.074	N/A	0.82
	0.000	1.000	105.0	0.00122	0.196	0.067	0.085	N/A	0.94
1.03	0.000	1.000	89,8	0.0014	0.190	0.007	0.000	N/A	1.10
1.20			78.5	0.00183	0.229	0.079	0.099	N/A	1.26
1.38	0.000	1.000			0.202	0.104	0.114	N/A	1.46
1.6	0.000	1.000	67.8	0.00217		0.104	0.132	N/A	1.40
1.8	0.000	1.000	59.2	0.00248	0.348		0.172	N/A	1.90
2.1	0.000	1,000	51.8	0.00284	0.398	0,136			2.2
2.4	0,000	1.000	44.90	0.00327	0,458	0.157	0.198	N/A	
2.8	0.000	1.000	39.20	0.00374	0.525	0.180	0.23	N/A	2.5
3.2	0.000	1.000	33,90	0.00433	0.607	0.208	0.26	N/A	2.9
3.6	0.000	1.000	29.80	0.00492	0.69	0.237	0.30	N/A	3.3
4.2	0.000	1.000	25.80	0.00569	0.798	0.274	0.35	N/A	3,8
4.8	0,000	1.000	22.70	0.00646	0.906	0.31	0.39	N/A	4.3
5,6	0.000	1.000	19.20	0.00766	1.07	0.368	0.47	N/A	5.1
6.3	0.000	1.000	17.10	0.00861	1.21	0.414	0.52	N/A	5.8
7.3	0.000	1.000	14.70	0.00997	1.40	0.479	0.61	N/A	6.7
8.7	0.000	1.000	12.50	0.0118	1.65	0.565	0.71	N/A	7.9
10.1	0.000	1.000	10.70	0.0137	1.9	0.658	0.83	N/A	9.2
11.5	0.000	1.000	9.38	0.0157	2.2	0.753	0.95	N/A	10,5
13.0	0.000	1.000	8.33	0.0176	2.5	0.847	1.07	N/A	11.8
14.4	0.000	1.000	7.500	0.0196	2.7	0.941	1.19	N/A	13.1
17.4	0.000	1.000	6.220	0.0236	3.3	1.14	1.4	N/A	15.8
20.3	0.000	1.000	5.330	0.0275	3.9	1.3	1.7	N/A	18.4
23,2	0.000	1.000	4.660	0.0315	4.4	1.5	1.9	N/A	21.1
26.1	0.000	1.000	4.150	0.0354	5,0	1.7	2.2	N/A	23.7
30.3	0.000	1.000	3.560	0.0412	5.8	2.0	2.5	N/A	27.6
34.7	0.000	1.000	3.110	0.0472	6.61	2.3	2.9	N/A	31.6
39.0	0.000	1.000	2.770	0.053	7.43	2.6	3.2	N/A	35.5
46.4	0.000	1.000	2.330	0.063	8.83	3.0	3.8	N/A	42.2
52.1	0.000	1.000	2.0700	0.0708	9,92	3.4	4.3	N/A	47.5
60.8	0.000	1.000	1.7800	0.0825	11.6	3.97	5.01	N/A	55.3
69.4	0.000	1.000	1.5600	0.0943	13.2	4.53	5.72	N/A	63.1
79.6	0.000	1.000	1.3600	0.108	15.1	5.19	6.56	N/A	72.4
92.5	0.000	1.000	1.1700	0.126	17.6	6.04	7.63	N/A	84.2
110	0.000	1,000	1.0300	0.143	20.1	6.88	8.69	N/A	95.9
120	0.020	0.980	0.8910	0.165	23.1	7.92	10	N/A	110.0
140	0.091	0.909	0.7720	0.19	26.7	9.15	11.6	N/A	128.0
160	0.255	0.745	0.6680	0.22	30.8	10.6	13.3	N/A	147.0
190	0.333	0.667	0.5800	0.253	35,5	12.2	15.4	N/A	170.0
210	0.379	0.621	0.5060	0.29	40.7	14	17.6	N/A	194.0
250	0.379	0.521	0.4410	0.333	46.7	16	20.2	N/A	223
200	0,410	0,000	0.4410	0.333	40.1	10	20.2		- ZZU

Company:

Talisman Energy Inc.

Sample Number:

East Simpson #2 (6064')

Well:

East Simpson #2

Depth, feet:

6064.0

Field:

N/A

Formation:

Albian - Torok

Air Permeability, mD: Porosity, fraction:

0.77 0.145

Country:

Alaska

File Number:

52132-08-6055

Injection	Mercury	1.0-Mercury	Pore			nversion to C			ight, feet
Pressure,	Saturation,	Saturation,	Radius,	J	į.	ry Fluid Syst	. 1		ee Water
psia	fraction	fraction	microns	Function	G-W	G-O	O-W	G-W	O-W
280	0.446	0,554	0.3810	0.385	54	18.5	23.4	N/A	258
330	0.472	0.528	0.3320	0.442	61.9	21.2	26.8	N/A	296
370	0.497	0,503	0.2890	0.508	71.3	24.4	30.9	N/A	341
430	0.520	0.480	0.2510	0.584	81.9	28.1	35.5	N/A	392
500	0.542	0,458	0,2180	0.673	94.4	32.4	40.9	N/A	452
570	0.564	0.436	0.1890	0.776	109	37.3	47.1	N/A	520
660	0.588	0.412	0.1650	0.891	125	42.8	54.1	N/A	597
760	0.610	0.390	0.1430	1.03	144	49.3	62.2	N/A	687
870	0.632	0.368	0.1240	1.18	166	56.8	71.7	N/A	792
1000	0.649	0.351	0,1080	1.36	190	65.2	82.4	N/A	910
1150	0.670	0.330	0.0941	1.56	219	75	94.8	N/A	1050
1320	0.687	0.313	0.0817	1.8	252	86.4	109	N/A	1200
1520	0.706	0.294	0.0709	2.07	290	99.5	126	N/A	1390
1750	0.722	0.278	0.0616	2.38	334	114	145	N/A	1600
2020	0.736	0.264	0.0536	2.74	384	132	166	N/A	1830
2320	0.750	0.250	0.0466	3.15	441	151	191	N/A	2110
2670	0.764	0.236	0.0405	3.62	508	174	220	N/A	2430
3070	0.778	0.222	0.0352	4.17	585	200	253	N/A	2790
3540	0.792	0.208	0.0306	4.81	674	231	292	N/A	3220
4070	0.805	0.195	0.0266	5.52	774	265	335	N/A	3700
4680	0.817	0.183	0.0231	6.35	891	305	386	N/A	4260
5390	0.830	0.170	0.0201	7.31	1030	352	444	N/A	4900
6200	0.841	0.159	0.0174	8.42	1180	405	511	N/A	5640
7130	0.852	0.148	0.0152	9.68	1360	465	588	N/A	6490
8220	0.861	0.139	0.0132	11.2	1560	536	677	N/A	7470
9430	0.869	0.131	0.0115	12.8	1800	616	777	N/A	8580
10870	0.877	0.123	0.0100	14.8	2070	709	896	N/A	9890
12490	0.885	0.115	0.0087	17	2380	815	1030	N/A	11400
14380	0.890	0.110	0.0075	19.5	2740	939	1190	N/A	13100
16590	0.896	0.104	0.0065	22,5	3160	1080	1370	N/A	15100
19050	0.901	0.099	0.0057	25.9	3630	1240	1570	N/A	17300
21920	0.904	0.096	0.0049	29.8	4170	1430	1810	N/A	20000
25190	0.907	0.093	0.0043	34.2	4800	1640	2080	N/A	23000
29000	0.910	0.090	0.0037	39.4	5520	1890	2390	N/A	26400
33470	0.912	0.088	0.0032	45.5	6370	2180	2760	N/A	30500
38460	0.913	0.087	0.0028	52.2	7320	2510	3170	N/A	35000
44190	0.915	0.085	0.0025	60	8410	2880	3640	N/A	40200
50900	0.915	0.085	0.0021	69.1	9690	3320	4200	N/A	46400
58460	0.915	0.085	0.0019	79.4	11100	3820	4820	N/A	53200

COMPANY:

Talisman Energy Inc.

FILE:

52132-08-6055

WELL:

East Simpson #2

FORMATION:

Albian - Torok

Sample:

East Simpson #2 (6064')

Ambient Condition Air Permeability, mD:

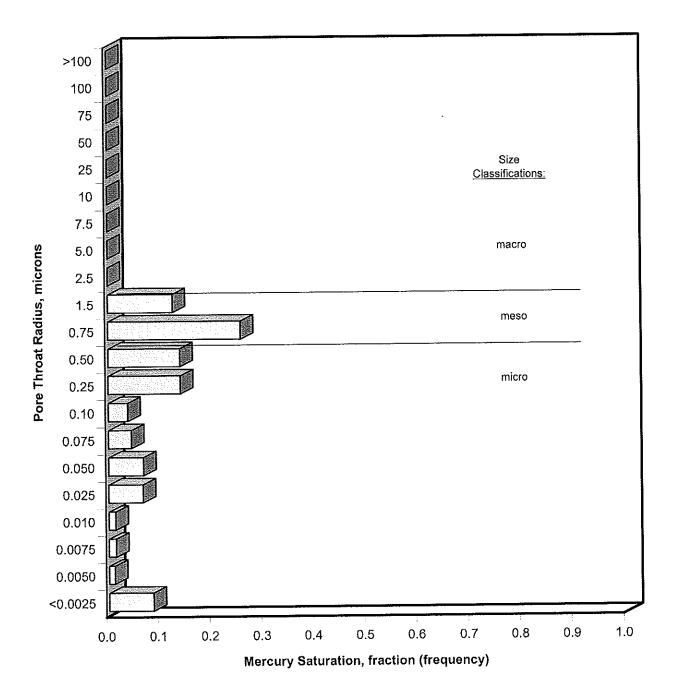
0.77

Depth, feet:

6064.0

Ambient Condition Porosity, fraction:

0.145



Median Pore Throat Radius, µm:

0.284

Hydrocarbon Density Gradient, psi/feet:

0.365

Water Density Gradient, psi/feet:

COMPANY:

Talisman Energy Inc.

FILE:

52132-08-6055

WELL:

East Simpson #2

FORMATION:

Albian - Torok

Sample:

East Simpson #2 (6064')

Ambient Condition Air Permeability, mD:

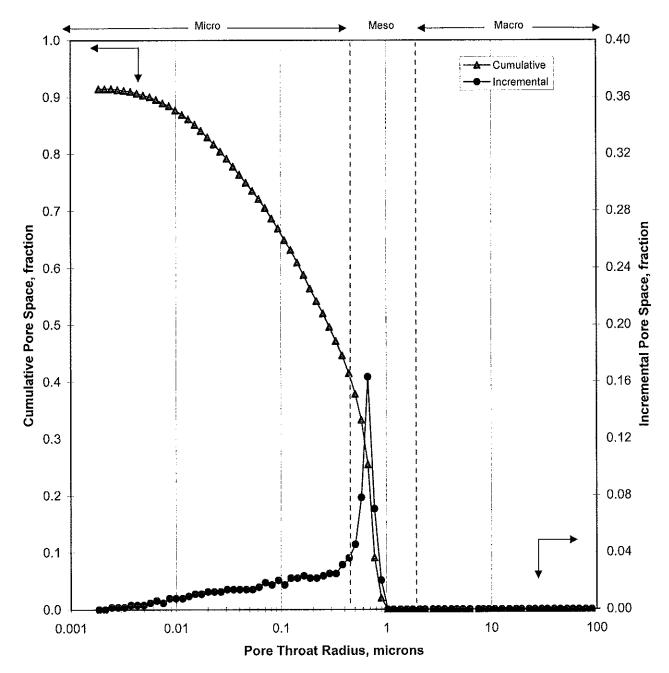
0.77

Depth, feet:

6064.0

0.145

Ambient Condition Porosity, fraction:



Median Pore Throat Radius, µm:

0.284

Hydrocarbon Density Gradient, psi/feet:

0.365

Water Density Gradient, psi/feet:

COMPANY:

Talisman Energy Inc.

FILE:

52132-08-6055

WELL:

East Simpson #2

FORMATION:

Albian - Torok

Sample:

East Simpson #2 (6064')

Ambient Condition Air Permeability, mD:

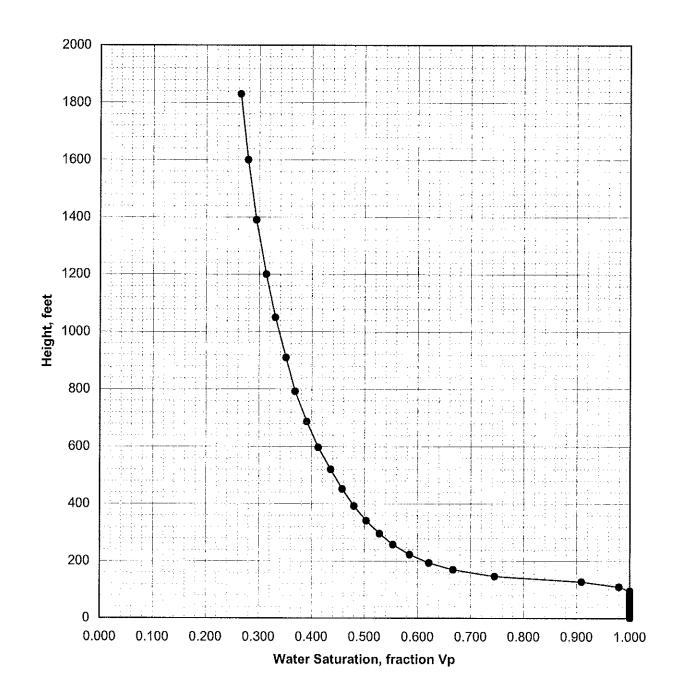
Depth, feet:

0.77

6064.0

Ambient Condition Porosity, fraction:

0.145



Median Pore Throat Radius, µm:

0.284

Hydrocarbon Density Gradient, psi/feet:

0.365

Water Density Gradient, psi/feet:

COMPANY:

Talisman Energy Inc.

FILE:

52132-08-6055

WELL:

East Simpson #2

FORMATION:

Albian - Torok

Sample:

East Simpson #2 (6064')

Ambient Condition Air Permeability, mD:

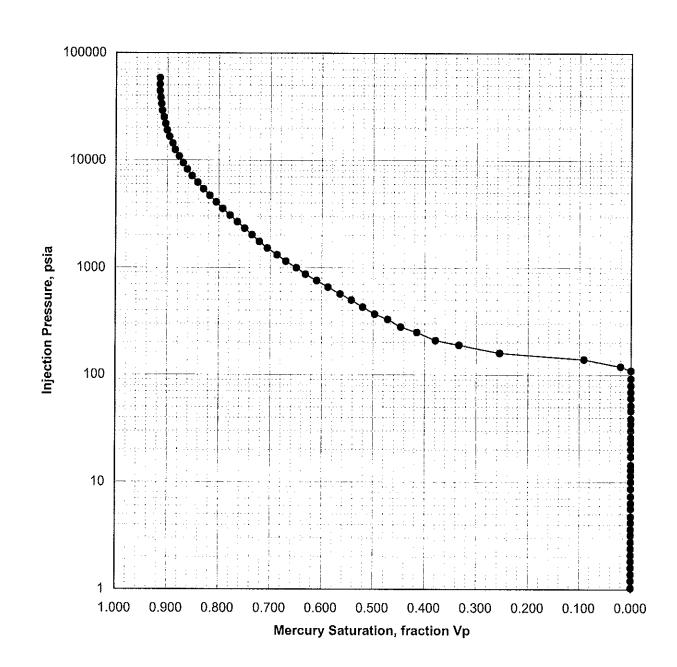
0.77

Depth, feet:

6064.0

Ambient Condition Porosity, fraction:

0.145



Median Pore Throat Radius, µm:

0.284

Hydrocarbon Density Gradient, psi/feet:

0.365

Water Density Gradient, psi/feet:

0.430

Company:

Talisman Energy Inc.

East Simpson #2

Sample Number:

East Simpson #2 (6066.5')

Well:

Depth, feet:

6066.5

Field:

N/A

Air Permeability, mD:

2.78

Formation:

Albian - Torok

Porosity, fraction:

0.137

Country:

Alaska

File Number:

52132-08-6055

Injection	Мегсигу	1.0-Mercury	Pore		Con	version to O	ther	Est'd He	eight, feet
Pressure,	Saturation,	Saturation,	Radius,	J		y Fluid Syst			ree Water
psia	fraction	fraction	microns	Function	G-W	G-O	o-W	G-W	O-W
				• • • • • • • • • • • • • • • • • • • •					
0.80	0.000	1.000	136	0.00212	0.152	0.052	0.066	N/A	0.73
1.03	0.000	1.000	105.0	0.00273	0.196	0.067	0.085	N/A	0.94
1.20	0.000	1.000	89,8	0.0032	0.229	0.079	0.099	N/A	1.09
1.38	0.000	1.000	78.5	0.00366	0,262	0.090	0.114	N/A	1.26
1.60	0.000	1.000	67.8	0.00424	0.304	0.104	0.132	N/A	1.46
1.8	0.000	1.000	59.2	0.00485	0,348	0.119	0.151	N/A	1.67
2.1	0.000	1.000	51.4	0.00559	0.40	0.137	0.173	N/A	1.91
2.4	0.000	1.000	45.2	0.00636	0.456	0.156	0.197	N/A	2.17
2.7	0.000	1.000	39.40	0.00728	0.522	0.179	0.226	N/A	2.5
3.2	0.000	1.000	34.00	0.00844	0.605	0.207	0.26	N/A	2.9
3.6	0.000	1.000	29.90	0.00959	0.687	0.236	0.30	N/A	3.3
4.2	0.000	1.000	25.80	0.0111	0,798	0.274	0.35	N/A	3,8
4.8	0.000	1.000	22.70	0.0126	0.906	0.31	0.39	N/A	4.3
5,6	0.000	1.000	19.20	0.0149	1.07	0.367	0.46	N/A	5,1
6.3	0.000	1.000	17.10	0.0168	1.21	0.414	0.52	N/A	5.8
7.4	0.000	1.000	14.70	0.0195	1.40	0,48	0.61	N/A	6.7
8.6	0,000	1.000	12.50	0.023	1,65	0.564	0.71	N/A	7.9
10.1	0.000	1.000	10.70	0.0268	1.92	0.658	0,83	N/A	9,2
11.5	0.000	1.000	9.38	0.0306	2.2	0.753	0.95	N/A	10.5
13.0	0.000	1.000	8.35	0.0344	2.5	0.845	1.07	N/A	11.8
14.4	0.000	1.000	7.51	0.0383	2.7	0.94	1.19	N/A	13,1
17.3	0.000	1.000	6.240	0.046	3.3	1.13	1.43	N/A	15.8
20.3	0.000	1.000	5.330	0.0539	3.9	1,32	1.7	N/A	18.4
23.2	0.000	1.000	4.670	0.0615	4.4	1.5	1.9	N/A	21.1
26.1	0.000	1.000	4.140	0.0693	5.0	1.7	2.2	N/A	23,7
30.7	0.000	1.000	3.520	0.0816	5,9	2.0	2.5	N/A	27.9
35.2	0.000	1.000	3.070	0,0935	6.7	2.3	2.9	N/A	32.0
39.7	0.000	1.000	2.730	0.105	7.55	2.6	3.3	N/A	36.1
47.0	0.000	1.000	2.300	0.125	8,95	3.1	3.9	N/A	42.8
52.8	0.000	1.000	2.050	0.14	10.1	3.5	4.4	N/A	48.0
61.5	0.000	1.000	1.7600	0.163	11.7	4.0	5.07	N/A	55.9
70.2	0.000	1.000	1.5400	0.186	13.4	4.58	5.79	N/A	63.9
80.4	0.000	1.000	1.3400	0.214	15.3	5.25	6.63	N/A	73.1
93,3	0.000	1.000	1.1600	0.248	17.8	6.09	7.69	N/A	84.8
106.4	0.000	1.000	1.0200	0.283	20.2	6.94	8.77	N/A	96.8
120	0.000	1.000	0.8840	0.325	23,3	7.98	10.1	N/A	111.0
140	0.024	0.976	0.7670	0.374	26.8	9,2	11.6	N/A	128.0
160	0.082	0.918	0.6660	0.431	30.9	10.6	13.4	N/A	148.0
190	0.185	0.815	0.5800	0.495	35.5	12.2	15.4	N/A	170.0
210	0.277	0.723	0.5050	0.568	40.7	14	17.6	N/A	194.0
250	0.326	0.674	0.4410	0,652	46.7	16	20.2	N/A	223.0
280	0,365	0.635	0.3820	0.752	53.9	18,5	23.3	N/A	257

Company:

Talisman Energy Inc.

Sample Number:

East Simpson #2 (6066.5')

Well:

East Simpson #2

Depth, feet:

Field:

N/A

Air Permeability, mD:

6066.5 2.78

Formation:

Albian - Torok

Porosity, fraction:

0.137

Country:

Alaska

File Number:

52132-08-6055

Injection	Mercury	1.0-Mercury	Роге			version to O		Est'd He	
Pressure,	Saturation,	Saturation,	Radius,	J	Laborator	y Fluid Syste	ems, psia	Above Fr	. 1
psia	fraction	fraction	microns	Function	G-W	G-O	O-W	G-W	O-W
330	0.399	0.601	0.3330	0,863	61.9	21.2	26.8	N/A	296
370	0.430	0.570	0.2890	0.995	71.3	24.4	30.9	N/A	341
430	0.459	0.541	0.2510	1.14	82	28.1	35,5	N/A	392
500	0.486	0.514	0.2180	1.32	94.3	32.3	40.8	N/A	450
570	0.511	0.489	0.1900	1.51	108	37.2	47	N/A	519
660	0.533	0.467	0.1650	1.74	125	42.8	54	N/A	596
760	0.557	0,443	0.1430	2.01	144	49.4	62.4	N/A	688
870	0.578	0.422	0.1240	2,31	165	56.7	71.6	N/A	790
1000	0,599	0.401	0.1080	2.65	190	65.2	82.4	N/A	909
1150	0.617	0.383	0.0942	3,05	219	74.9	94.6	N/A	1040
1320	0.636	0.364	0.0817	3.51	252	86.3	109	N/A	1200
1520	0.654	0.346	0.0710	4.05	290	99.4	126	N/A	1390
1750	0.671	0.329	0.0618	4.65	333	114	144	N/A	1590
2020	0.686	0.314	0.0536	5.35	384	132	166	N/A	1830
2320	0.701	0.299	0.0466	6.17	442	152	191	N/A	2110
2670	0.716	0.284	0.0405	7.09	508	174	220	N/A	2430
3070	0.731	0.269	0.0352	8.16	585	201	253	N/A	2790
3530	0.747	0,253	0.0306	9.38	672	230	291	N/A	3210
4070	0.760	0.240	0.0266	10,8	774	265	335	N/A	3700
4680	0.775	0.225	0.0231	12.4	892	306	386	N/A	4260
5390	0.789	0.211	0.0201	14.3	1030	352	444	N/A	4900
6200	0,804	0.196	0.0174	16.5	1180	404	511	N/A	5640
7130	0.816	0.184	0.0152	18.9	1360	465	588	N/A	6490
8200	0.827	0.173	0.0132	21.8	1560	535	676	N/A	7460
9430	0.837	0.163	0.0115	25.1	1800	616	778	N/A	8580
10860	0.846	0.154	0.0100	28.8	2070	709	895	N/A	9870
12490	0.856	0.144	0.0087	33.2	2380	815	1030	N/A	11400
14390	0.863	0.137	0.0075	38.2	2740	939	1190	N/A	13100
16590	0,871	0.129	0.0065	44.1	3160	1080	1370	N/A	15100
19030	0.876	0.124	0.0057	50.5	3620	1240	1570	N/A	17300
21920	0.881	0.119	0.0049	58.2	4170	1430	1810	N/A	20000
25230	0.886	0.114	0.0043	67	4800	1650	2080	N/A	22900
29010	0,890	0.110	0.0037	77.1	5520	1890	2390	N/A	26400
33480	0.893	0,107	0.0032	88,9	6370	2190	2760	N/A	30400
38480	0.895	0.105	0.0028	102	7330	2510	3170	N/A	35000
44220	0.896	0.104	0.0024	117	8420	2890	3650	N/A	40300
50940	0.898	0.102	0.0021	135	9700	3330	4200	N/A	46300
58550	0.898	0.102	0.0019	155	11100	3820	4830	N/A	53300

COMPANY:

Talisman Energy Inc.

FILE:

52132-08-6055

WELL:

East Simpson #2

FORMATION:

Albian - Torok

Sample:

East Simpson #2 (6066.5')

Ambient Condition Air Permeability, mD:

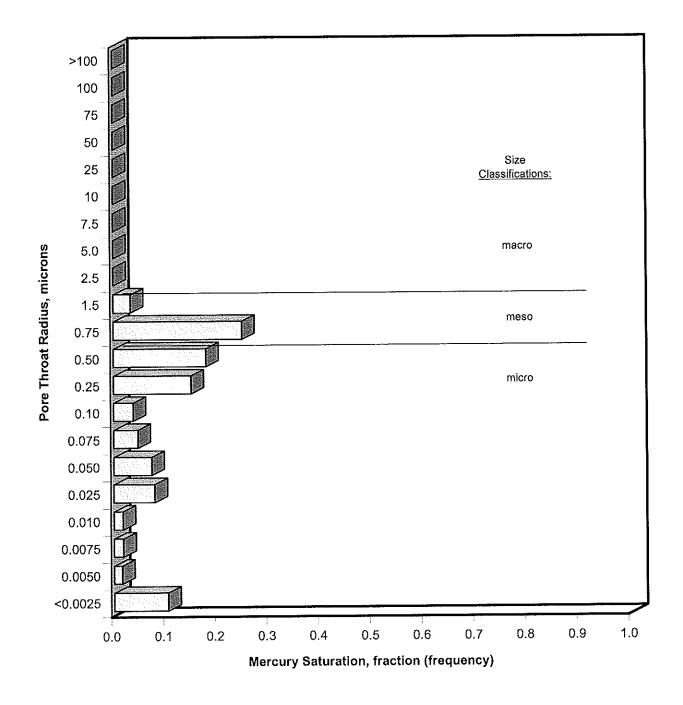
2.78

Depth, feet:

6066.5

Ambient Condition Porosity, fraction:

0.137



Median Pore Throat Radius, µm:

0.202

Hydrocarbon Density Gradient, psi/feet:

0.365

Water Density Gradient, psi/feet:

COMPANY:

Talisman Energy Inc.

FILE:

52132-08-6055

WELL:

East Simpson #2

FORMATION:

Albian - Torok

Sample:

East Simpson #2 (6066.5')

Ambient Condition Air Permeability, mD:

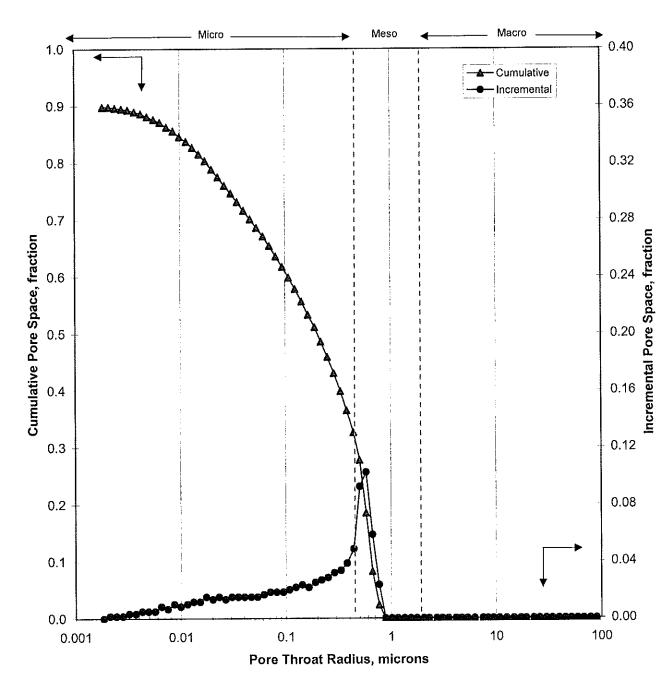
2.78

Depth, feet:

6066.5

Ambient Condition Porosity, fraction:

0.137



Median Pore Throat Radius, µm:

0.202

Hydrocarbon Density Gradient, psi/feet:

0.365

Water Density Gradient, psi/feet:

COMPANY:

Talisman Energy Inc.

FILE:

52132-08-6055

WELL:

East Simpson #2

FORMATION:

Albian - Torok

Sample:

East Simpson #2 (6066.5')

Ambient Condition Air Permeability, mD:

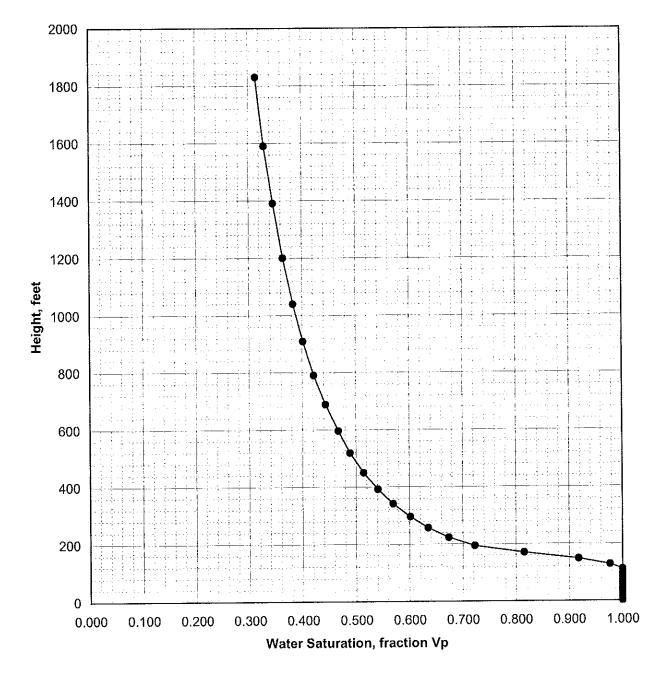
2.78

Depth, feet:

6066.5

Ambient Condition Porosity, fraction:

0.137



Median Pore Throat Radius, µm:

0.202

Hydrocarbon Density Gradient, psi/feet:

0.365

Water Density Gradient, psi/feet:

0.430

Advanced RgoloProperties

COMPANY:

Talisman Energy Inc.

FILE:

52132-08-6055

WELL:

East Simpson #2

FORMATION:

Albian - Torok

Sample: Depth, feet: East Simpson #2 (6066.5')

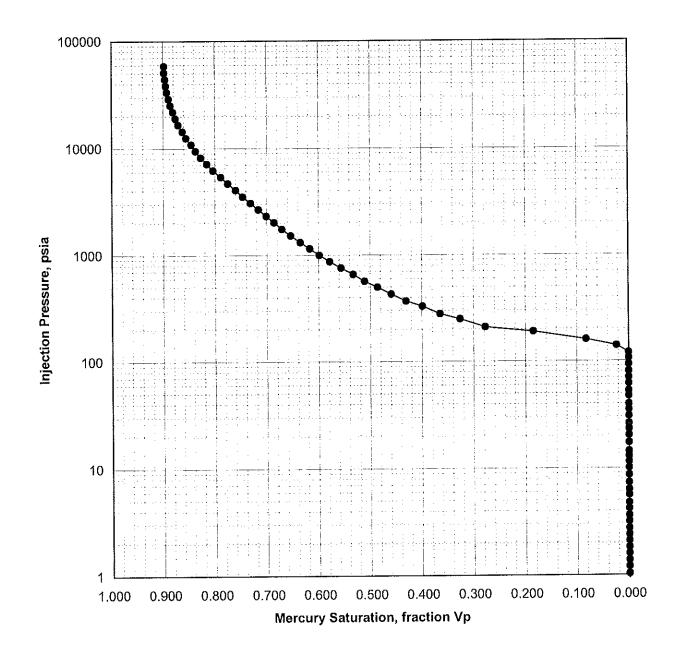
6066.5

Ambient Condition Air Permeability, mD:

2.78

Ambient Condition Porosity, fraction:

0.137



Median Pore Throat Radius, µm:

0.202

Hydrocarbon Density Gradient, psi/feet:

0.365

Water Density Gradient, psi/feet:

0.430

Company:

Talisman Energy Inc.

Sample Number:

East Simpson #2 (6070')

Well:

East Simpson #2

Depth, feet:

6070.0

Field:

N/A

0.90

Formation:

Air Permeability, mD:

0.137

Country:

Albian - Torok

Alaska

Porosity, fraction: File Number:

52132-08-6055

Injection	Mercury	1.0-Mercury	Pore	<u> </u>	Conversion to Other Est'd Height, J Laboratory Fluid Systems, psia Above Free W				
Pressure,	Saturation,	Saturation,	Radius,	J	Laborator	y Fluid Syste	ems, psia	Above F	ree Water
psia	fraction	fraction	microns	Function	G-W	G-O	O-W	G-W	O-W
0.80	0.000	1.000	136	0.0012	0.152	0.052	0.066	N/A	0.73
0.90	0.000	1.000	120.0	0.00136	0.171	0.059	0.074	N/A	0.82
1.03	0.000	1.000	105.0	0.00156	0.196	0.067	0.085	N/A	0.94
1.20	0.000	1.000	89.8	0.00182	0.229	0.079	0.099	N/A	1.09
1.38	0.000	1.000	78.5	0.00208	0.262	0,090	0.114	N/A	1.26
1.6	0.000	1.000	67.8	0.00241	0.304	0.104	0.132	N/A	1.46
1.8	0.000	1.000	59.2	0.00276	0.348	0.119	0.151	N/A	1.67
2.1	0.000	1.000	51.8	0.00315	0.398	0.136	0.172	N/A	1,90
2.4	0.000	1.000	44.90	0.00364	0.458	0.157	0.198	N/A	2.2
2.8	0.000	1.000	39.20	0.00416	0.525	0.180	0.23	N/A	2,5
3.2	0.000	1.000	33.90	0.00482	0.607	0.208	0.26	N/A	2.9
3.6	0.000	1.000	29,80	0.00548	0.69	0.237	0.30	N/A	3.3
4.2	0.000	1.000	25.80	0.00633	0.798	0.274	0.35	N/A	3,8
4.8	0.000	1.000	22.70	0.00718	0,906	0.31	0.39	N/A	4.3
5.6	0.000	1.000	19.20	0.00852	1.07	0.368	0.47	N/A	5,1
6.3	0.000	1.000	17.10	0.00957	1.21	0.414	0.52	N/A	5.8
7.3	0,000	1.000	14.70	0.0111	1.40	0.479	0.61	N/A	6.7
8.7	0.000	1.000	12.50	0.0131	1.65	0.565	0.71	N/A	7.9
10.1	0.000	1,000	10.70	0.0152	1.9	0.658	0,83	N/A	9.2
11.5	0.000	1.000	9.38	0.0174	2.2	0.753	0.95	N/A	10.5
13.0	0.000	1.000	8.33	0.0196	2.5	0.847	1.07	N/A	11.8
14.4	0.000	1.000	7,500	0.0218	2.7	0.941	1.19	N/A	13.1
17.4	0.000	1.000	6.220	0.0263	3.3	1.14	1.4	N/A	15.8
20,3	0.000	1.000	5,330	0.0306	3.9	1.3	1.7	N/A	18.4
23.2	0.000	1.000	4.660	0.035	4.4	1.5	1.9	N/A	21.1
26.1	0.000	1.000	4.140	0.0394	5.0	1.7	2.2	N/A	23.7
30.4	0.000	1.000	3.560	0.0459	5.8	2.0	2.5	N/A	27.6
34.8	0.000	1.000	3.110	0.0525	6.62	2.3	2.9	N/A	31.7
39.1	0.000	1.000	2.770	0.059	7.44	2.6	3.2	N/A	35,5
46.4	0.000	1.000	2.330	0.0701	8.84	3.0	3.8	N/A	42.3
52.2	0.000	1,000	2.0700	0.0788	9,93	3.4	4.3	N/A	47.4
60.8	0.000	1.000	1.7800	0.0918	11.6	3.97	5.01	N/A	55.3
69.5	0.000	1,000	1.5600	0.105	13.2	4.53	5.73	N/A	63.2
79.6	0.000	1.000	1.3600	0.12	15.2	5.2	6.56	N/A	72.4
92.5	0.000	1.000	1.1700	0.14	17.6	6.04	7.63	N/A	84.2
110	0.030	0.970	1.0300	0.159	20.1	6.88	8.69	N/A	95.9
120	0,145	0.855	0.8930	0,183	23.1	7.91	9.98	N/A	110.0
140	0.283	0.717	0.7730	0.211	26.6	9.13	11.5	N/A	127.0
160	0.343	0,657	0.6680	0.244	30.8	10.6	13.3	N/A	147.0
190	0.387	0.613	0.5800	0.282	35.5	12.2	15.4	N/A	170.0
210	0.422	0.578	0.5050	0.323	40.7	14	17.6	N/A	194.0
250	0.453	0.547	0.4400	0,371	46.8	16	20.2	N/A	223
-34 +								O 1 -4	oratories

Company:

Talisman Energy Inc.

Sample Number:

East Simpson #2 (6070')

Well:

East Simpson #2

Depth, feet:

Eddt Olimpoon #2 (0010

Field:

. N/A Air Permeability, mD:

6070.0 0.90

Formation:

Albian - Torok

orok

Porosity, fraction: File Number:

0.137

Country:

Alaska Fi

52132-08-6055

Injection	Mercury	1.0-Mercury	Pore	_		version to O			ight, feet
Pressure,	Saturation,	Saturation,	Radius,	J		y Fluid Syst			ee Water
psia	fraction	fraction	microns	Function	G-W	G-O	O-W	G-W	O-W
			0.0010	0.400	F 4 4	40 E	29.4	NI/A	258
280	0.485	0.515	0.3810	0.429	54.1	18.5	23.4	N/A	296
330	0,513	0.487	0.3320	0.492	62	21.3	26.8	N/A	
370	0.540	0.460	0.2890	0.566	71.3	24.4	30,9	N/A	341
430	0.563	0.437	0.2510	0.65	82	28.1	35.5	N/A	392
500	0,588	0.412	0.2180	0.749	94.4	32.4	40.9	N/A	451
570	0.610	0.390	0.1890	0.863	109	37.3	47.1	N/A	520
660	0.632	0.368	0.1650	0.991	125	42.8	54.1	N/A	597
760	0.652	0.348	0,1430	1.14	144	49.3	62.3	N/A	687
870	0.672	0,328	0.1240	1.31	166	56.8	71.8	N/A	792
1000	0.688	0.312	0.1080	1,51	190	65.3	82,4	N/A	909
1150	0.705	0.295	0.0940	1.74	219	75.1	94.8	N/A	1050
1320	0.722	0.278	0.0817	2	252	86.4	109	N/A	1200
1530	0.737	0.263	0.0709	2,3	290	99.5	126	N/A	1390
1750	0.752	0.248	0.0616	2.65	334	115	145	N/A	1600
2020	0.765	0.235	0.0536	3.04	384	132	166	N/A	1830
2320	0.780	0.220	0.0466	3.5	442	151	191	N/A	2110
2670	0.793	0.207	0.0405	4.03	508	174	220	N/A	2430
3070	0.807	0.193	0.0352	4.64	585	200	253	N/A	2790
3540	0.820	0.180	0.0305	5.34	674	231	292	N/A	3220
4070	0.832	0.168	0.0266	6.14	774	265	335	N/A	3700
4680	0.843	0,157	0.0231	7.07	891	305	386	N/A	4260
5390	0.858	0.142	0.0201	8.14	1030	352	444	N/A	4900
6200	0.870	0.130	0.0174	9.36	1180	405	511	N/A	5640
7130	0.880	0.120	0.0152	10.8	1360	465	588	N/A	6490
8220	0.890	0.110	0.0132	12.4	1560	536	678	N/A	7480
9430	0.898	0,102	0.0115	14.2	1800	616	777	N/A	8570
10870	0.907	0.093	0.0100	16.4	2070	709	896	N/A	9880
12490	0.913	0.087	0.0087	18.9	2380	815	1030	N/A	11400
14380	0.920	0.080	0.0075	21.7	2740	939	1190	N/A	13100
16590	0.927	0.073	0.0065	25,1	3160	1080	1370	N/A	15100
19050	0.932	0.068	0.0057	28.8	3630	1240	1570	N/A	17300
21920	0.935	0.065	0.0049	33.1	4170	1430	1810	N/A	20000
25190	0.940	0.060	0.0043	38	4800	1640	2080	N/A	22900
29000	0.942	0.058	0.0037	43.8	5520	1890	2390	N/A	26400
33470	0.945	0.055	0.0032	50.5	6370	2180	2760	N/A	30400
38460	0,947	0.053	0,0028	58.1	7320	2510	3170	N/A	35000
44190	0.947	0.053	0.0025	66.7	8410	2880	3640	N/A	40200
50900	0.948	0.052	0.0021	76.9	9690	3320	4200	N/A	46300
58460	0,948	0.052	0.0019	88.3	11100	3820	4820	N/A	53200

COMPANY:

Talisman Energy Inc.

FILE:

52132-08-6055

WELL:

East Simpson #2

FORMATION:

Albian - Torok

Sample:

East Simpson #2 (6070')

Ambient Condition Air Permeability, mD:

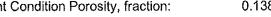
0.90

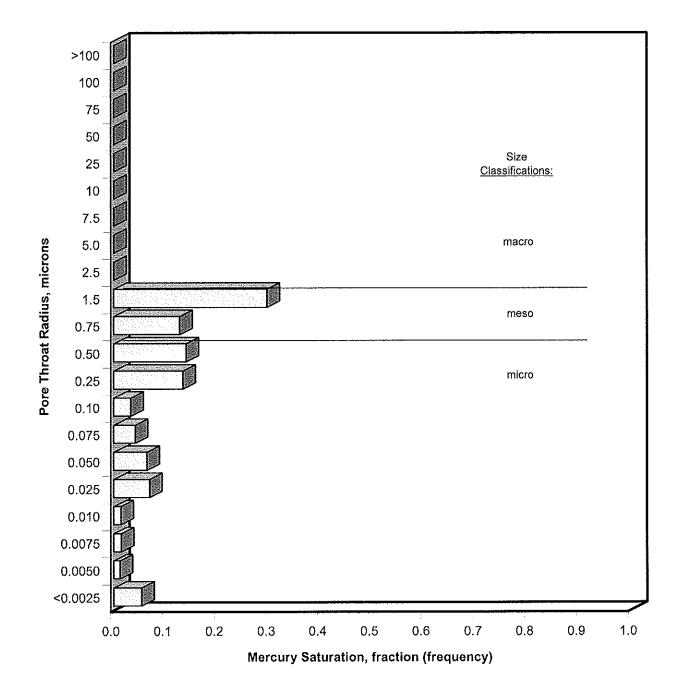
Depth, feet:

6070.0

Ambient Condition Porosity, fraction:

0.138





Median Pore Throat Radius, µm:

0.355

Hydrocarbon Density Gradient, psi/feet:

0.365

Water Density Gradient, psi/feet:

COMPANY:

Talisman Energy Inc.

FILE:

52132-08-6055

WELL:

East Simpson #2

FORMATION:

Albian - Torok

Sample:

East Simpson #2 (6070')

Ambient Condition Air Permeability, mD:

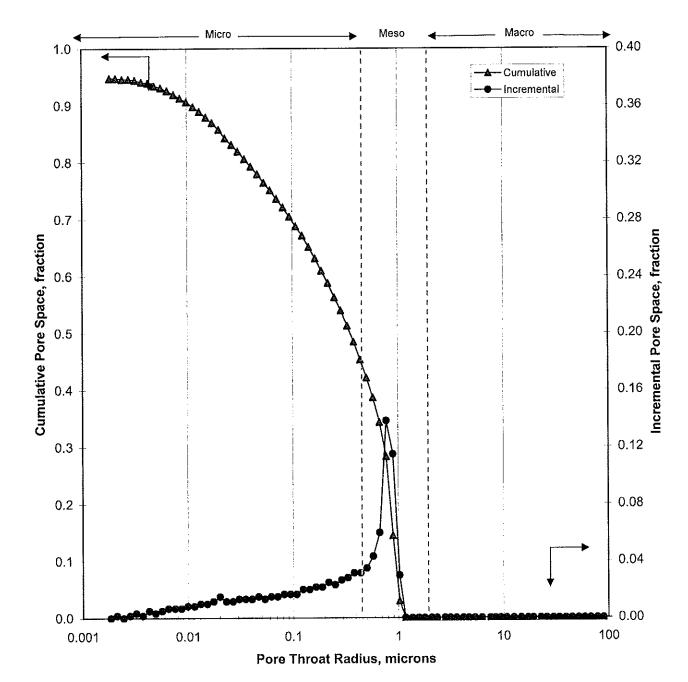
0.90

6070.0

Depth, feet:

Ambient Condition Porosity, fraction:

0.138



Median Pore Throat Radius, µm:

0.355

Hydrocarbon Density Gradient, psi/feet:

0.365

Water Density Gradient, psi/feet:

0.430

97 of 154

COMPANY:

Talisman Energy Inc.

FILE:

52132-08-6055

WELL:

East Simpson #2

FORMATION:

Albian - Torok

Sample:

East Simpson #2 (6070')

Ambient Condition Air Permeability, mD:

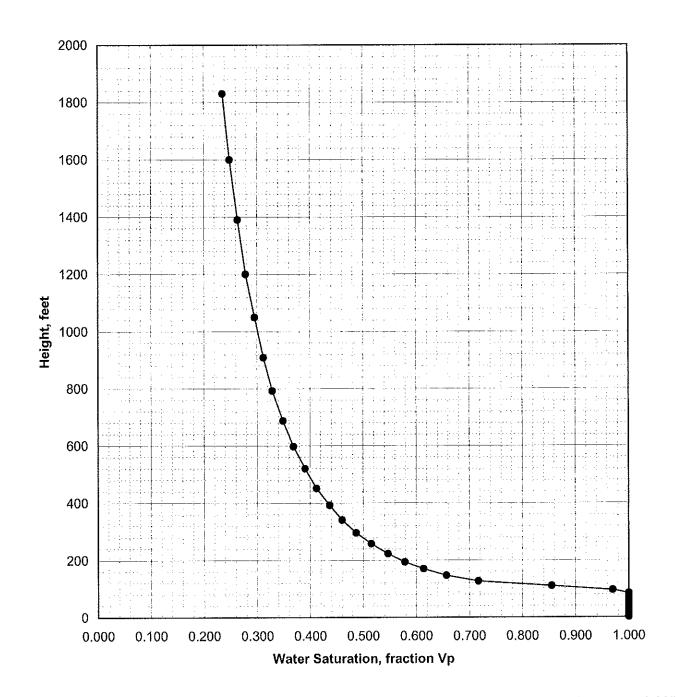
0.90

Depth, feet:

6070.0

Ambient Condition Porosity, fraction:

0.138



Median Pore Throat Radius, µm:

0.355

Hydrocarbon Density Gradient, psi/feet:

0.365

Water Density Gradient, psi/feet:

COMPANY:

Talisman Energy Inc.

FILE:

52132-08-6055

WELL:

East Simpson #2

FORMATION:

Albian - Torok

Sample:

East Simpson #2 (6070')

6070.0

Ambient Condition Air Permeability, mD:

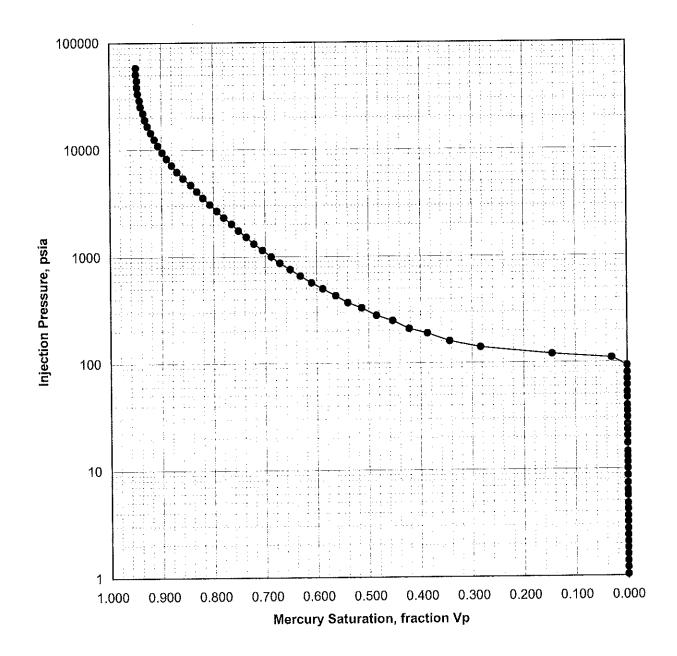
0.90

Depth, feet:

6070.0

Ambient Condition Porosity, fraction:

0.137



Median Pore Throat Radius, µm:

0.355

Hydrocarbon Density Gradient, psi/feet:

0.365

Water Density Gradient, psi/feet:

0.430

Company:

Talisman Energy Inc.

Sample Number:

East Simpson #2 (6073')

Well:

East Simpson #2

Depth, feet:

Field:

N/A

Air Permeability, mD: Porosity, fraction:

6073.0 44.8

Formation:

Albian - Torok

0.136

Country:

Alaska

File Number:

52132-08-6055

Injection	Mercury	1.0-Mercury	Pore			version to O			ight, feet
Pressure,	Saturation,	Saturation,	Radius,	J		y Fluid Syste			ee Water
psia	fraction	fraction	microns	Function	G-W	G-O	O-W	G-W	O-W
0.80	0.000	1.000	136	0.00853	0.152	0.052	0.066	N/A	0.73
0.90	0.000	1.000	120.0	0.00962	0.171	0.059	0.074	N/A	0.82
1.04	0.000	1.000	104.0	0.0112	0.199	0.068	0.086	N/A	0.95
1.20	0,000	1.000	89.8	0.0129	0.229	0.079	0,099	N/A	1.09
1.41	0.000	1.000	76.8	0.0151	0.268	0.092	0.116	N/A	1,28
1.6	0.000	1.000	67.8	0.0171	0.304	0.104	0.132	N/A	1.46
1.8	0.000	1.000	59,6	0.0194	0.345	0.118	0.149	N/A	1.64
2.1	0.000	1.000	51.4	0.0225	0.40	0.137	0.173	N/A	1.91
2.4	0.000	1,000	44.60	0.0259	0.461	0.158	0.200	N/A	2.2
2.8	0,000	1.000	39.00	0,0296	0.527	0.181	0,23	N/A	2,5
3.2	0.000	1,000	33.90	0.0341	0.607	0.208	0.26	N/A	2.9
3.6	0.000	1.000	29.80	0.0388	0.69	0.237	0.30	N/A	3,3
4.2	0.000	1.000	25.80	0.0448	0.798	0.274	0.35	N/A	3.8
4.8	0.000	1.000	22.70	0.0509	0.906	0.31	0.39	N/A	4.3
5.6	0.000	1.000	19.20	0.0602	1.07	0.367	0.46	N/A	5.1
6.4	0.000	1.000	17.00	0.0681	1.21	0.416	0.53	N/A	5,8
7.4	0.000	1.000	14.70	0.0787	1.40	0.48	0,61	N/A	6.7
8.6	0.000	1.000	12,50	0.0925	1,65	0.564	0.71	N/A	7.9
10.1	0.000	1.000	10.70	0.108	1.9	0.658	0.83	N/A	9,2
11.5	0,000	1.000	9,38	0.123	2.2	0.753	0.95	N/A	10.5
13.0	0.000	1.000	8.34	0.139	2,5	0.846	1.07	N/A	11.8
14.4	0,000	1.000	7.490	0,154	2.8	0.942	1.19	N/A	13.1
17.4	0.000	1.000	6,220	0.186	3.3	1.14	1.4	N/A	15.8
20.3	0.000	1,000	5,330	0.217	3.9	1.3	1.7	N/A	18.4
23.2	0,000	1.000	4,660	0.248	4.4	1,5	1.9	N/A	21.1
26.0	0.000	1,000	4.160	0.278	5.0	1.7	2.1	N/A	23.6
30.4	0.000	1.000	3.550	0.326	5.8	2,0	2.5	N/A	27.7
34.7	0.000	1,000	3.120	0.371	6.6	2.3	2.9	N/A	31.6
39.0	0,000	1.000	2,770	0.417	7.42	2.5	3.2	N/A	35.4
46,3	0.000	1.000	2.340	0.495	8.81	3.0	3.8	N/A	42.0
52.0	0.000	1.000	2.0800	0.556	9.9	3.4	4.29	N/A	47.3
60.8	0.000	1.000	1.7800	0.651	11.6	3.97	5,02	N/A	55,4
69.5	0.000	1.000	1.5600	0.744	13.2	4.54	5.73	N/A	63.2
79.5	0.000	1.000	1.3600	0.85	15.1	5.19	6.55	N/A	72.3
92.5	0.000	1.000	1.1700	0.99	17.6	6.04	7.63	N/A	84.2
110	0.000	1.000	1.0300	1.13	20.1	6,88	8.69	N/A	95.9
120	0.000	1.000	0.8910	1.3	23,1	7.92	10	N/A	110.0
140	0,000	1.000	0.7710	1.5	26.7	9,16	11.6	N/A	128.0
160	0.020	0.980	0.6690	1.73	30,8	10.6	13.3	N/A	147.0
190	0.086	0.914	0.5800	2	35,5	12.2	15.4	N/A	170.0
210	0.220	0.780	0.5050	2.29	40.7	14	17.6	N/A	194.0
250	0.305	0.700	0.4400	2.63	46.8	16.1	20.3	N/A	224
200	0.000	0,080	0,4400	۵.۷۷	70,0	10.1	20.0	14073	227

Company:

Talisman Energy Inc.

Sample Number:

East Simpson #2 (6073')

Well:

East Simpson #2

Depth, feet:

Field:

N/A

6073.0

Formation:

Air Permeability, mD:

44.8

Country:

Albian - Torok

Porosity, fraction:

0.136

Alaska

File Number:

52132-08-6055

Injection	Mercury	1.0-Mercury	Pore			version to O		Est'd Hei	
Pressure,	Saturation,	Saturation,	Radius,	J	Laborator	y Fluid Syste	ems, psia 📗	Above Fr	
psia	fraction	fraction	microns	Function	G-W	G-O	0-W	G-W	O-W
				<u></u> -		د		6174	050
280	0.362	0.638	0.3810	3.03	54	18.5	23.4	N/A	258
330	0.403	0.597	0.3330	3.48	61.9	21.2	26.8	N/A	296
370	0.440	0.560	0.2890	4	71.2	24.4	30.8	N/A	340
430	0.474	0.526	0.2500	4.62	82.2	28.2	35.6	N/A	393
500	0.504	0.496	0.2180	5,31	94.4	32.4	40.9	N/A	451
570	0.531	0.469	0.1890	6.11	109	37.3	47.1	N/A	520
660	0.557	0.443	0.1650	7.02	125	42.8	54.1	N/A	597
760	0.582	0.418	0.1430	8.12	144	49.5	62.5	N/A	690
870	0.606	0.394	0.1240	9.3	165	56.7	71.6	N/A	790
1000	0.628	0.372	0.1080	10.7	190	65.2	82.4	N/A	909
1150	0.650	0.350	0.0941	12.3	219	75	94.7	N/A	1040
1320	0.674	0.326	0.0817	14.2	252	86.3	109	N/A	1200
1520	0.692	0.308	0.0710	16.3	290	99.4	126	N/A	1390
1750	0.708	0.292	0.0617	18.7	334	114	144	N/A	1590
2020	0.724	0.276	0.0536	21.6	384	132	166	N/A	1830
2320	0.740	0.260	0.0466	24.8	441	151	191	N/A	2110
2670	0.755	0.245	0.0405	28.6	508	174	220	N/A	2430
3070	0.772	0,228	0.0352	32.8	584	200	253	N/A	2790
3530	0.787	0.213	0.0306	37.8	673	231	291	N/A	3210
4070	0.802	0.198	0.0266	43,5	774	265	335	N/A	3700
4680	0.816	0.184	0.0231	50.1	892	306	386	N/A	4260
5380	0.831	0.169	0.0201	57.6	1020	351	444	N/A	4900
6190	0.846	0.154	0.0175	66.3	1180	404	510	N/A	5630
7140	0.860	0.140	0.0151	76.4	1360	466	589	N/A	6500
8200	0.872	0.128	0.0132	87.8	1560	536	676	N/A	7460
9430	0.884	0.116	0.0115	101	1800	616	778	N/A	8580
10860	0.894	0.106	0.0100	116	2070	709	895	N/A	9870
12500	0.904	0.096	0.0087	134	2380	816	1030	N/A	11400
14370	0.912	0.088	0.0075	154	2740	938	1180	N/A	13000
16570	0.922	0.078	0.0065	177	3160	1080	1370	N/A	15100
19030	0.929	0.071	0.0057	204	3620	1240	1570	N/A	17300
21900	0.936	0.064	0.0049	234	4170	1430	1810	N/A	20000
25190	0.941	0.059	0.0043	270	4800	1640	2080	N/A	22900
29010	0.944	0.056	0.0037	310	5520	1890	2390	N/A	26400
33410	0.948	0.052	0.0032	358	6360	2180	2750	N/A	30300
38390	0.951	0.049	0.0028	411	7310	2510	3160	N/A	34900
44190	0.953	0.047	0.0025	473	8410	2880	3640	N/A	40200
50810	0.955	0.045	0.0021	544	9670	3320	4190	N/A	46200
58480	0.956	0.044	0.0019	626	11100	3820	4820	N/A	53200

COMPANY:

Talisman Energy Inc.

FILE:

52132-08-6055

WELL:

East Simpson #2

FORMATION:

Albian - Torok

Sample:

East Simpson #2 (6073')

Ambient Condition Air Permeability, mD:

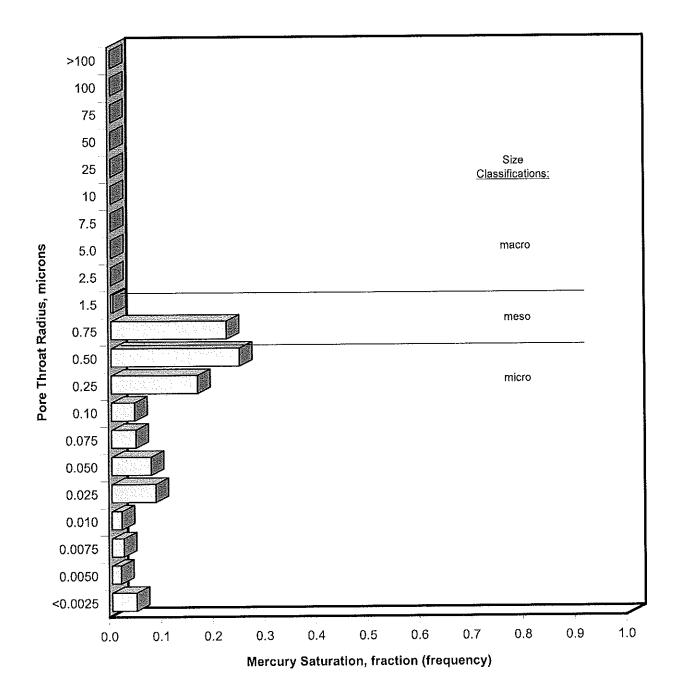
44.8

Depth, feet:

6073.0

Ambient Condition Porosity, fraction:

0.136



Median Pore Throat Radius, µm:

0.223

Hydrocarbon Density Gradient, psi/feet:

0.365

Water Density Gradient, psi/feet:

COMPANY:

Talisman Energy Inc.

FILE:

52132-08-6055

WELL:

East Simpson #2

FORMATION:

Albian - Torok

Sample:

East Simpson #2 (6073')

Ambient Condition Air Permeability, mD:

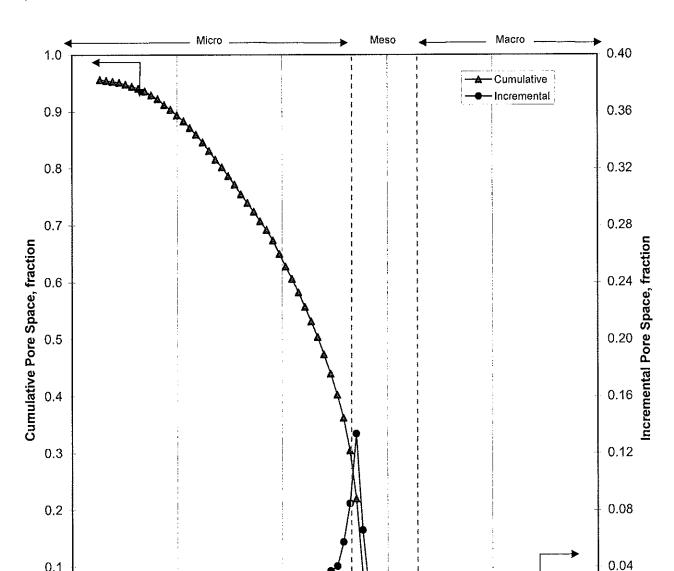
44.8

Depth, feet:

6073.0

Ambient Condition Porosity, fraction:

0.136



Median Pore Throat Radius, µm:

0.01

0.223

Pore Throat Radius, microns

0.1

Hydrocarbon Density Gradient, psi/feet:

10

0.365

Water Density Gradient, psi/feet:

1

0.430

0.1

0.0

0.001

0.00

100

COMPANY:

Talisman Energy Inc.

FILE:

52132-08-6055

WELL:

East Simpson #2

FORMATION:

Albian - Torok

Sample:

East Simpson #2 (6073')

Ambient Condition Air Permeability, mD:

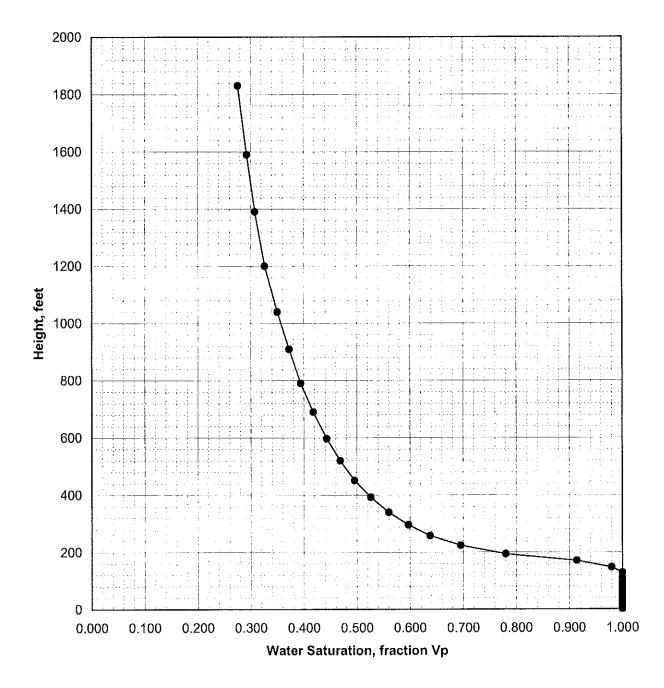
44.8

Depth, feet:

6073.0

Ambient Condition Porosity, fraction:

0.136



Median Pore Throat Radius, µm:

0.223

Hydrocarbon Density Gradient, psi/feet:

0.365

Water Density Gradient, psi/feet:

COMPANY:

Talisman Energy Inc.

FILE:

52132-08-6055

WELL:

East Simpson #2

FORMATION:

Albian - Torok

Sample:

East Simpson #2 (6073')

Ambient Condition Air Permeability, mD:

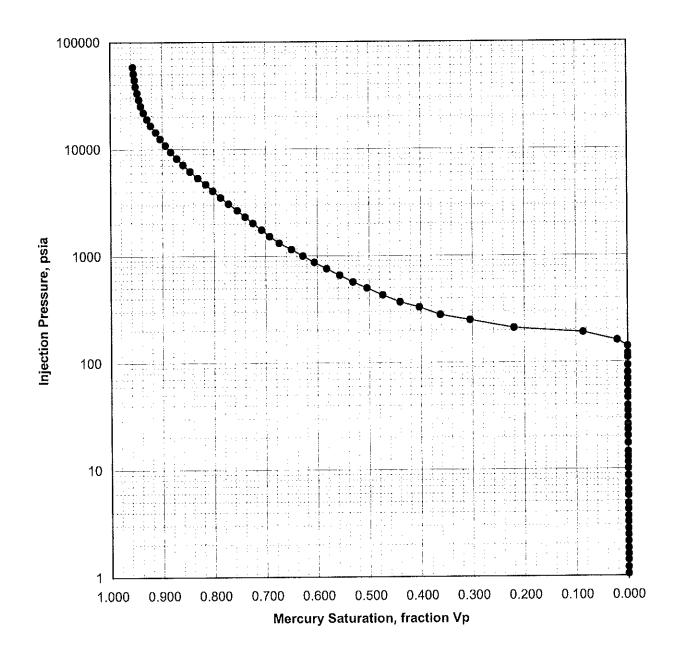
44.8

Depth, feet:

6073.0

Ambient Condition Porosity, fraction:

0.136



Median Pore Throat Radius, µm:

0.223

Hydrocarbon Density Gradient, psi/feet:

0.365

Water Density Gradient, psi/feet:

0.430

Company:

Well:

Field:

Talisman Energy Inc.

East Simpson #2

East Simpson #2 (6075.5')

Depth, feet:

6075.5

Air Permeability, mD:

1.20

Albian - Torok

Porosity, fraction: File Number:

Sample Number:

0.154

Formation: Country:

Alaska

N/A

52132-08-6055

Injection	Mercury	1.0-Mercury	Pore		Con	version to O	ther		ight, feet
Pressure,	Saturation,	Saturation,	Radius,	J	Laborator	y Fluid Syste	ems, psia		ee Water
psia	fraction	fraction	microns	Function	G-W	G-O	O-W	G-W	O-W
0.80	0.000	1.000	136	0.00131	0.152	0.052	0.066	N/A	0.73
0.90	0.000	1.000	120.0	0.00148	0.171	0.059	0.074	N/A	0.82
1.04	0.000	1.000	104.0	0.00172	0.199	0.068	0.086	N/A	0.95
1.20	0.000	1.000	89.8	0.00198	0.229	0.079	0.099	N/A	1.09
1.41	0.000	1.000	76.8	0.00232	0.268	0.092	0.116	N/A	1.28
1.6	0.000	1.000	67.8	0.00263	0.304	0.104	0.132	N/A	1.46
1.8	0.000	1.000	59.6	0.00299	0.345	0.118	0.149	N/A	1.64
2.1	0.000	1.000	51,4	0.00346	0.40	0.137	0.173	N/A	1,91
2,4	0.000	1.000	44.60	0.00399	0.461	0,158	0,200	N/A	2.2
2.8	0.000	1.000	39.00	0.00456	0.527	0.181	0.23	N/A	2.5
3.2	0.000	1.000	33.90	0.00526	0.607	0.208	0.26	N/A	2.9
3.6	0.000	1.000	29.80	0.00597	0,69	0.237	0.30	N/A	3.3
4.2	0.000	1.000	25.80	0.0069	0.798	0.274	0.35	N/A	3.8
4.8	0.000	1.000	22.70	0.00784	0.906	0.31	0.39	N/A	4.3
5.6	0.000	1.000	19.20	0.00927	1.07	0.367	0.46	N/A	5.1
6.4	0.000	1.000	17.00	0.0105	1.21	0.416	0.53	N/A	5.8
7.4	0.000	1.000	14.70	0.0121	1.40	0.48	0.61	N/A	6.7
8.6	0.000	1.000	12.50	0.0142	1.65	0.564	0.71	N/A	7.9
10.1	0.000	1.000	10.70	0.0166	1.9	0,658	0.83	N/A	9.2
11.5	0.000	1.000	9,38	0.019	2.2	0.753	0.95	N/A	10.5
13.0	0.000	1.000	8.34	0.0214	2.5	0.846	1.07	N/A	11.8
14.4	0.000	1.000	7.490	0.0238	2.8	0.942	1.19	N/A	13.1
17.4	0.000	1.000	6,220	0.0286	3.3	1.14	1.4	N/A	15.8
20.3	0.000	1.000	5.330	0.0334	3.9	1.3	1.7	N/A	18.4
23.2	0.000	1.000	4.660	0.0382	4.4	1.5	1.9	N/A	21.1
26.0	0.000	1,000	4.160	0.0428	4.9	1.7	2.1	N/A	23.6
30.4	0.000	1.000	3.550	0.0501	5,8	2.0	2.5	N/A	27.7
34.7	0.000	1.000	3.120	0.0571	6.6	2.3	2.9	N/A	31.6
39.0	0.000	1.000	2.780	0.0642	7.42	2.5	3.2	N/A	35.4
46.3	0.000	1.000	2.340	0.0762	8.8	3.0	3.8	N/A	42.0
52.0	0.000	1.000	2.0800	0.0856	9.89	3.4	4.28	N/A	47.2
60.8	0.000	1.000	1.7800	0,1	11.6	3.97	5.01	N/A	55.3
69.5	0.000	1,000	1.5600	0.114	13.2	4.53	5.73	N/A	63.2
79.4	0.000	1.000	1.3600	0,131	15, 1	5.18	6.55	N/A	72.3
92.4	0.028	0,972	1.1700	0.152	17.6	6.03	7.62	N/A	84.1
110	0.095	0.905	1.0300	0,173	20	6.86	8.66	N/A	95.5
120	0.234	0.766	0.8960	0.199	23	7.88	9.95	N/A	110.0
140	0.319	0.681	0.7760	0.23	26.5	9.1	11.5	N/A	127.0
160	0.377	0.623	0.6730	0.265	30.6	10.5	13.2	N/A	146.0
190	0.425	0.575	0.5830	0,306	35.3	12.1	15.3	N/A	169.0
210	0.463	0.537	0.5070	0.351	40.6	13.9	17.6	N/A	194.0
250	0.497	0.503	0,4400	0.404	46.7	16	20.2	N/A	223

Company:

Talisman Energy Inc.

Sample Number:

East Simpson #2 (6075.5')

Well:

East Simpson #2

Depth, feet:

zaot empoorme (coroto)

Field:

N/A

Air Permeability, mD:

6075.5 1.20

Formation:

Albian - Torok

Porosity, fraction:

0.154

Country:

Alaska

File Number:

52132-08-6055

Injection Pressure,	Mercury Saturation,	1.0-Mercury Saturation,	Pore Radius,	J		iversion to C ry Fluid Syst			ight, feet ree Water
	1	1 3	microns	Function	G-W	G-O	O-W	G-W	O-W
psia	fraction	fraction	microns	Function	U-0-44	1 6-0	O-VV	G-77	U-VV
280	0.527	0.473	0.3820	0.466	53.9	18.5	23.3	N/A	257
320	0.555	0.445	0.3330	0.535	61.8	21,2	26.8	N/A	296
370	0.580	0.420	0.2890	0.615	71.1	24.4	30.8	N/A	340
430	0.606	0.394	0,2500	0.711	82.2	28,2	35.6	N/A	393
500	0.629	0.371	0.2180	0.816	94.3	32.3	40.9	N/A	451
570	0.649	0.351	0.1890	0.94	109	37.2	47	N/A	519
660	0.670	0.330	0.1650	1.08	125	42.8	54.1	N/A	597
760	0.690	0.310	0.1430	1.25	144	49.5	62,5	N/A	690
870	0.708	0.292	0.1240	1.43	165	56.7	71.6	N/A	790
1000	0.725	0.275	0.1080	1.65	190	65.2	82.4	N/A	909
1150	0.741	0.259	0.0941	1.89	219	75	94.7	N/A	1040
1320	0.760	0.240	0.0817	2.18	252	86.3	109	N/A	1200
1520	0.775	0.225	0.0710	2,51	290	99.4	126	N/A	1390
1750	0.786	0.214	0.0617	2.89	334	114	144	N/A	1590
2020	0.801	0,199	0.0536	3.32	384	132	166	N/A	1830
2320	0.813	0.187	0.0466	3.82	441	151	191	N/A	2110
2670	0.824	0.176	0,0405	4.4	508	174	220	N/A	2430
3070	0.836	0.164	0.0352	5.06	584	200	253	N/A	2790
3530	0.848	0.152	0.0306	5.82	673	231	291	N/A	3210
4070	0,858	0.142	0,0266	6.7	774	265	335	N/A	3700
4680	0.868	0.132	0.0231	7.71	892	306	386	N/A	4260
5380	0.880	0.120	0.0201	8,87	1020	351	444	N/A	4900
6190	0.888	0.112	0.0175	10.2	1180	404	510	N/A	5630
7140	0,897	0.103	0.0151	11.8	1360	466	589	N/A	6500
8200	0.904	0.096	0.0132	13.5	1560	536	676	N/A	7460
9430	0.912	0.088	0.0115	15.5	1800	616	778	N/A	8580
10860	0.917	0.083	0.0100	17.9	2070	709	895	N/A	9870
12500	0.923	0.077	0.0087	20.6	2380	816	1030	N/A	11400
14370	0.928	0.072	0.0075	23.7	2740	938	1180	N/A	13000
16570	0.932	0.068	0.0065	27.3	3160	1080	1370	N/A	15100
19030	0.936	0.064	0.0057	31,3	3620	1240	1570	N/A	17300
21900	0.939	0.061	0.0049	36.1	4170	1430	1810	N/A	20000
25190	0.941	0.059	0.0043	41.5	4800	1640	2080	N/A	22900
29010	0.944	0.056	0.0037	47.8	5520	1890	2390	N/A	26400
33410	0.944	0.056	0.0032	55	6360	2180	2750	N/A	30300
38390	0.945	0,055	0.0028	63.2	7310	2510	3160	N/A	34900
44190	0.945	0.055	0.0025	72.8	8410	2880	3640	N/A	40200
50810	0.945	0.055	0.0021	83.7	9670	3320	4190	N/A	46200
58480	0.945	0.055	0.0019	96.3	11100	3820	4820	N/A	53200

COMPANY:

Talisman Energy Inc.

FILE:

52132-08-6055

WELL:

East Simpson #2

FORMATION:

Albian - Torok

Sample:

East Simpson #2 (6075.5')

Ambient Condition Air Permeability, mD:

1.20

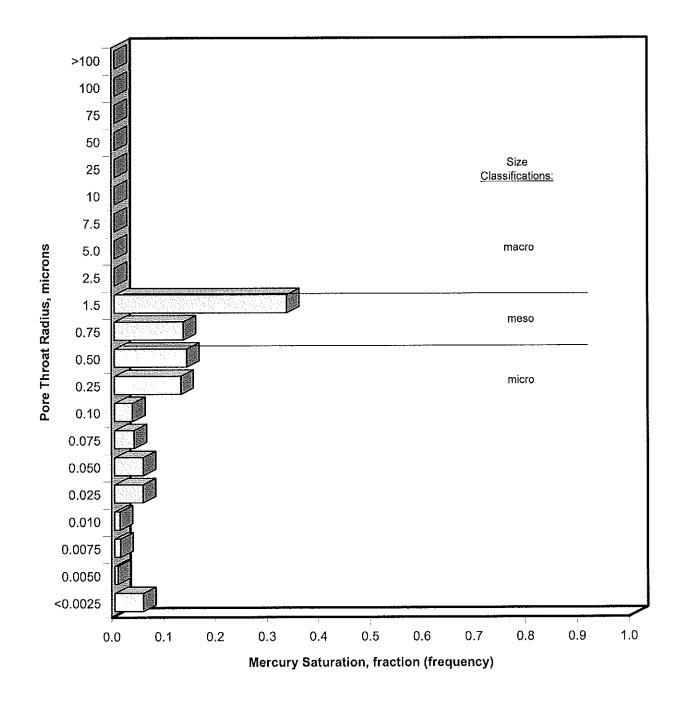
Depth, feet:

0.154



6075.5

Ambient Condition Porosity, fraction:



Median Pore Throat Radius, µm:

0.433

Hydrocarbon Density Gradient, psi/feet:

0.365

Water Density Gradient, psi/feet:

COMPANY:

Talisman Energy Inc.

FILE:

52132-08-6055

WELL:

East Simpson #2

FORMATION:

Albian - Torok

Sample:

East Simpson #2 (6075.5')

Ambient Condition Air Permeability, mD:

1.20

Depth, feet:

6075.5

Ambient Condition Porosity, fraction:

0.154

Micro Meso Macro 0.40 1.0 -Cumulative -Incremental 0.36 0.9 0.32 0.8 0.28 0.7 Cumulative Pore Space, fraction 0.24 0.6 0.20 0.5 0.16 0.4 0.12 0.3 0.08 0.2 0.04 0.1

Median Pore Throat Radius, µm:

0.01

0.433

Pore Throat Radius, microns

0.1

Hydrocarbon Density Gradient, psi/feet:

10

0.365

Water Density Gradient, psi/feet:

1

0.430

Core Laboratories Advanced Rock Properties

0.0

0.001

0.00

100

COMPANY:

Talisman Energy Inc.

FILE:

52132-08-6055

WELL:

East Simpson #2

FORMATION:

Albian - Torok

Sample:

East Simpson #2 (6075.5')

Ambient Condition Air Permeability, mD:

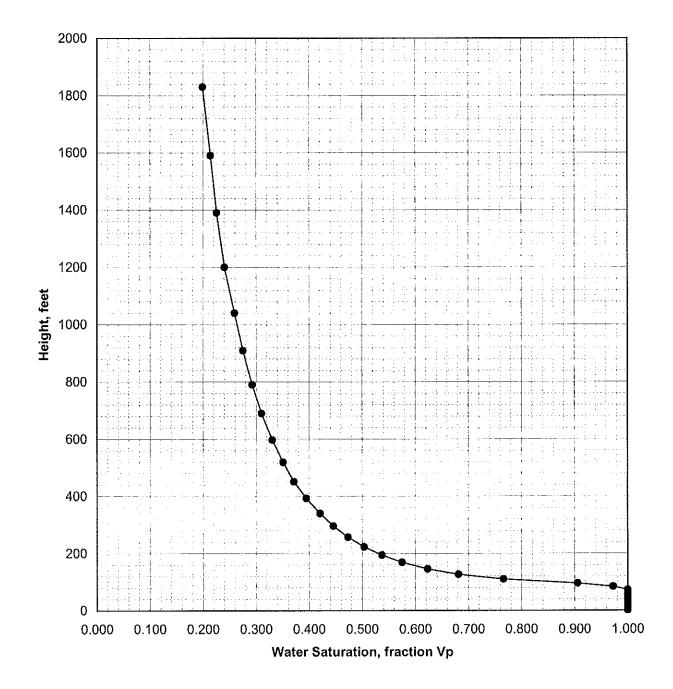
1.20

Depth, feet:

6075.5

Ambient Condition Porosity, fraction:

0.154



Median Pore Throat Radius, µm:

0.433

Hydrocarbon Density Gradient, psi/feet:

0.365

Water Density Gradient, psi/feet:

COMPANY:

Talisman Energy Inc.

FILE:

52132-08-6055

WELL:

East Simpson #2

FORMATION:

Albian - Torok

Sample:

East Simpson #2 (6075.5')

Ambient Condition Air Permeability, mD:

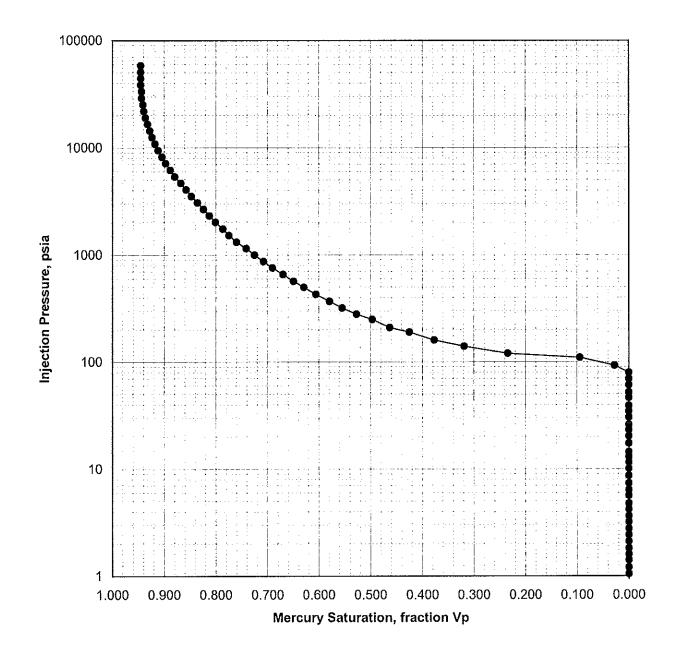
1.20

Ambient Condition Porosity, fraction:



6075.5

0.154



Median Pore Throat Radius, µm:

0.433

Hydrocarbon Density Gradient, psi/feet:

0.365

Water Density Gradient, psi/feet:

0.430

Company:

Talisman Energy Inc.

Sample Number:

East Simpson #2 (6076')

Well:

East Simpson #2

Depth, feet:

6076.0

Field:

N/A

Air Permeability, mD:

0.84

Formation:

Albian - Torok

Porosity, fraction: File Number:

0.159

Country:

Alaska

52132-08-6055

Injection	Mercury	1.0-Mercury	Pore			version to C			ight, feet
Pressure,	Saturation,	Saturation,	Radius,	J	Laborator	y Fluid Syst	ems, psia	1	ee Water
psia	fraction	fraction	microns	Function	G-W	G-O	O-W	G-W	O-W
*	1								
0.80	0.000	1.000	136	0.00108	0.152	0.052	0.066	N/A	0.73
0.90	0.000	1.000	120.0	0.00122	0.171	0.059	0.074	N/A	0.82
1.03	0,000	1.000	105.0	0.0014	0.196	0.067	0.085	N/A	0,94
1.19	0.000	1.000	90.9	0.00162	0.226	0.078	0.098	N/A	1.08
1.39	0.000	1.000	77.6	0.00189	0,265	0.091	0.115	N/A	1.27
1.6	0.000	1.000	68.4	0.00215	0.301	0.103	0.130	N/A	1.43
1.8	0,000	1,000	59.2	0.00248	0.348	0.119	0.151	N/A	1.67
2.1	0.000	1.000	51.4	0.00286	0.40	0.137	0.173	N/A	1.91
2.4	0.000	1.000	45.20	0.00325	0.456	0.156	0,197	N/A	2.2
2.7	0,000	1.000	39.40	0.00372	0.522	0.179	0.23	N/A	2.5
3,2	0.000	1.000	34.00	0.00431	0.605	0.207	0.26	N/A	2.9
3.6	0.000	1.000	29.90	0.0049	0,687	0.236	0.30	N/A	3.3
4.2	0.000	1.000	25.70	0.00571	0.801	0.275	0.35	N/A	3.8
4.8	0.000	1,000	22.70	0.00648	0.908	0,311	0.39	N/A	4.3
5.6	0.000	1.000	19.30	0,00762	1.07	0.366	0.46	N/A	5,1
6.3	0.000	1,000	17.10	0.00861	1.21	0.414	0.52	N/A	5.8
7.4	0.000	1.000	14.70	0.01	1.40	0.481	0.61	N/A	6.7
8.6	0.000	1.000	12.50	0.0117	1.65	0,564	0.71	N/A	7.9
10.1	0.000	1.000	10.70	0.0137	1.9	0.658	0.83	N/A	9,2
11.5	0.000	1.000	9.38	0.0157	2.2	0.753	0.95	N/A	10.5
13.0	0.000	1.000	8.33	0.0176	2.5	0,847	1.07	N/A	11.8
14.4	0.000	1,000	7,500	0.0196	2.7	0.941	1.19	N/A	13.1
17.4	0.000	1.000	6.220	0.0236	3,3	1.13	1.4	N/A	15.8
20.3	0.000	1.000	5.330	0.0275	3.9	1.3	1.7	N/A	18.4
23.2	0.000	1.000	4.660	0.0315	4.4	1.5	1.9	N/A	21.1
26.1	0.000	1.000	4.140	0.0354	5.0	1.7	2.2	N/A	23.7
30.4	0.000	1.000	3.550	0.0413	5.8	2.0	2.5	N/A	27.7
34.7	0.000	1.000	3,110	0.0471	6.61	2.3	2.9	N/A	31.6
39.1	0.000	1.000	2.760	0.0531	7.45	2.6	3.2	N/A	35,5
46,3	0,000	1.000	2.340	0.0628	8,81	3.0	3.8	N/A	42.1
52.1	0.000	1.000	2.0800	0.0707	9.91	3.4	4.29	N/A	47,3
60.8	0.000	1.000	1.7800	0.0826	11.6	3.97	5.01	N/A	55.3
69.5	0.000	1.000	1,5500	0.0944	13.2	4.54	5,73	N/A	63.2
79.6	0.000	1.000	1.3600	0.108	15.1	5.19	6.56	N/A	72.4
92.5	0.021	0.979	1.1700	0.126	17.6	6.04	7.62	N/A	84.1
110	0.064	0,936	1.0200	0.143	20.1	6.88	8.69	N/A	95.9
120	0.182	0.818	0.8900	0.165	23.1	7.93	10	N/A	110.0
140	0.291	0.709	0.7700	0.191	26.7	9.16	11.6	N/A	128.0
160	0.350	0.650	0.6690	0.22	30.8	10.6	13.3	N/A	147.0
190	0.398	0.602	0.5800	0.253	35,5	12.2	15.4	N/A	170.0
210	0.438	0.562	0,5060	0.29	40.7	14	17.6	N/A	194.0
250	0.473	0.527	0.4400	0.333	46.7	16	20.2	N/A	223
	-, , , , ,	+.+- /							oratorios

Company:

Talisman Energy Inc.

East Simpson #2

Sample Number:

East Simpson #2 (6076')

Well:

Depth, feet:

6076.0

Field:

N/A

Air Permeability, mD:

0.84

Formation: C

Albian - Torok

Porosity, fraction: File Number:

0.159 52132-08-6055

Country:		Albidi	Alaska	
Injection	Mercury	1.0-Mercury	Pore	T

Injection	Mercury	1.0-Mercury	Pore		Con	version to C	ther	Est'd He	ight, feet
Pressure	Saturation,	Saturation,	Radius,	J	Laborator	y Fluid Syst	ems, psia	Above Fr	ee Water
psia	fraction	fraction	microns	Function	G-W	G-O	O-W	G-W	O-W
280	0.507	0.493	0.3810	0.385	54	18.5	23.4	N/A	258
330	0.535	0.465	0.3320	0.442	62	21.3	26.8	N/A	296
370	0.562	0.438	0.2890	0.508	71.2	24.4	30.8	N/A	340
430	0.589	0.411	0.2510	0.585	82.1	28.1	35.5	N/A	392
500	0.611	0.389	0.2180	0.674	94,4	32,4	40.9	N/A	451
570	0.635	0.365	0.1900	0.774	109	37.2	47	N/A	519
660	0.655	0.345	0.1650	0.892	125	42.9	54.1	N/A	597
750	0.675	0.325	0.1430	1.03	144	49.3	62.2	N/A	686
870	0.693	0.307	0.1240	1.18	166	56.8	71.7	N/A	791
1000	0.712	0.288	0.1080	1.36	190	65.3	82.4	N/A	909
1150	0.728	0.272	0.0940	1.56	219	75.1	94.8	N/A	1050
1330	0.744	0.256	0.0816	1.8	252	86.5	109	N/A	1200
1520	0.758	0.242	0.0710	2.07	290	99,4	126	N/A	1390
1750	0.774	0.226	0.0617	2.38	333	114	144	N/A	1590
2020	0.786	0.214	0.0536	2.74	384	132	166	N/A	1830
2320	0.799	0.201	0.0466	3.15	442	151	191	N/A	2110
2670	0.812	0.188	0,0405	3.62	508	174	220	N/A	2430
3080	0.824	0.176	0.0351	4.18	586	201	254	N/A	2800
3530	0,836	0.164	0.0306	4.8	672	231	291	N/A	3210
4060	0.847	0.153	0.0266	5,52	774	265	335	N/A	3700
4680	0.857	0.143	0.0231	6.36	891	305	386	N/A	4260
5380	0.868	0.132	0,0201	7.31	1020	351	444	N/A	4900
6190	0.878	0.122	0.0175	8.41	1180	404	511	N/A	5640
7140	0.888	0.112	0.0151	9.69	1360	466	588	N/A	6490
8210	0.894	0.106	0.0132	11.1	1560	536	676	N/A	7460
9440	0.902	0.098	0.0115	12.8	1800	616	778	N/A	8580
10860	0,908	0,092	0.0100	14.7	2070	709	895	N/A	9870
12490	0.915	0.085	0.0087	17	2380	815	1030	N/A	11400
14390	0,919	0,081	0.0075	19.5	2740	939	1190	N/A	13100
16560	0.923	0.077	0.0065	22.5	3150	1080	1370	N/A	15100
19050	0.928	0.072	0.0057	25,9	3630	1240	1570	N/A	17300
21890	0.930	0.070	0.0049	29.7	4170	1430	1800	N/A	19900
25230	0.935	0.065	0.0043	34.3	4800	1650	2080	N/A	22900
29010	0.939	0.061	0.0037	39.4	5520	1890	2390	N/A	26400
33510	0.942	0.058	0.0032	45.5	6380	2190	2760	N/A	30400
38470	0,943	0.057	0.0028	52.2	7320	2510	3170	N/A	35000
44270	0.944	0.056	0.0024	60.1	8430	2890	3650	N/A	40300
50940	0.947	0.053	0.0021	69.2	9700	3330	4200	N/A	46300
58540	0,949	0.051	0.0019	79.5	11100	3820	4830	N/A	53300

COMPANY:

Talisman Energy Inc.

FILE:

52132-08-6055

WELL:

East Simpson #2

FORMATION:

Albian - Torok

Sample:

East Simpson #2 (6076')

Ambient Condition Air Permeability, mD:

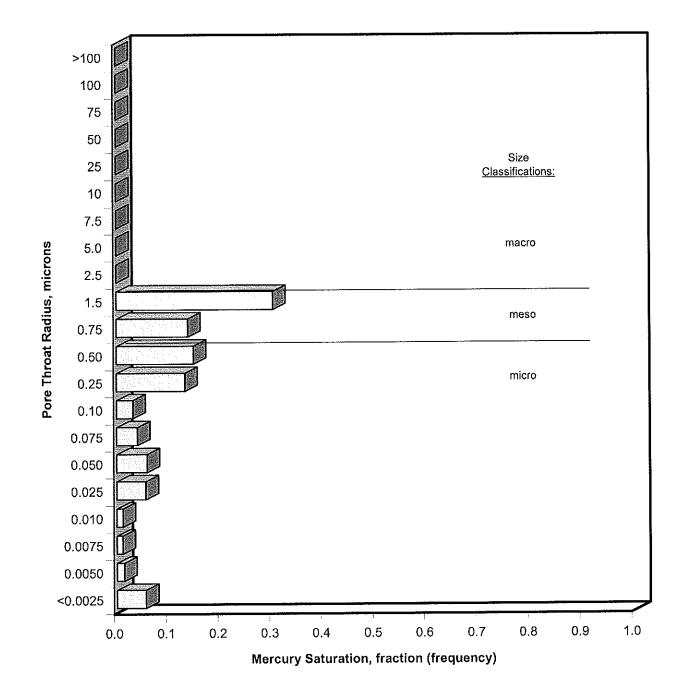
0.84

Depth, feet:

Ambient Condition Porosity, fraction:

6076.0

0.159



Median Pore Throat Radius, µm:

0.393

Hydrocarbon Density Gradient, psi/feet:

0.365

Water Density Gradient, psi/feet:

COMPANY:

Talisman Energy Inc.

FILE:

52132-08-6055

WELL:

East Simpson #2

FORMATION:

Albian - Torok

Sample:

East Simpson #2 (6076')

Ambient Condition Air Permeability, mD:

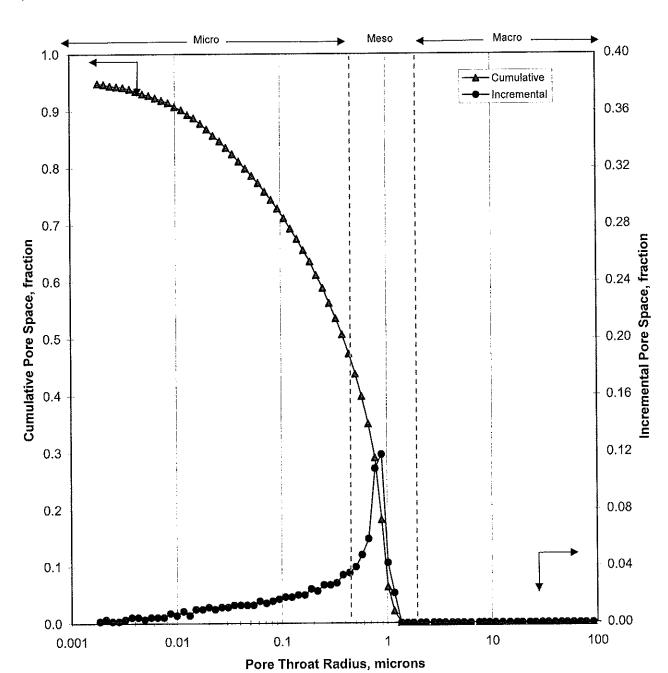
0.84

Depth, feet:

6076.0

Ambient Condition Porosity, fraction:

0.159



Median Pore Throat Radius, µm:

0.393

Hydrocarbon Density Gradient, psi/feet:

0.365

Water Density Gradient, psi/feet:

0.430

COMPANY:

Talisman Energy Inc.

FILE:

52132-08-6055

WELL:

East Simpson #2

FORMATION:

Albian - Torok

Sample:

East Simpson #2 (6076')

Ambient Condition Air Permeability, mD:

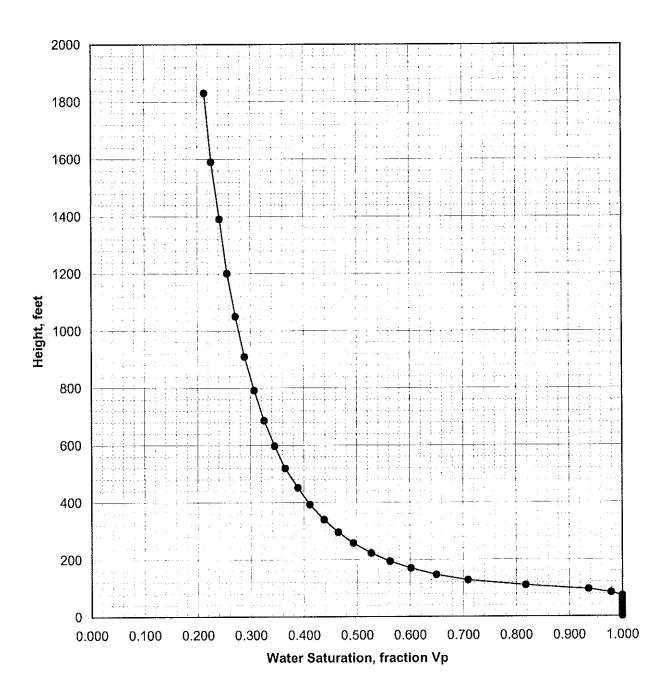
Depth, feet:

6076.0

Ambient Condition Porosity, fraction:

0.84

0.159



Median Pore Throat Radius, µm:

0.393

Hydrocarbon Density Gradient, psi/feet:

0.365

Water Density Gradient, psi/feet:

COMPANY:

Talisman Energy Inc.

FILE:

52132-08-6055

WELL:

East Simpson #2

FORMATION:

Albian - Torok

Sample:

East Simpson #2 (6076')

Ambient Condition Air Permeability, mD:

0.84

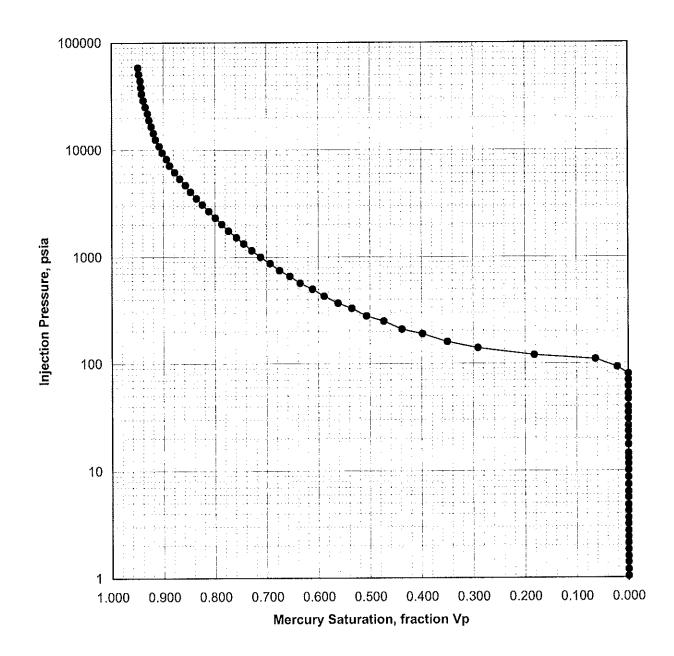
Depth, feet:

6076.0



Ambient Condition Porosity, fraction:

0.159



Median Pore Throat Radius, µm:

0.393

Hydrocarbon Density Gradient, psi/feet:

0.365

Water Density Gradient, psi/feet:

0.430

Company:

Talisman Energy Inc.

Sample Number:

Ikpikpuk #1 (7141.5')

Well:

lkpikpuk #1

Depth, feet:

7141.5

Field:

N/A

Air Permeability, mD:

324

Formation:

Albian - Torok

Porosity, fraction: File Number:

0.127

Country:

Alaska

52132-08-6055

Injection	Mercury	1.0-Mercury	Pore			version to C			ght, feet
Pressure,	Saturation,	Saturation,	Radius,	J		y Fluid Syst			ee Water
psia	fraction	fraction	microns	Function	G-W	G-O	O-W	G-W	O-W
1									
0.80	0.000	1,000	136	0.0237	0.152	0.052	0,066	N/A	0.72
0.90	0,000	1.000	120.0	0.0268	0,171	0.059	0.074	N/A	0.81
1,03	0.000	1.000	105.0	0.0307	0,196	0.067	0.085	N/A	0.92
1.19	0.000	1.000	90.9	0.0354	0.226	0.078	0.098	N/A	1.07
1,39	0.000	1.000	77.6	0.0415	0.265	0.091	0.115	N/A	1.25
1.6	0.000	1.000	68.4	0.0471	0.301	0.103	0.130	N/A	1.41
1,8	0.000	1.000	59.2	0.0544	0.348	0.119	0.151	N/A	1.64
2.1	0.000	1.000	51.4	0.0626	0.40	0.137	0,173	N/A	1.88
2.4	0.000	1.000	45,20	0.0712	0.456	0.156	0.197	N/A	2.1
2.7	0.000	1.000	39.40	0.0816	0.522	0.179	0.23	N/A	2.5
3.2	0.000	1.000	34.00	0.0946	0.605	0.207	0.26	N/A	2.9
3.6	0.000	1.000	29.90	0.108	0,687	0.236	0.30	N/A	3.2
4.2	0.000	1.000	25.70	0.125	0.801	0.275	0.35	N/A	3.8
4.8	0.000	1.000	22.70	0.142	0.908	0.311	0.39	N/A	4.3
5.6	0.000	1.000	19.30	0.167	1.07	0.366	0.46	N/A	5,0
6.3	0.000	1.000	17.10	0.189	1.21	0.414	0.52	N/A	5.7
7.4	0.000	1.000	14.70	0.219	1.40	0.481	0.61	N/A	6.6
8.6	0.000	1,000	12.50	0.257	1.65	0.564	0.71	N/A	7.8
10.1	0.000	1.000	10.70	0.3	1.9	0.658	0.83	N/A	9.0
11.5	0.000	1.000	9,38	0,343	2.2	0.753	0.95	N/A	10.3
13.0	0.000	1.000	8.33	0.386	2.5	0.847	1.07	N/A	11.6
14.4	0.000	1.000	7.500	0.429	2.7	0.941	1.19	N/A	12.9
17.4	0,000	1,000	6.220	0,517	3.3	1.13	1.4	N/A	15.5
20.3	0.000	1.000	5.330	0.604	3.9	1.3	1.7	N/A	18.2
23.2	0.000	1.000	4.660	0.69	4.4	1.5	1.9	N/A	20.8
26.0	0.000	1.000	4.160	0.773	4.9	1.7	2.1	N/A	23.3
30,3	0.000	1.000	3.570	0.902	5,8	2.0	2.5	N/A	27.2
34.6	0.000	1.000	3.130	1.03	6.59	2.3	2.9	N/A	31.0
39.0	0.000	1.000	2.770	1.16	7.42	2.6	3.2	N/A	34.9
46.2	0.000	1.000	2.340	1.37	8.79	3.0	3.8	N/A	41.4
51.9	0.000	1.000	2.0800	1.55	9.89	3.4	4.28	N/A	46.5
60.7	0,000	1.000	1.7800	1.81	11.6	3.96	5	N/A	54.4
69.4	0.000	1.000	1.5600	2.07	13.2	4.53	5,72	N/A	62.2
79.4	0.000	1.000	1.3600	2.37	15.1	5.18	6.55	N/A	71.2
92.4	0.000	1.000	1.1700	2.75	17.6	6,03	7.62	N/A	82.8
110	0.000	1.000	1.0200	3.14	20.1	6.88	8.69	N/A	94.5
120	0.000	1.000	0.8890	3.62	23.2	7.94	10	N/A	109.0
140	0.000	1.000	0.7680	4.19	26.8	9.18	11.6	N/A	126.0
160	0.000	1.000	0.6670	4,83	30.9	10.6	13.4	N/A	146.0
190	0.000	1.000	0.5780	5.56	35.6	12.2	15.4	N/A	167.0
210	0.000	1.000	0.5040	6.38	40.8	14	17.7	N/A	192.0
250	0.000	1.000	0,4390	7.33	46.8	16.1	20.3	N/A	221
200	0.000	1.000	0, 1000						oratories

Company:

Talisman Energy Inc.

Sample Number:

Ikpikpuk #1 (7141.5')

Well:

lkpikpuk #1

Depth, feet:

7141.5

Field:

N/A

Air Permeability, mD:

324

Formation:

Albian - Torok

Porosity, fraction: File Number:

0,127

Country:

Alaska

52132-08-6055

Injection	Mercury	1.0-Mercury	Pore			version to O		Est'd Hei	
Pressure,	Saturation,	Saturation,	Radius,	j	Laborator	y Fluid Syste		Above Fr	1
psia	fraction	fraction	microns	Function	G-W	G-O	O-W	G-W	O-W
	- 								
280	0.000	1.000	0.3800	8.46	54.1	18.5	23.4	N/A	254
330	0.000	1.000	0.3310	9.71	62.1	21.3	26.9	N/A	292
370	0.053	0.947	0.2890	11.1	71.2	24.4	30.9	N/A	336
430	0.161	0.839	0.2510	12.8	82.1	28.2	35.6	N/A	387
500	0.301	0.699	0.2180	14.8	94.4	32.4	40.9	N/A	445
570	0.396	0.604	0.1900	17	108	37.2	47	N/A	511
660	0.457	0.543	0.1650	19.5	125	42.8	54.1	N/A	588
750	0.497	0.503	0.1430	22.5	144	49.2	62.2	N/A	676
870	0.532	0,468	0.1240	25.9	165	56.7	71.6	N/A	778
1000	0.559	0.441	0.1080	29.7	190	65.2	82,3	N/A	895
1150	0.584	0,416	0.0941	34.2	219	75	94.7	N/A	1030
1320	0.606	0.394	0.0816	39.4	252	86.4	109	N/A	1190
1520	0.626	0.374	0.0710	45,3	290	99.3	125	N/A	1360
1750	0.644	0.356	0.0618	52.1	333	114	144	N/A	1570
2020	0.662	0.338	0.0536	60	384	132	166	N/A	1800
2320	0.679	0.321	0.0466	69	441	151	191	N/A	2080
2670	0.695	0.305	0.0405	79.4	508	174	220	N/A	2390
3070	0.711	0.289	0.0352	91.5	585	201	253	N/A	2750
3530	0.726	0.274	0.0306	105	672	230	291	N/A	3160
4060	0.742	0.258	0.0266	121	774	265	335	N/A	3640
4680	0.755	0.245	0.0231	139	891	305	386	N/A	4200
5380	0.769	0.231	0.0201	160	1020	351	443	N/A	4820
6190	0.784	0.216	0.0175	184	1180	404	510	N/A	5540
7130	0.795	0.205	0.0152	212	1360	466	588	N/A	6390
8200	0.806	0.194	0.0132	244	1560	536	676	N/A	7350
9430	0.816	0.184	0.0115	281	1800	616	778	N/A	8460
10860	0.826	0.174	0.0100	323	2070	709	895	N/A	9730
12490	0.833	0.167	0.0087	372	2380	815	1030	N/A	11200
14390	0.842	0.158	0.0075	428	2740	939	1190	N/A	12900
16560	0.849	0.151	0.0065	493	3150	1080	1360	N/A	14800
19050	0.856	0.144	0.0057	567	3630	1240	1570	N/A	17100
21890	0.862	0.138	0.0049	652	4170	1430	1800	N/A	19600
25230	0.869	0.131	0,0043	751	4800	1650	2080	N/A	22600
29010	0.875	0.125	0.0037	864	5520	1890	2390	N/A	26000
33510	0.880	0.120	0.0032	998	6380	2190	2760	N/A	30000
38470	0.884	0,116	0.0028	1150	7320	2510	3170	N/A	34500
44270	0.887	0.113	0.0024	1320	8430	2890	3650	N/A	39700
50940	0.893	0.107	0.0021	1520	9700	3320	4200	N/A	45700
58540	0.896	0.104	0.0019	1740	11100	3820	4830	N/A	52500

COMPANY:

Talisman Energy Inc.

FILE:

52132-08-6055

WELL:

Ikpikpuk #1

FORMATION:

Albian - Torok

Sample:

Ikpikpuk #1 (7141.5')

Ambient Condition Air Permeability, mD:

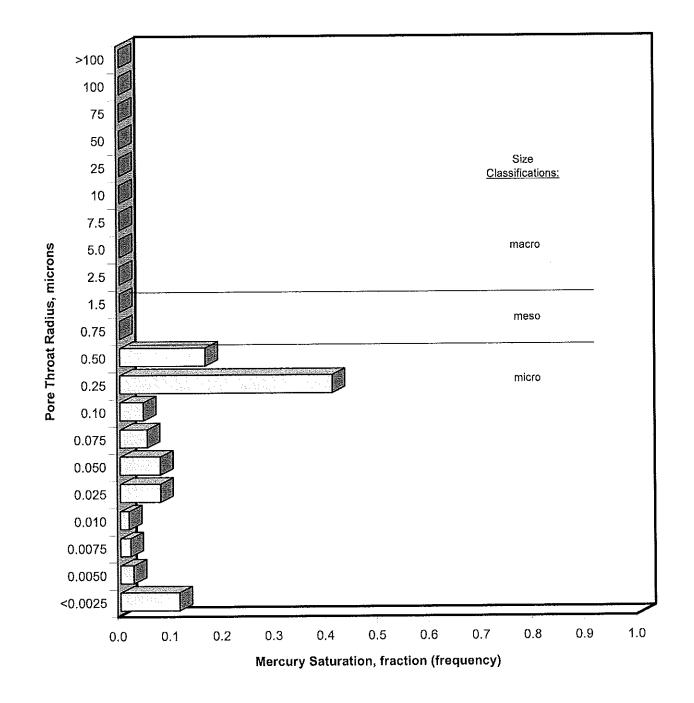
324

Depth, feet:

7141.5

Ambient Condition Porosity, fraction:

0.127



Median Pore Throat Radius, µm:

0.141

Hydrocarbon Density Gradient, psi/feet:

0.362

Water Density Gradient, psi/feet:

COMPANY:

Talisman Energy Inc.

FILE:

52132-08-6055

WELL:

Ikpikpuk #1

FORMATION:

Albian - Torok

Sample:

Ikpikpuk #1 (7141.5')

Ambient Condition Air Permeability, mD:

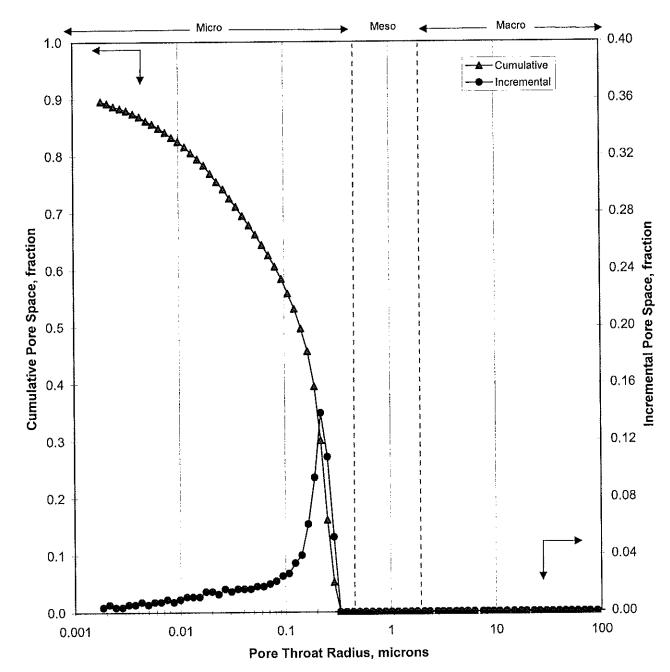
324

Depth, feet:

7141.5

Ambient Condition Porosity, fraction:

0.127



Median Pore Throat Radius, µm:

0.141 Hydrocarbon Density Gradient, psi/feet: 0.362

Water Density Gradient, psi/feet:

COMPANY:

Talisman Energy Inc.

FILE:

52132-08-6055

WELL:

lkpikpuk #1

FORMATION:

Albian - Torok

Sample:

Ikpikpuk #1 (7141.5')

Ambient Condition Air Permeability, mD:

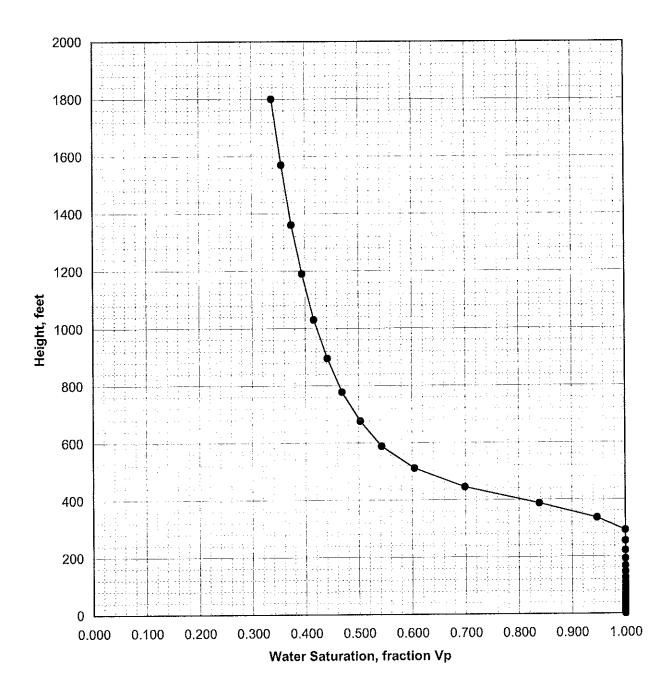
324

Depth, feet:

7141.5

Ambient Condition Porosity, fraction:

0.127



Median Pore Throat Radius, µm:

0.141

Hydrocarbon Density Gradient, psi/feet:

0.362

Water Density Gradient, psi/feet:

0.428

Advanced Rockoffroperties

COMPANY:

Talisman Energy Inc.

FILE:

52132-08-6055

WELL:

lkpikpuk #1

FORMATION:

Albian - Torok

Sample:

Ikpikpuk #1 (7141.5')

Ambient Condition Air Permeability, mD:

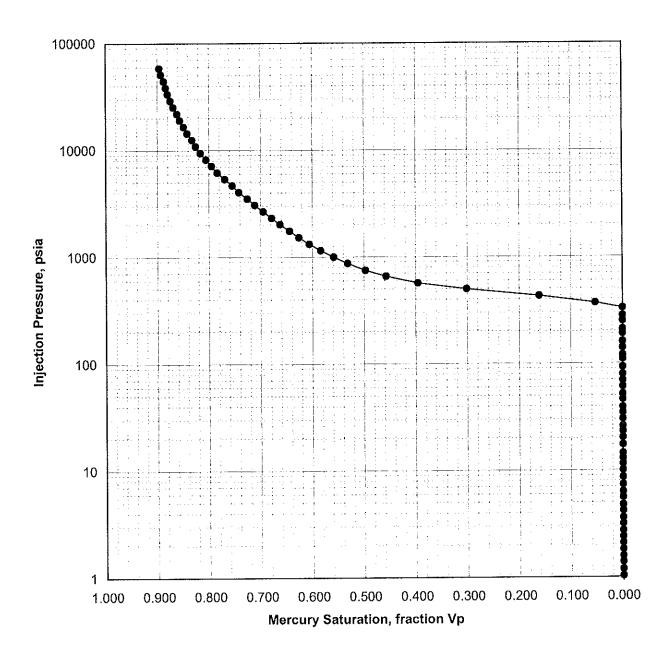
324

Depth, feet:

7141.5

Ambient Condition Porosity, fraction:

0.127



Median Pore Throat Radius, µm:

0.141

Hydrocarbon Density Gradient, psi/feet:

0.362

Water Density Gradient, psi/feet:

0.428

Company:

Talisman Energy Inc.

Sample Number: J.W. Dalton #1

J.W. Dalton#1 (4693.5')

Well:

Depth, feet:

4693.5

Field:

N/A

Air Permeability, mD:

12.8

Formation:

Albian - Torok

Porosity, fraction: File Number:

0.196

Country:

Alaska

52132-08-6055

Injection	Mercury	1.0-Mercury	Pore		Conv	ersion to O	ther	Est'd Height, feet	
Pressure	Saturation,	Saturation,	Radius,	J		/Fluid Syste		Above Fr	ee Water
psia	fraction	fraction	microns	Function	G-W	G-O	O-W	G-W	O-W
0.80	0.000	1.000	136	0.00381	0.152	0.052	0.066	N/A	0.74
0.93	0.000	1.000	116.0	0.00443	0.177	0.061	0.077	N/A	0.86
1.04	0.000	1.000	104.0	0.00498	0.199	0,068	0.086	N/A	0.97
1.20	0.000	1.000	89.8	0.00575	0.229	0.079	0,099	N/A	1.12
1.39	0.000	1.000	77.6	0.00665	0,265	0.091	0.115	N/A	1.30
1.6	0.000	1.000	67.8	0.00762	0.304	0.104	0.132	N/A	1.49
1.8	0.000	1,000	59.2	0.00872	0.348	0.119	0.151	N/A	1.70
2.1	0.000	1.000	51.8	0.00997	0.398	0.136	0.172	N/A	1.94
2.4	0.000	1.000	45.20	0.0114	0.456	0.156	0.197	N/A	2.2
2.7	0.000	1.000	39.40	0.0131	0.522	0.179	0.23	N/A	2.6
3.2	0.000	1.000	34.00	0.0152	0.605	0.207	0.26	N/A	3.0
3.6	0.000	1,000	29.90	0.0172	0.687	0.236	0.30	N/A	3.4
4.2	0.000	1.000	25.70	0.0201	0.801	0.275	0.35	N/A	3,9
4.8	0.000	1.000	22.70	0.0228	0.908	0.311	0.39	N/A	4.4
5.6	0.000	1.000	19.30	0.0268	1.07	0.366	0.46	N/A	5.2
6.4	0.000	1.000	17.00	0.0303	1.21	0.415	0.52	N/A	5.9 6.9
7.4	0.000	1.000	14.70	0,0352	1.40	0.481	0.61	N/A N/A	8.0
8.6	0.000	1.000	12,50	0.0413	1.65	0.564	0.71	N/A N/A	9.4
10.1	0.000	1.000	10.70	0.0481	1.9	0.658 0.753	0.83 0.95	N/A N/A	10.7
11.5	0.000	1.000	9,38	0.055	2.2	0.753	1.07	N/A	12.1
13.0	0.000	1.000	8.33 7.500	0,062 0.0688	2.5 2.7	0.941	1.19	N/A	13.4
14.4	0.000	1.000 1.000	6,220	0.0829	3.3	1.13	1.19	N/A	16.1
17.4	0.000 0.000	1.000	5.330	0.0029	3.9	1.13	1.7	N/A	18.8
20.3 23.1	0.000	1.000	4.680	0.0900	4.4	1.5	1.9	N/A	21.4
23.1 26.2	0.000	1.000	4.130	0.125	5.0	1.7	2.2	N/A	24.4
30.4	0.000	1.000	3,550	0.125	5.8	2.0	2.5	N/A	28.3
34.8	0.000	1.000	3,100	0.166	6.63	2.3	2.9	N/A	32.4
39.1	0.000	1.000	2.760	0.187	7.44	2.6	3.2	N/A	36,3
46.3	0.000	1.000	2.330	0.221	8.82	3.0	3,8	N/A	43.1
52.0	0.027	0.973	2.0800	0.248	9.91	3.4	4.29	N/A	48.4
60.6	0.082	0.918	1.7800	0.289	11.5	3,95	4.99	N/A	56.3
69.1	0.124	0.876	1.5600	0,33	13,2	4.51	5.7	N/A	64.3
79.0	0.161	0.839	1,3700	0.377	15	5,16	6.51	N/A	73.4
92.2	0.200	0.800	1.1700	0.44	17.5	6.02	7.6	N/A	85.7
110	0.231	0.769	1.0300	0.503	20	6.87	8.68	N/A	97.9
120	0.261	0.739	0.8940	0.577	23	7.89	9.97	N/A	112.0
140	0,290	0.710	0.7750	0,666	26,6	9.11	11.5	N/A	130.0
160	0,318	0.682	0.6710	0.769	30.7	10.5	13.3	N/A	150.0
190	0.343	0.657	0.5830	0.885	35.3	12.1	15.3	N/A	173.0
210	0.368	0,632	0.5080	1.02	40.6	13.9	17.6	N/A	199,0
240	0.300	0.608	0.4410	1.17	46.6	16	20.2	N/A	228
240	0,002	0,000	0.7-110	*****	1010				oratories

Company:

Talisman Energy Inc.

Sample Number:

J.W. Dalton#1 (4693.5')

Well:

J.W. Dalton #1

Depth, feet:

4693.5

Field:

N/A

Air Permeability, mD:

12.8

Formation:

Albian - Torok

Porosity, fraction:

0.196

Country:

Alaska

File Number:

52132-08-6055

Injection	Mercury	1.0-Mercury	Pore		Con	version to O	ther	Est'd He	ight, feet
Pressure,	Saturation,	Saturation,	Radius,	J		y Fluid Syste		Above Fr	ee Water
psia	fraction	fraction	microns	Function	G-W	G-0	O-W	G-W	O-W
		·							
280	0.415	0.585	0.3830	1,35	53.7	18.4	23.2	N/A	262
320	0.437	0.563	0.3340	1,55	61.7	21.1	26.7	N/A	301
370	0.460	0.540	0.2900	1.78	71	24.3	30.7	N/A	346
430	0.482	0.518	0.2510	2.06	82	28.1	35.5	N/A	400
490	0.503	0.497	0.2180	2.36	94.2	32.3	40.8	N/A	460
570	0.523	0.477	0.1890	2.73	109	37.3	47.1	N/A	531
660	0.540	0.460	0.1650	3.13	125	42.8	54	N/A	609
760	0.557	0.443	0.1430	3,61	144	49.4	62.4	N/A	704
870	0.574	0.426	0.1240	4.15	166	56.7	71.7	N/A	809
1000	0.592	0,408	0.1080	4.77	190	65.3	82.5	N/A	931
1150	0.605	0.395	0.0940	5,49	219	75	94.8	N/A	1070
1320	0.619	0.381	0.0817	6.32	252	86.4	109	N/A	1230
1520	0.633	0.367	0.0710	7.27	290	99.4	126	N/A	1420
1750	0.645	0.355	0.0617	8.37	334	114	145	N/A	1640
2020	0.657	0.343	0.0536	9.62	384	132	166	N/A	1870
2320	0.669	0.331	0.0466	11.1	442	152	191	N/A	2150
2670	0.680	0.320	0.0405	12.7	508	174	220	N/A	2480
3070	0.690	0.310	0.0352	14.7	585	201	253	N/A	2850
3540	0,700	0.300	0.0306	16,9	673	231	291	N/A	3280
4070	0.710	0.290	0.0266	19.4	774	265	335	N/A	3780
4680	0.719	0.281	0.0231	22.4	891	306	386	N/A	4350
5390	0.727	0.273	0.0201	25.7	1030	352	444	N/A	5010
6200	0.736	0.264	0.0174	29.6	1180	405	511	N/A	5760
7130	0.745	0.255	0.0152	34	1360	465	587	N/A	6620
8210	0.751	0.249	0.0132	39.2	1560	536	677	N/A	7640
9430	0.758	0.242	0.0115	45	1800	616	778	N/A	8780
10870	0.764	0.236	0.0100	51.9	2070	709	896	N/A	10100
12510	0.770	0.230	0.0086	59.7	2380	816	1030	N/A	11600
14400	0.776	0.224	0.0075	68.7	2740	940	1190	N/A	13400
16590	0.780	0.220	0.0065	79.2	3160	1080	1370	N/A	15500
19030	0.784	0.216	0.0057	90.8	3620	1240	1570	N/A	17700
21900	0.788	0.212	0.0049	105	4170	1430	1810	N/A	20400
25180	0.791	0.209	0.0043	120	4790	1640	2080	N/A	23500
28990	0.796	0.204	0.0037	138	5520	1890	2390	N/A	27000
33460	0.798	0.202	0.0032	160	6370	2180	2760	N/A	31100
38390	0.799	0.201	0.0028	183	7310	2510	3160	N/A	35600
44160	0.801	0.199	0.0025	211	8410	2880	3640	N/A	41100
50840	0.801	0.199	0.0021	243	9680	3320	4190	N/A	47300
58530	0.803	0.197	0,0019	279	11100	3820	4820	N/A	54400

COMPANY:

Talisman Energy Inc.

FILE:

52132-08-6055

WELL:

J.W. Dalton #1

FORMATION:

Albian - Torok

Sample:

J.W. Dalton #1 (4693.5')

Ambient Condition Air Permeability, mD:

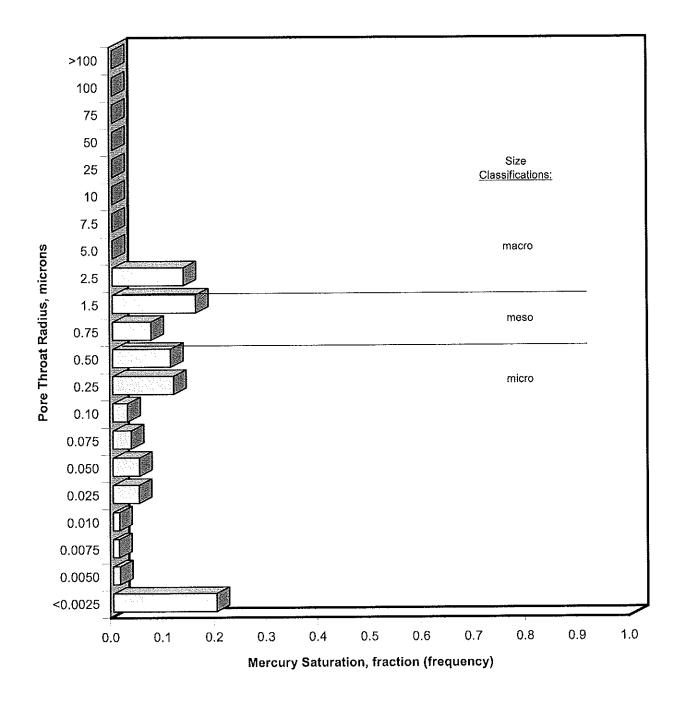
12.8

Depth, feet:

Ambient Condition Porosity, fraction:

4693.5

0.196



Median Pore Throat Radius, µm:

0.223

Hydrocarbon Density Gradient, psi/feet:

0.369

Water Density Gradient, psi/feet:

COMPANY:

Talisman Energy Inc.

FILE:

52132-08-6055

WELL:

J.W. Dalton #1

FORMATION:

Albian - Torok

Sample:

J.W. Dalton #1 (4693.5')

Ambient Condition Air Permeability, mD:

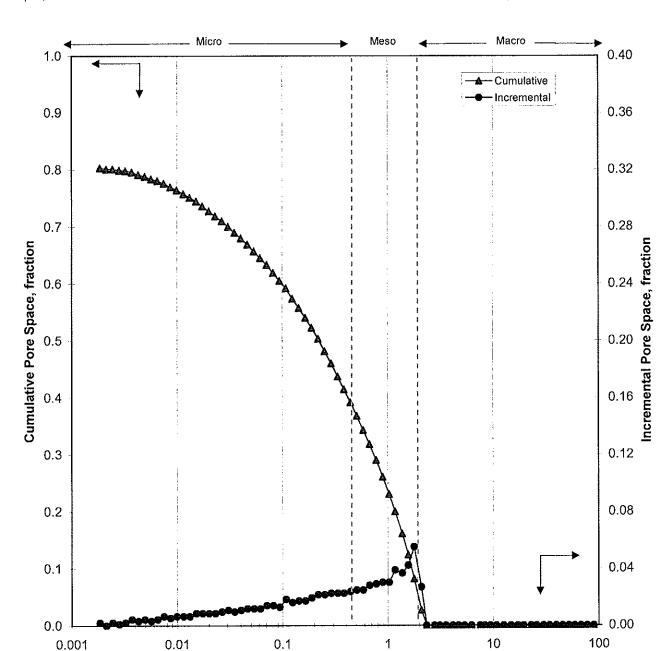
12.8

Depth, feet:

4693.5

Ambient Condition Porosity, fraction:

0.196



Median Pore Throat Radius, µm:

0.223

Pore Throat Radius, microns

Hydrocarbon Density Gradient, psi/feet:

0.369

Water Density Gradient, psi/feet:

COMPANY:

Talisman Energy Inc.

FILE: J.W. Dalton #1

52132-08-6055

FORMATION:

Albian - Torok

Sample:

WELL:

J.W. Dalton #1 (4693.5')

Ambient Condition Air Permeability, mD:

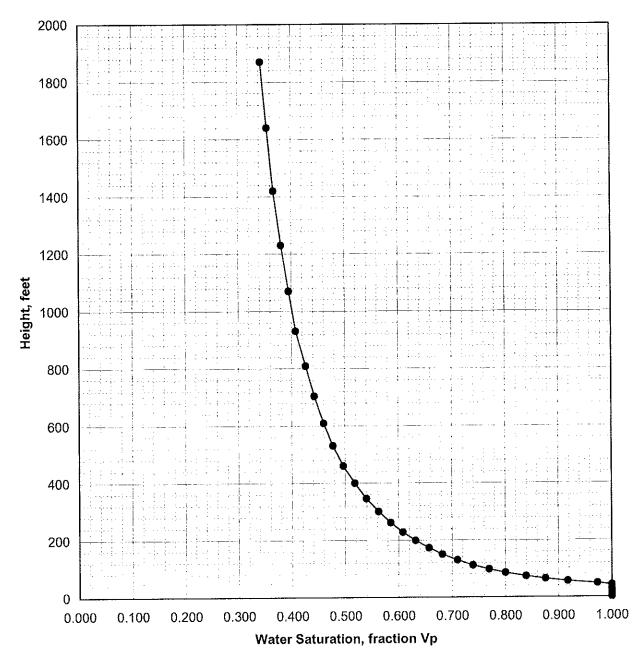
12.8

Depth, feet:

4693.5

Ambient Condition Porosity, fraction:

0.196



Median Pore Throat Radius, µm:

0.223

Hydrocarbon Density Gradient, psi/feet:

0.369

Water Density Gradient, psi/feet:

COMPANY:

Talisman Energy Inc.

FILE:

52132-08-6055

WELL:

J.W. Dalton #1

FORMATION:

Albian - Torok

Sample:

J.W. Dalton#1 (4693.5')

Ambient Condition Air Permeability, mD:

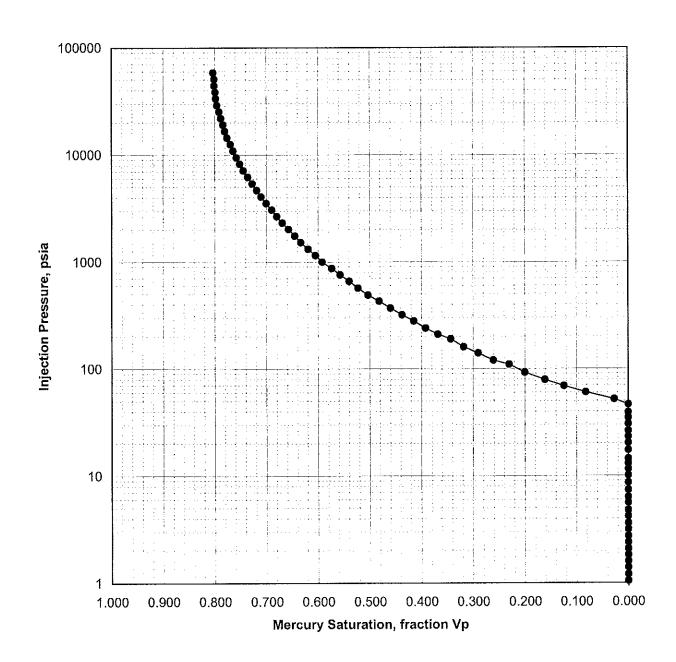
12.8

Depth, feet:

4693.5

Ambient Condition Porosity, fraction:

0.196



Median Pore Throat Radius, µm:

0.223

Hydrocarbon Density Gradient, psi/feet:

0.369

Water Density Gradient, psi/feet:

0.433

Company:

Talisman Energy Inc.

Sample Number:

J.W. Dalton #1 (4697.5')

Well:

J.W. Dalton #1

Depth, feet:

Field:

N/A

4697.5

Formation:

Albian - Torok

Air Permeability, mD: Porosity, fraction:

135 0.195

Country:

File Number:

52132-08-6055

Alaska

psia fraction fraction microns Function G 0.80 0.000 1.000 136 0.0124 0.000	oratory Fluid Systems, psia Above Free Water -W G-O O-W G-W O-W .152 0.052 0.066 N/A 0.74 .174 0.060 0.075 N/A 0.85 .199 0.068 0.086 N/A 0.97
0.80 0.000 1.000 136 0.0124 0.	152 0.052 0.066 N/A 0.74 174 0.060 0.075 N/A 0.85
0.80 0.000 1.000 136 0.0124 0.	174 0.060 0.075 N/A 0.85
	174 0.060 0.075 N/A 0.85
0.91 0.000 1.000 118.0 0.0142 0.	
	.199 0.068 0.086 N/A 0.97
1.04 0.000 1.000 104.0 0.0162 0.	
1.20 0.000 1.000 89.8 0.0187 0.	.229 0.079 0.099 N/A 1.12
1,39 0.000 1.000 77.6 0.0216 0.	.265 0.091 0.115 N/A 1.30
1,6 0,000 1,000 68.4 0,0245 0	.301 0.103 0.130 N/A 1.47
1.8 0.000 1.000 59.2 0.0284 0.	.348 0.119 0.151 N/A 1.70
2.1 0.000 1.000 51.4 0.0327 0	.40 0.137 0.173 N/A 1.95
2.4 0.000 1.000 44.60 0.0376 0	.461 0.158 0.200 N/A 2.3
2.8 0.000 1.000 39.20 0.0428 0	.525 0.180 0.23 N/A 2.6
3.2 0.000 1.000 34.00 0.0493 0	.605 0.207 0.26 N/A 3.0
3.6 0.000 1.000 29.80 0.0563 0	.69 0.237 0.30 N/A 3.4
4.2 0.000 1.000 25.80 0.0651 0	.798 0.274 0.35 N/A 3.9
4.8 0.000 1.000 22.70 0.0739 0	.906 0.31 0.39 N/A 4.4
5.6 0.000 1.000 19.20 0.0874 1	.07 0.367 0.46 N/A 5.2
6.3 0.000 1.000 17.10 0.0984 1	.21 0.414 0.52 N/A 5.9
	.40 0.479 0.61 N/A 6.8
	.65 0,565 0.71 N/A 8.1
	i.9 0.659 0.83 N/A 9.4
	2.2 0.754 0.95 N/A 10.7
13.0 0,000 1.000 8.33 0.202 2	2,5 0.847 1.07 N/A 12.1
14.4 0.000 1.000 7.500 0.224 2	2.7 0.941 1.19 N/A 13.4
17.3 0.000 1.000 6.240 0.269 3	3,3 1,13 1.4 N/A 16.1
20.3 0.047 0.953 5.330 0.315	3.9 1.3 1.7 N/A 18.8
23.2 0.112 0.888 4.660 0.36	4.4 1.5 1.9 N/A 21.5
26.0 0.129 0.871 4.160 0.404 5	5.0 1.7 2.1 N/A 24.1
30.4 0.170 0.830 3.560 0.471 5	5,8 2.0 2,5 N/A 28.2
34.7 0.205 0.795 3.120 0.539	3.6 2.3 2.9 N/A 32.2
39.1 0.233 0.767 2.770 0.607 7	.44 2.6 3.2 N/A 36.3
46,3 0.264 0.736 2.340 0.718 8	.81 3.0 3.8 N/A 43.0
52.0 0,283 0.717 2.0800 0.807 9	.89 3.4 4.28 N/A 48.3
60.7 0.306 0.694 1.7800 0.943 1	1.6 3.96 5.01 N/A 56.5
69.4 0.324 0.676 1.5600 1.08 1	3.2 4.53 5.72 N/A 64.5
79.7 0.343 0.657 1.3600 1.24 1	5.2 5.2 6.57 N/A 74.1
	7.6 6.04 7.63 N/A 86.0
	0.1 6.9 8.72 N/A 98.3
	3,2 7,94 10 N/A 113.0
	6.7 9.16 11.6 N/A 131.0
160 0,432 0,568 0.6680 2,51 3	0.8 10.6 13.3 N/A 150.0
190 0.450 0.550 0.5800 2.89 3	5.5 12.2 15.4 N/A 174.0
210 0.467 0.533 0.5060 3.32 4	0.7 13.9 17.6 N/A 198.0
	6.7 16 20.2 N/A 228

Company:

Talisman Energy Inc.

1.0-Mercury

Sample Number:

J.W. Dalton #1 (4697.5')

Well:

J.W. Dalton #1

Depth, feet:

4697.5

Field:

N/A

Air Permeability, mD:

Conversion to Other

Formation:

Albian - Torok

Porosity, fraction:

135 0.195

Country:

Injection

Mercury

Pore

imber:

52132-08-6055

Est'd Height, feet

Alaska	File Nu

Injection	Mercury	1.0-Mercury	Pore	_	Conversion to Other			Above Free Water		
Pressure,	Saturation,	Saturation,	Radius,	J		y Fluid Syst				
psia	fraction	fraction	microns	Function	G-W	G-O	O-W	G-W	O-W	
							00.4	3.174	004	
280	0.503	0.497	0.3810	4.41	54	18.5	23.4	N/A	264	
330	0.520	0.480	0.3330	5.05	61.9	21.2	26.8	N/A	302	
370	0.538	0.462	0.2890	5.81	71.3	24.4	30.9	N/A	348	
430	0.554	0.446	0.2510	6.7	82.1	28.2	35.6	N/A	401	
500	0.570	0.430	0.2180	7.7	94.4	32.4	40.9	N/A	461	
570	0.587	0.413	0.1900	8.85	109	37.2	47	N/A	530	
660	0.601	0.399	0.1650	10.2	125	42.8	54	N/A	609	
760	0.617	0.383	0.1430	11.7	144	49.3	62.3	N/A	702	
870	0.634	0,366	0.1240	13.5	165	56.7	71.7	N/A	808	
1000	0.650	0.350	0.1080	15.5	191	65.3	82.5	N/A	930	
1150	0.661	0.339	0.0940	17.9	219	75.1	94.8	N/A	1070	
1320	0.675	0.325	0.0817	20.6	252	86.4	109	N/A	1230	
1520	0.689	0.311	0.0709	23.7	290	99,5	126	N/A	1420	
1750	0.703	0.297	0.0617	27.2	333	114	144	N/A	1620	
2020	0.717	0.283	0.0536	31.3	384	132	166	N/A	1870	
2320	0.729	0.271	0.0466	36	441	151	191	N/A	2150	
2670	0.744	0.256	0.0405	41.5	508	174	220	N/A	2480	
3070	0.761	0,239	0.0352	47.7	585	201	253	N/A	2850	
3530	0.779	0.221	0.0306	54.8	672	231	291	N/A	3280	
4070	0.794	0.206	0.0266	63.2	774	265	335	N/A	3780	
4680	0.807	0.193	0.0231	72.7	891	305	386	N/A	4350	
5390	0.818	0.182	0.0201	83.6	1030	352	444	N/A	5010	
6190	0.830	0,170	0.0175	96.2	1180	404	511	N/A	5760	
7130	0.839	0.161	0.0152	111	1360	466	588	N/A	6630	
8200	0.848	0.152	0.0132	127	1560	535	676	N/A	7620	
9430	0.854	0.146	0.0115	146	1800	616	777	N/A	8760	
10850	0.862	0.138	0.0100	169	2070	708	895	N/A	10100	
12500	0.868	0.132	0.0087	194	2380	816	1030	N/A	11600	
14370	0.875	0.125	0.0075	223	2740	938	1180	N/A	13300	
16580	0.880	0.120	0.0065	257	3160	1080	1370	N/A	15400	
19060	0.885	0,115	0.0057	296	3630	1240	1570	N/A	17700	
21910	0.889	0.111	0.0049	340	4170	1430	1810	N/A	20400	
25210	0.892	0.108	0.0043	391	4800	1650	2080	N/A	23400	
28980	0.895	0.105	0.0037	450	5520	1890	2390	N/A	26900	
33370	0.898	0,102	0,0032	518	6350	2180	2750	N/A	31000	
000,0	5.000	_,,			7000	0540	0470	NI/A	25700	

597

687

789

909

0.0028

0.0024

0.0021

0.0019

N/A

N/A

N/A

N/A

3170

3650

4190

4820

2510

2890

3320

3820

7320

8430

9670

11100

38450

44270

50810

58530

0.900

0.901

0.902

0.903

0.100

0.099

0.098

0.097

35700

41100

47200

54300

COMPANY:

Talisman Energy Inc.

FILE:

52132-08-6055

WELL:

J.W. Dalton #1

FORMATION:

Albian - Torok

Sample:

J.W. Dalton #1 (4697.5')

Ambient Condition Air Permeability, mD:

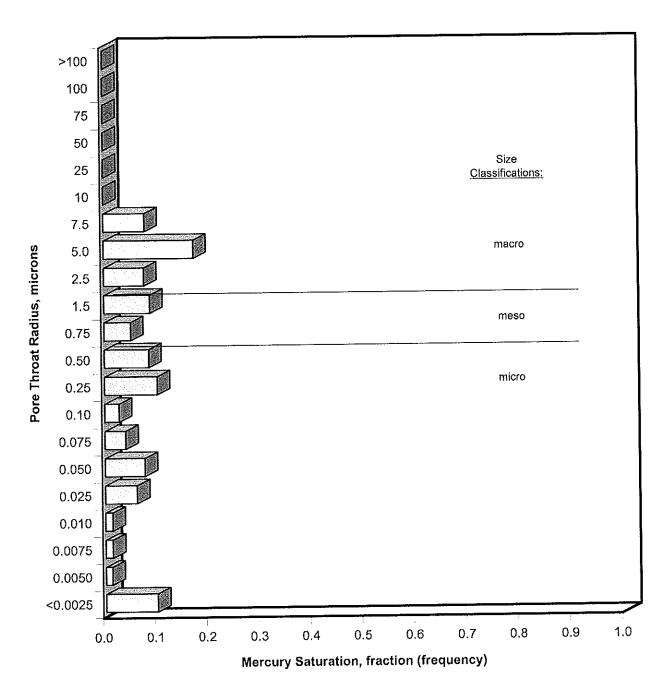
135

Depth, feet:

4697.5

Ambient Condition Porosity, fraction:

0.195



Median Pore Throat Radius, µm:

0.391

Hydrocarbon Density Gradient, psi/feet:

0.369

Water Density Gradient, psi/feet:

COMPANY:

Talisman Energy Inc.

FILE:

52132-08-6055

WELL:

J.W. Dalton #1

FORMATION:

Albian - Torok

Sample:

J.W. Dalton #1 (4697.5')

Ambient Condition Air Permeability, mD:

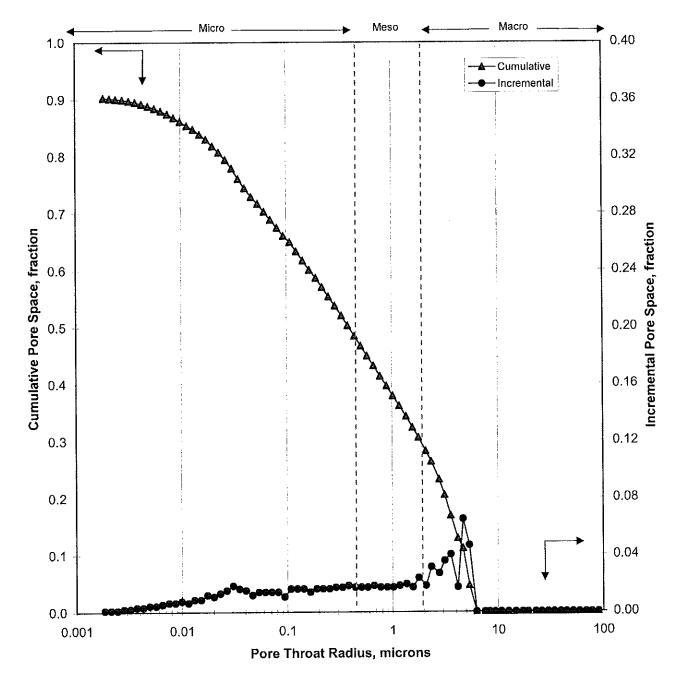
135

Depth, feet:

4697.5

Ambient Condition Porosity, fraction:

0.195



Median Pore Throat Radius, µm:

0.391

Hydrocarbon Density Gradient, psi/feet:

0.369

Water Density Gradient, psi/feet:

COMPANY:

Talisman Energy Inc.

FILE:

52132-08-6055

WELL:

J.W. Dalton #1

FORMATION:

Albian - Torok

Sample:

J.W. Dalton #1 (4697.5')

Ambient Condition Air Permeability, mD:

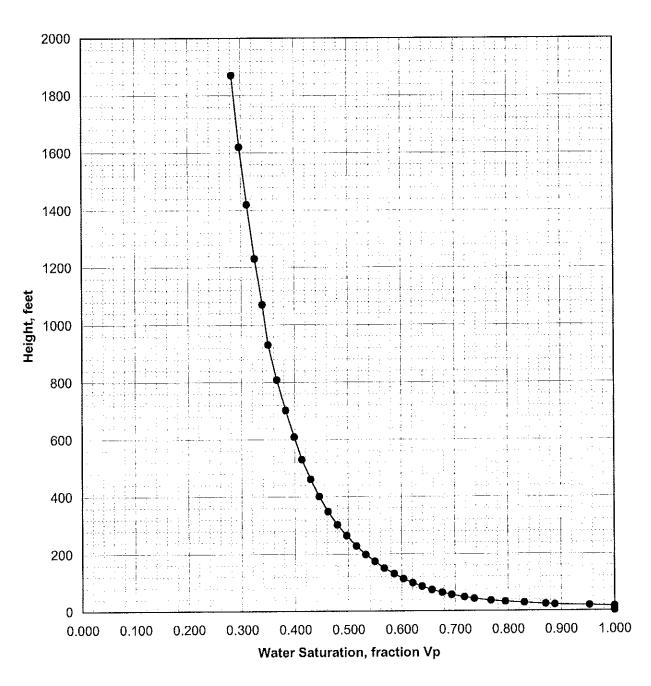
135

Depth, feet:

4697.5

Ambient Condition Porosity, fraction:

0.195



Median Pore Throat Radius, µm:

0.391

Hydrocarbon Density Gradient, psi/feet:

0.369

Water Density Gradient, psi/feet:

COMPANY:

Talisman Energy Inc.

FILE:

52132-08-6055

WELL:

J.W. Dalton #1

FORMATION:

Albian - Torok

Sample:

J.W. Dalton #1 (4697.5')

) P

Ambient Condition Air Permeability, mD:

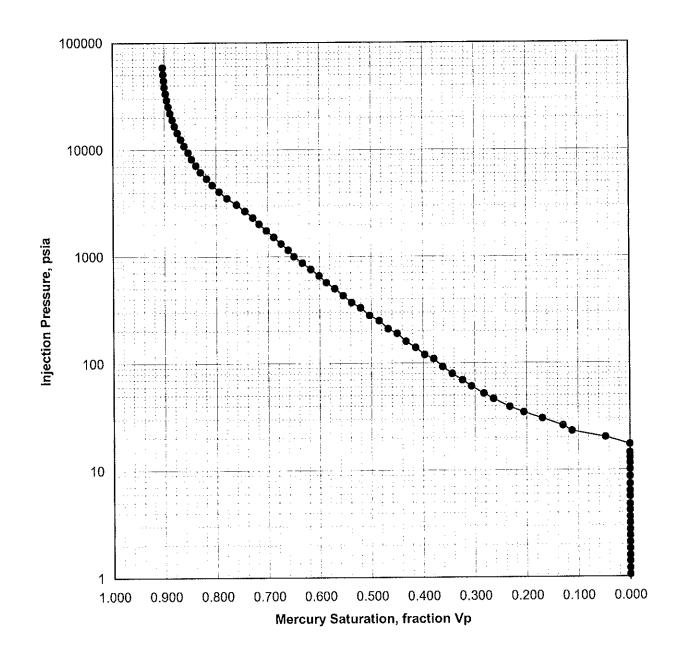
135

Depth, feet:

4697.5

Ambient Condition Porosity, fraction:

0.195



Median Pore Throat Radius, µm:

0.391

Hydrocarbon Density Gradient, psi/feet:

0.369

Water Density Gradient, psi/feet:

0.433

Company:

Talisman Energy Inc.

Sample Number:

Seabee #1 (5392')

Well:

Seabee#1

Depth, feet:

5392.0

Field:

N/A

Air Permeability, mD:

0.27 0.145

Formation:

Albian - Torok

Country: Alaska Porosity, fraction: File Number:

52132-08-6055

Injection	Mercury	1.0-Mercury	Pore		Conv	ersion to C	ther	Est'd Height, feet		
Pressure,	Saturation,	Saturation,	Radius,	j	Laboratory				ee Water	
psia	fraction	fraction	microns	Function	G-W	G-O	O-W	G-W	O-W	
0.81	0.000	1.000	133	0.000654	0.155	0,053	0.067	N/A	0.75	
1.04	0.000	1.000	104.0	0.000841	0.199	0.068	0.086	N/A	0.97	
1.20	0,000	1.000	89.8	0.00097	0.229	0.079	0.099	N/A	1.12	
1.39	0.000	1.000	77.6	0.00112	0.265	0.091	0,115	N/A	1,29	
1.58	0,000	1.000	68.4	0.00127	0.301	0.103	0,130	N/A	1.46	
1.8	0.000	1,000	59.2	0.00147	0.348	0.119	0.151	N/A	1.70	
2.1	0,000	1.000	51.8	0.00168	0,398	0.136	0.172	N/A	1.94	
2.4	0.000	1.000	44.9	0.00194	0.458	0.157	0.198	N/A	2.23	
2.8	0.000	1.000	39,00	0.00223	0.527	0.181	0.228	N/A	2.6	
3,2	0.000	1,000	33.90	0,00257	0.607	0,208	0.26	N/A	3,0	
3.6	0.000	1.000	29,90	0.00291	0.687	0.236	0.30	N/A	3.4	
4.2	0.000	1,000	25.90	0.00337	0.795	0.273	0.34	N/A	3.9	
4.8	0.000	1.000	22.70	0.00384	0.908	0.311	0.39	N/A	4.4	
5.6	0.000	1.000	19.20	0.00453	1.07	0.367	0.46	N/A	5.2	
6.3	0.000	1.000	17.10	0.00511	1.21	0.414	0.52	N/A	5.9	
7.4	0.000	1.000	14.70	0.00592	1.40	0.48	0.61	N/A	6.8	
8.6	0.000	1.000	12.50	0.00696	1.65	0.564	0.71	N/A	8.0	
10.1	0.000	1.000	10.70	0.00813	1.92	0,659	0.83	N/A	9.4 10.7	
11.5	0.000	1,000	9,38	0.00929	2.2	0.753	0.95	N/A N/A	12.0	
13.0	0.000	1.000	8.34	0.0104	2.5	0.846	1.07 1.19	N/A N/A	13.4	
14.4	0.000	1,000	7.50	0,0116 0,014	2.7 3.3	0.941 1.13	1.43	N/A	16.1	
17.4	0.000	1.000	6,220 5,330	0.014	3,9	1.32	1.7	N/A	18.8	
20.3	0,000	1.000 1.000	4.660	0.0187	4.4	1.52	1.9	N/A	21,5	
23.2	0.000 0.000	1.000	4.000 4.150	0.0107	5.0	1.7	2.1	N/A	24.1	
26.0 30.4	0.000	1.000	3,550	0.021	5.8	2.0	2.5	N/A	28.3	
34.7	0.000	1.000	3.110	0.0243	6.6	2.3	2.9	N/A	32.2	
34.7 39.2	0.000	1.000	2.760	0.0315	7,45	2.6	3.2	N/A	36.4	
46.1	0.000	1.000	2.340	0.0372	8.78	3,0	3.8	N/A	42,8	
52.1	0.020	0,980	2.080	0.0419	9.91	3.4	4.3	N/A	48.3	
60.5	0.026	0.954	1,7900	0.0487	11.5	4.0	4.98	N/A	56.1	
69.0	0.090	0.910	1.5700	0.0556	13.1	4.5	5.69	N/A	64.1	
79.0	0.164	0.836	1,3700	0.0636	15	5,16	6.51	N/A	73.3	
91.7	0.233	0.767	1.1800	0.0739	17.5	5.99	7.56	N/A	85,1	
104.6	0.285	0.715	1.0300	0.0843	19.9	6.83	8.63	N/A	97.2	
120	0.327	0.673	0.8980	0.097	22.9	7,86	9.92	N/A	112.0	
140	0.363	0,637	0.7760	0.112	26.5	9.09	11.5	N/A	129.0	
160	0,387	0.613	0.6730	0,129	30.6	10.5	13.2	N/A	149.0	
190	0.407	0.593	0,5840	0.149	35.3	12.1	15.3	N/A	172.0	
210	0.423	0.577	0.5080	0.171	40.5	13.9	17.5	N/A	197.0	
240	0,439	0.561	0.4420	0.197	46.5	15.9	20.1	N/A	226.0	
280	0.458	0.542	0.3830	0.228	53.8	18,4	23.3	N/A	262	
	0,700	V.V-TL	4,5000	V.M.V		, ,			oratories	

Company:

Talisman Energy Inc.

Sample Number:

Seabee #1 (5392')

Well:

Seabee #1

Depth, feet:

5392.0

Field:

N/A

Air Permeability, mD:

0.27

Formation:

Albian - Torok

Porosity, fraction:

0.145

Country:

Alaska

File Number:

52132-08-6055

Injection	Mercury	1.0-Mercury	Pore		Conversion to Other			Est'd Height, feet	
Pressure,	Saturation,	Saturation,	Radius,	J	Laboratory Fluid Systems, psia		Above Free Water		
psia	fraction	fraction	microns	Function	G-W	G-O	O-W	G-W	O-W
320	0.475	0.525	0.3340	0.261	61.7	21.2	26.7	N/A	301
370	0.494	0.506	0.2900	0.3	71	24.3	30.7	N/A	346
430	0.514	0.486	0.2510	0.347	82	28.1	35.5	N/A	400
490	0.535	0.465	0.2190	0.398	94.1	32.3	40.8	N/A	459
570	0.557	0.443	0.1900	0.459	108	37.2	47	N/A	529
650	0.577	0.423	0.1650	0.527	125	42.7	54	N/A	809
750	0.596	0.404	0,1430	0.608	144	49.3	62.2	N/A	700
870	0.615	0.385	0.1240	0.7	166	56.7	71.7	N/A	807
1000	0.637	0,363	0.1080	0.805	190	65.2	82.4	N/A	928
1150	0.654	0.346	0.0941	0.925	219	75	94.7	N/A	1070
1320	0.672	0.328	0.0818	1.07	252	86.3	109	N/A	1230
1520	0.689	0.311	0.0709	1.23	290	99,5	126	N/A	1420
1750	0.703	0.297	0.0617	1.41	334	114	144	N/A	1620
2020	0.719	0.281	0.0536	1.62	384	132	166	N/A	1870
2320	0.733	0.267	0.0466	1.87	442	152	191	N/A	2150
2670	0.747	0.253	0.0405	2.15	508	174	220	N/A	2480
3080	0.761	0.239	0.0351	2.48	586	201	254	N/A	2860
3530	0.776	0,224	0.0306	2.84	672	230	291	N/A	3280
4060	0.790	0.210	0.0266	3.27	774	265	335	N/A	3770
4680	0.805	0.195	0.0231	3.77	892	306	386	N/A	4350
5390	0.821	0.179	0.0201	4.34	1030	352	444	N/A	5000
6190	0.835	0.165	0.0175	4.99	1180	404	511	N/A	5750
7140	0.848	0.152	0.0152	5.75	1360	466	588	N/A	6620
8220	0.859	0.141	0.0132	6,62	1560	536	677	N/A	7620
9450	0.870	0.130	0.0114	7.61	1800	617	779	N/A	8770
10880	0.879	0.121	0.0099	8.76	2070	710	897	N/A	10100
12510	0.887	0.113	0.0086	10.1	2380	816	1030	N/A	11600
14370	0.894	0.106	0.0075	11.6	2740	938	1180	N/A	13300
16540	0.900	0.100	0.0065	13.3	3150	1080	1360	N/A	15300
19050	0.905	0.095	0.0057	15.3	3630	1240	1570	N/A	17700
21920	0.909	0.091	0.0049	17.7	4170	1430	1810	N/A	20400
25200	0.914	0.086	0.0043	20.3	4800	1650	2080	N/A	23400
28990	0.917	0.083	0.0037	23.4	5520	1890	2390	N/A	26900
33410	0.920	0.080	0.0032	26,9	6360	2180	2750	N/A	31000
38400	0.922	0.078	0.0028	30.9	7310	2510	3170	N/A	35700
44260	0.925	0,075	0.0024	35.7	8430	2890	3650	N/A	41100
50820	0.927	0.073	0.0021	40.9	9680	3320	4190	N/A	47200
58500	0.928	0.072	0.0019	47.1	11100	3820	4820	N/A	54300

COMPANY:

Talisman Energy Inc.

FILE:

52132-08-6055

WELL:

Seabee #1

FORMATION:

Albian - Torok

Sample:

Seabee #1 (5392')

Ambient Condition Air Permeability, mD:

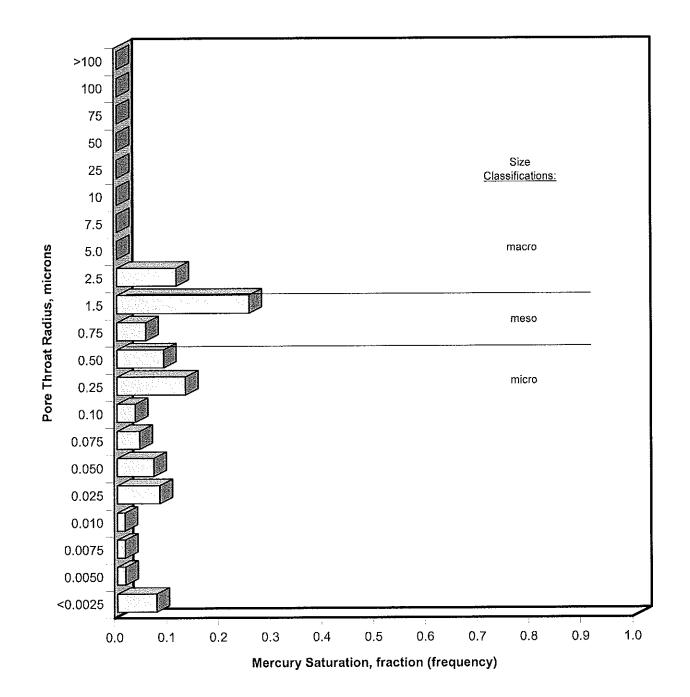
0.27

Depth, feet:

5392.0

Ambient Condition Porosity, fraction:

0.145



Median Pore Throat Radius, µm:

0.278

Hydrocarbon Density Gradient, psi/feet:

0.369

Water Density Gradient, psi/feet:

COMPANY:

Talisman Energy Inc.

FILE:

52132-08-6055

WELL:

Seabee #1

FORMATION:

Albian - Torok

Sample:

Seabee #1 (5392')

Ambient Condition Air Permeability, mD:

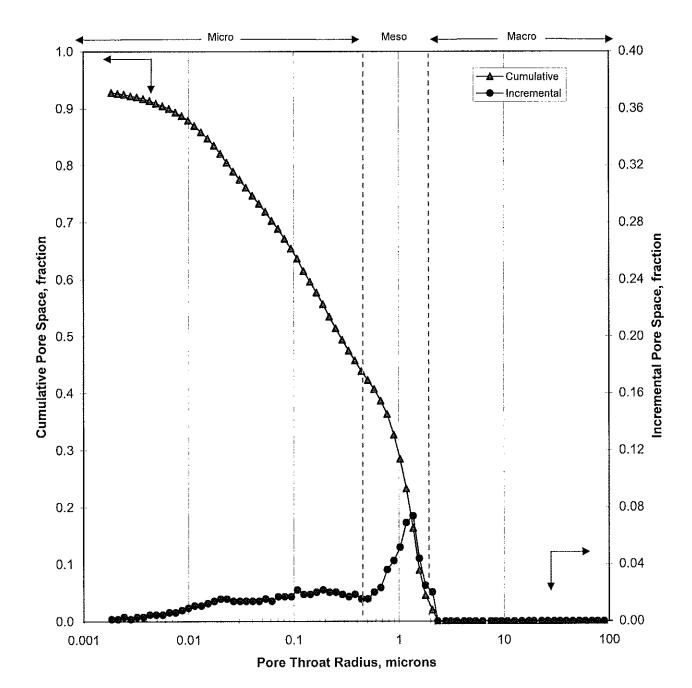
0.27

Depth, feet:

5392.0

Ambient Condition Porosity, fraction:

0.145



Median Pore Throat Radius, µm:

0.278

Hydrocarbon Density Gradient, psi/feet:

0.369

Water Density Gradient, psi/feet:

COMPANY:

Talisman Energy Inc.

FILE:

52132-08-6055

WELL:

Seabee #1

FORMATION:

Albian - Torok

Sample:

Seabee #1 (5392')

Ambient Condition Air Permeability, mD:

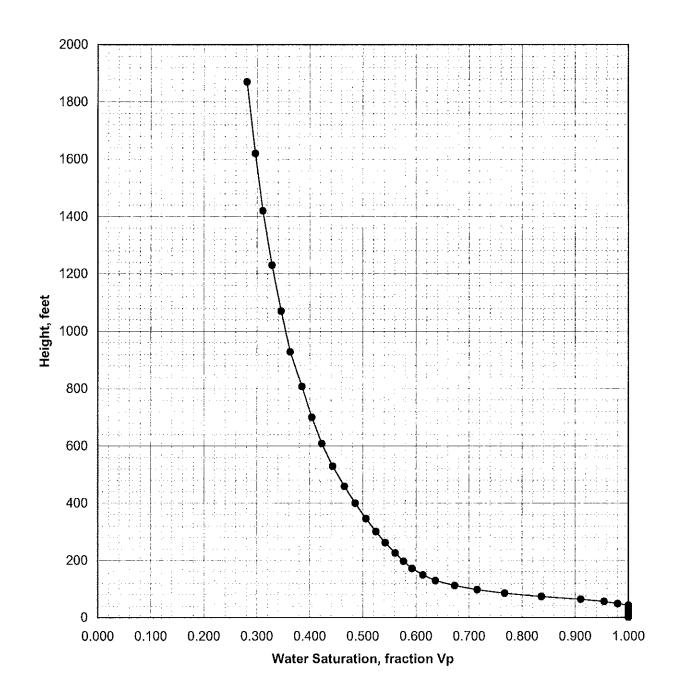
0.27

Depth, feet:

5392.0

Ambient Condition Porosity, fraction:

0.145



Median Pore Throat Radius, µm:

0.278

Hydrocarbon Density Gradient, psi/feet:

0.369

Water Density Gradient, psi/feet:

COMPANY:

Talisman Energy Inc.

FILE:

52132-08-6055

WELL:

Seabee #1

FORMATION:

Albian - Torok

Sample:

Seabee #1 (5392')

Ambient Condition Air Permeability, mD:

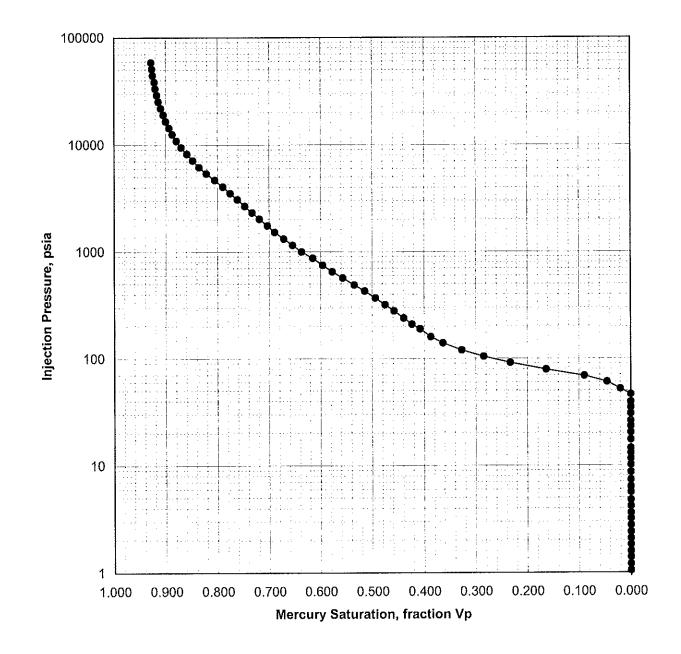
0.27

Depth, feet:

5392.0

Ambient Condition Porosity, fraction:

0.145



Median Pore Throat Radius, µm:

0.278

Hydrocarbon Density Gradient, psi/feet:

0.369

Water Density Gradient, psi/feet:

0.433

Company:

Talisman Energy Inc.

Sample Number:

Seabee #1 (5396')

Well:

Seabee#1

Depth, feet:

5396.0

Field:

N/A

Air Permeability, mD:

0.48

Formation:

Albian - Torok

Porosity, fraction: File Number:

0.087

Country:

Alaska

52132-08-6055

Injection	Mercury	1.0-Mercury	Pore	!	Conv	rersion to O	ther	Est'd Ha	ight, feet	
Pressure,	Saturation,	Saturation,	Radius,	J	Laboratory Fluid Systems, psia			Above Free Water		
psia	fraction	fraction	microns	Function	G-W	G-0	O-W	G-W	O-W	
рэга	Haction	Haddon	THETOHIS	ranottorr	<u> </u>				<u> </u>	
0.78	0.000	1.000	138	0.00108	0.149	0.051	0.065	N/A	0.73	
0.91	0.000	1.000	118.0	0.00126	0.174	0.060	0.075	N/A	0.85	
1.04	0.000	1.000	104.0	0.00144	0.199	0.068	0.086	N/A	0.97	
1.20	0,000	1.000	89.8	0.00167	0.229	0.079	0.099	N/A	1.12	
1,39	0.000	1.000	77.6	0.00193	0,265	0.091	0.115	N/A	1.29	
1.6	0,000	1.000	68.4	0,00219	0.301	0.103	0.130	N/A	1.46	
1.8	0.000	1.000	59.6	0.00251	0.345	0.118	0.149	N/A	1.68	
2.1	0.000	1.000	51.8	0.00289	0.398	0.136	0.172	N/A	1.94	
2.4	0.000	1.000	44.90	0.00333	0,458	0.157	0.198	N/A	2.2	
2,8	0.000	1.000	39.20	0.00381	0.525	0.180	0.23	N/A	2.6	
3,2	0.000	1.000	33.90	0.00441	0,607	0.208	0.26	N/A	3.0	
3.6	0.000	1.000	29.90	0.005	0.687	0.236	0,30	N/A	3.4	
4.2	0.000	1.000	25,80	0.0058	0.798	0.274	0.35	N/A	3,9	
4.8	0.000	1,000	22.70	0.0066	0,908	0.311	0.39	N/A	4.4	
5.6	0.000	1.000	19.20	0.00778	1.07	0.367	0.46	N/A	5.2	
6,3	0.000	1.000	17.10	0.00877	1.21	0.414	0.52	N/A	5,9	
7.4	0.000	1.000	14.70	0.0102	1.40	0.48	0,61	N/A	6.8	
8,6	0.000	1.000	12,50	0.012	1.65	0.564	0.71	N/A	8.0	
10.1	0.000	1,000	10.70	0.014	1.9	0.659	0.83	N/A	9.4	
11.5	0.000	1.000	9,38	0.0159	2.2	0.753	0.95	N/A	10.7	
13.0	0.000	1.000	8.33	0.018	2.5	0.847	1.07	N/A	12.0	
14.4	0,000	1.000	7.510	0.0199	2.7	0.94	1.19	N/A	13.4	
17.4	0.000	1,000	6.220	0.0241	3,3	1.14	1.4	N/A	16.1	
20.3	0.000	1.000	5.330	0.0281	3.9	1,3	1.7	N/A	18.8	
23,2	0.000	1.000	4,660	0.0321	4.4	1.5	1.9	N/A	21,5	
26.1	0.000	1.000	4.140	0.0361	5.0	1.7	2.2	N/A	24.2	
30.5	0.000	1.000	3.550	0.0421	5.8	2.0	2.5	N/A	28,3	
34.7	0.000	1.000	3.110	0.048	6.61	2.3	2.9	N/A	32.2	
39.1	0.000	1.000	2.770	0.0541	7.44	2.6	3.2	N/A	36,3	
46.3	0.000	1.000	2,330	0.0641	8.82	3.0	3.8	N/A	43.0	
52,2	0.000	1.000	2.0700	0.0722	9.94	3.4	4.3	N/A	48.4	
60.9	0.000	1.000	1.7800	0.0842	11.6	3.97	5.02	N/A	56.5	
69.5	0.000	1,000	1.5600	0.0961	13.2	4.54	5.73	N/A	64,5	
79.7	0.000	1.000	1,3600	0.11	15.2	5,2	6.57	N/A	74.0	
92.5	0.000	1,000	1.1700	0.128	17.6	6.04	7.63	N/A	85.9	
110	0.000	1,000	1.0300	0.146	20.1	6.88	8,69	N/A	97.8	
120	0.000	1.000	0.8880	0.168	23.2	7.95	10	N/A	113.0	
140	0.000	1,000	0.7720	0.194	26.7	9.15	11.6	N/A	131.0	
160	0.000	1.000	0.6660	0.224	30.9	10.6	13.4	N/A	151.0	
190	0.000	1,000	0.5800	0.258	35.5	12.2	15.4	N/A	173.0	
							17.6	N/A	198.0	
210	0.000	1.000	0.5060	0.296	40.7	14 16				
250	0.000	1.000	0.4400	0.34	46.7	16	20.2	N/A	227	

Company:

Talisman Energy Inc.

Sample Number:

Seabee #1 (5396')

Well:

Seabee #1

Depth, feet:

5396.0

Field: Formation: N/A

Air Permeability, mD:

0.48

Albian - Torok

Porosity, fraction: File Number:

0.087

Country:

Alaska

52132-08-6055

Injection	Mercury	1.0-Mercury	Pore		Conversion to Other			Est'd Height, feet	
Pressure,	Saturation,	Saturation,	Radius,	J	Laborato	ry Fluid Syst	ems, psia	Above Fr	ee Water
psia	fraction	fraction	microns	Function	G-W	G-O	O-W	G-W	O-W
280	0.000	1.000	0.3820	0,392	53.9	18.5	23.3	N/A	262
330	0.000	1.000	0.3320	0.45	62	21.2	26.8	N/A	302
370	0.000	1.000	0.2890	0.518	71.3	24.4	30.9	N/A	348
430	0.000	1.000	0.2510	0.596	82.1	28.1	35.5	N/A	400
500	0.000	1.000	0.2180	0,685	94.2	32,3	40.8	N/A	459
570	0.000	1.000	0.1900	0.789	109	37.2	47	N/A	529
660	0.000	1.000	0.1650	0.908	125	42.8	54.1	N/A	609
760	0,000	1.000	0.1420	1.05	145	49.5	62.6	N/A	705
870	0.000	1,000	0,1240	1.2	165	56.7	71.6	N/A	806
1000	0.000	1,000	0.1080	1.39	191	65.4	82.6	N/A	930
1150	0.000	1.000	0.0941	1.59	219	75	94.7	N/A	1070
1320	0.000	1.000	0.0816	1.83	252	86.5	109	N/A	1230
1520	0.000	1.000	0.0709	2.11	290	99.5	126	N/A	1420
1750	0.000	1.000	0.0618	2.42	333	114	144	N/A	1620
2010	0.000	1.000	0.0537	2.79	384	132	166	N/A	1870
2320	0.009	0.991	0.0466	3.21	441	151	191	N/A	2150
2670	0.019	0.981	0.0405	3.69	508	174	220	N/A	2480
3070	0.038	0.962	0.0352	4.25	585	201	253	N/A	2850
3540	0.053	0.947	0.0306	4.89	673	231	292	N/A	3290
4070	0.088	0.912	0.0265	5.63	775	266	336	N/A	3780
4680	0.125	0.875	0.0231	6.47	891	305	386	N/A	4350
5390	0.185	0.815	0.0201	7.45	1030	352	444	N/A	5000
6200	0.275	0.725	0.0174	8.57	1180	405	511	N/A	5750
7130	0.435	0.565	0.0152	9.87	1360	466	588	N/A	6620
8230	0.569	0.431	0.0131	11.4	1570	537	678	N/A	7630
9450	0.651	0.349	0.0114	13.1	1800	617	779	N/A	8770
10870	0.720	0.280	0.0100	15	2070	709	896	N/A	10100
12500	0.763	0.237	0.0087	17.3	2380	816	1030	N/A	11600
14380	0.795	0.205	0.0075	19.9	2740	939	1190	N/A	13400
16540	0.820	0.180	0.0065	22,9	3150	1080	1360	N/A	15300
19020	0.842	0.158	0.0057	26.3	3620	1240	1570	N/A	17700
21910	0.860	0.140	0.0049	30.3	4170	1430	1810	N/A	20400
25220	0.870	0.130	0.0043	34.9	4800	1650	2080	N/A	23400
28980	0.882	0.118	0.0037	40.1	5520	1890	2390	N/A	26900
33430	0.888	0.112	0.0032	46.2	6360	2180	2760	N/A	31100
38370	0.892	0.108	0.0028	53.1	7310	2500	3160	N/A	35600
44240	0.895	0.105	0.0024	61.2	8420	2890	3650	N/A	41100
50890	0.895	0.105	0.0021	70.4	9690	3320	4200	N/A	47300
58480	0.898	0.102	0.0019	80,9	11100	3820	4820	N/A	54300

COMPANY:

Talisman Energy Inc.

FILE:

52132-08-6055

WELL:

Seabee #1

FORMATION:

Albian - Torok

Sample:

Seabee #1 (5396')

Ambient Condition Air Permeability, mD:

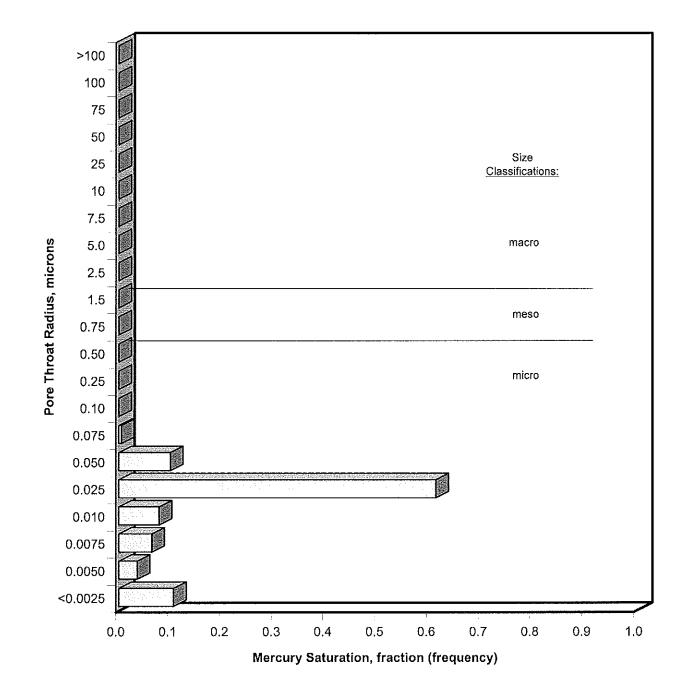
0.48

Depth, feet:

5396.0

Ambient Condition Porosity, fraction:

0.087



Median Pore Throat Radius, µm:

0.014

Hydrocarbon Density Gradient, psi/feet:

0.369

Water Density Gradient, psi/feet:

COMPANY:

Talisman Energy Inc.

FILE:

52132-08-6055

WELL:

Seabee #1

FORMATION:

Albian - Torok

Sample:

Seabee #1 (5396')

Ambient Condition Air Permeability, mD:

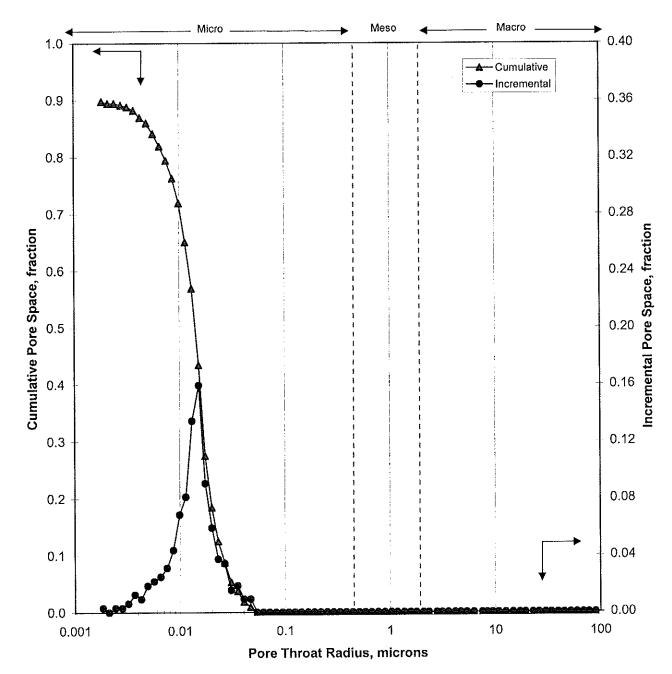
0.48

Depth, feet:

5396.0

Ambient Condition Porosity, fraction:

0.087



Median Pore Throat Radius, µm:

0.014

Hydrocarbon Density Gradient, psi/feet:

0.369

Water Density Gradient, psi/feet:

COMPANY:

Talisman Energy Inc.

FILE:

52132-08-6055

WELL:

Seabee #1

FORMATION:

Albian - Torok

Sample:

Seabee #1 (5396')

Ambient Condition Air Permeability, mD:

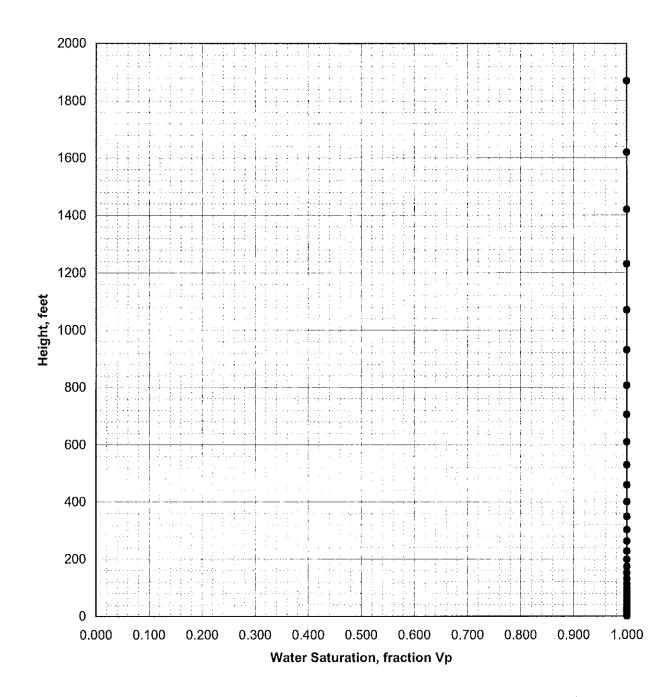
0.48

Depth, feet:

5396.0

Ambient Condition Porosity, fraction:

0.087



Median Pore Throat Radius, µm:

0.014

Hydrocarbon Density Gradient, psi/feet:

0.369

Water Density Gradient, psi/feet:

COMPANY:

Talisman Energy Inc.

FILE:

52132-08-6055

WELL:

Seabee #1

FORMATION:

Albian - Torok

Sample:

Seabee #1 (5396')

Ambient Condition Air Permeability, mD:

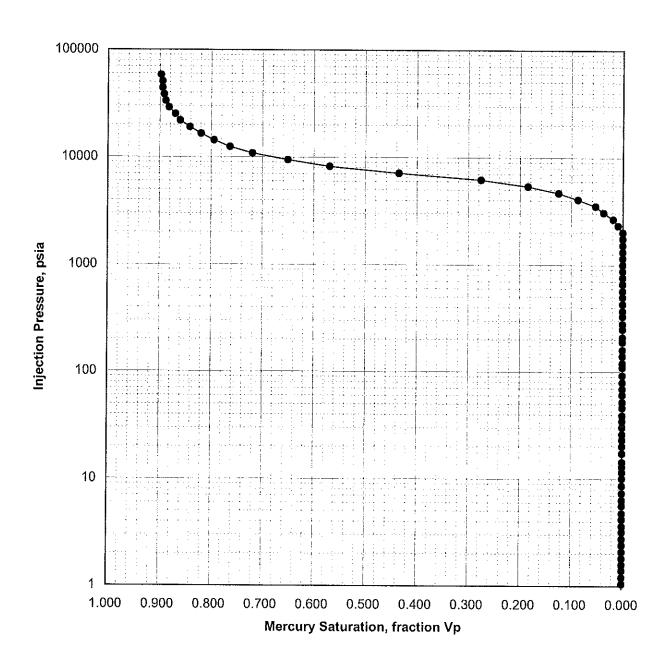
0.48

Depth, feet:

5396.0

Ambient Condition Porosity, fraction:

0.087



Median Pore Throat Radius, µm:

0.014

Hydrocarbon Density Gradient, psi/feet:

0.369

Water Density Gradient, psi/feet:

0.433

Company:

Talisman Energy Inc.

Sample Number:

Topogoruk #1 (5974')

Well:

Topogoruk #1

Depth, feet:

5974.0

Field: Formation:

N/A

Air Permeability, mD:

13.2

Albian - Torok

Porosity, fraction:

0.115

Country:

Alaska

File Number:

52132-08-6055

Injection	Mercury	1.0-Mercury	Pore		Conversion to Other Laboratory Fluid Systems, psia			Est'd Height, feet		
Pressure,	Saturation,	Saturation,	Radius,	J					ree Water	
psia	fraction	fraction	microns	Function	G-W	G-O	O-W	G-W	O-W	
0.78	0.000	1.000	138	0.00495	0.440	0.054	0.005	N1/A	0.74	
0.78	0.000	1.000	118.0	0.00495	0.149 0.174	0.051 0.060	0.065 0.075	N/A	0.71	
1.04	0.000	1.000	104.0					N/A	0.82	
1,20	0.000	1,000	89.8	0.0066	0.199	0.068	0.086	N/A	0.94	
1.39	0.000	1.000	77.6	0.00761	0.229	0.079	0.099	N/A	1.08	
1.6	0.000	1.000	68.4	0.00881	0.265	0.091	0.115	N/A	1.26	
1.8	0.000	1.000	59.6	0.01	0.301	0.103	0.130	N/A	1.42	
2.1	0.000			0.0115	0.345	0.118	0.149	N/A	1.63	
2.1		1.000	51.8	0.0132	0.398	0.136	0.172	N/A	1.88	
	0.000	1.000	44.90	0.0152	0.458	0.157	0.198	N/A	2.2	
2.8	0.000	1.000	39.20	0.0174	0.525	0.180	0.23	N/A	2,5	
3.2	0.000	1.000	33.90	0,0202	0.607	0.208	0.26	N/A	2.9	
3.6	0.000	1.000	29.90	0.0228	0.687	0.236	0.30	N/A	3,3	
4.2	0.000	1,000	25,80	0.0265	0.798	0.274	0.35	N/A	3.8	
4.8	0.000	1.000	22.70	0.0302	0.908	0.311	0.39	N/A	4.3	
5.6	0.000	1.000	19.20	0.0356	1.07	0.367	0.46	N/A	5,1	
6.3	0.000	1.000	17.10	0.0401	1.21	0.414	0.52	N/A	5.7	
7.4	0.000	1.000	14.70	0.0465	1.40	0.48	0,61	N/A	6.6	
8.6	0.000	1.000	12.50	0.0547	1.65	0.564	0.71	N/A	7.8	
10.1	0.000	1.000	10.70	0.0638	1.9	0.659	0.83	N/A	9.1	
11.5	0.000	1.000	9,38	0.0729	2.2	0.753	0.95	N/A	10.4	
13.0	0.000	1,000	8.33	0.0821	2.5	0.847	1.07	N/A	11.7	
14.4	0.000	1.000	7.510	0.0911	2.7	0.94	1,19	N/A	13.0	
17.4	0.000	1.000	6.220	0.11	3.3	1.14	1.4	N/A	15.6	
20.3	0.000	1.000	5,330	0.128	3.9	1.3	1.7	N/A	18.3	
23.2	0.000	1.000	4.660	0.147	4.4	1.5	1.9	N/A	20.9	
26.1	0.000	1.000	4.150	0.165	5.0	1.7	2.2	N/A	23.5	
30.4	0.000	1.000	3,550	0.193	5.8	2.0	2.5	N/A	27.5	
34.7	0.000	1.000	3.110	0.22	6.61	2,3	2.9	N/A	31.3	
39.1	0.000	1.000	2.770	0.247	7.44	2.6	3.2	N/A	35.2	
46.3	0.000	1.000	2,330	0.293	8.82	3.0	3.8	N/A	41.8	
52.2	0.000	1.000	2.0700	0.33	9.94	3.4	4.3	N/A	47.0	
60.9	0.000	1.000	1.7800	0.385	11.6	3.97	5.02	N/A	54.9	
69.5	0.000	1.000	1.5600	0.44	13.2	4.54	5.73	N/A	62.7	
79.7	0.000	1.000	1.3600	0.504	15.2	5.2	6.57	N/A	71.9	
92.5	0.000	1.000	1.1700	0.585	17.6	6.04	7.62	N/A	83.3	
110	0.000	1.000	1.0300	0.667	20.1	6.88	8.69	N/A	95.0	
120	0.000	1.000	0.8880	0.77	23.2	7.94	10	N/A	109.0	
140	0.000	1.000	0.7720	0.886	26.7	9.14	11.5	N/A	126.0	
160	0.000	1.000	0.6670	1.03	30.9	10.6	13.4	N/A	147.0	
190	0.000	1.000	0.5800	1.18	35.5	12.2	15.4	N/A	168.0	
210	0.000	1.000	0.5060	1.35	40.7	14	17.6	N/A	192.0	
250	0,000	1.000	0.4400	1.55	46.7	16	20.2	N/A	221	
					1411	, ~	& V . L	131/1	<u> </u>	

Company:

Talisman Energy Inc.

Sample Number:

Topogoruk #1 (5974')

Well:

Topogoruk #1

Depth, feet:

Field:

N/A

Air Permeability, mD:

5974.0

Formation:

Albian - Torok

Porosity, fraction:

13.2

Country:

0.115

Alaska

File Number:

52132-08-6055

Injection	Mercury	1.0-Mercury	Pore		Conversion to Other		Est'd Height, feet		
Pressure,	Saturation,	Saturation,	Radius,	J	Laboratory Fluid Systems, psia		Above Free Wate		
psia	fraction	fraction	microns	Function	G-W	G-0	O-W	G-W	O-W
<u> </u>		<u>_</u>							
280	0.000	1.000	0.3820	1.79	53,9	18.5	23.3	N/A	255
330	0.000	1.000	0,3320	2,06	62	21.2	26.8	N/A	293
370	0.027	0.973	0.2890	2.37	71.3	24.4	30.9	N/A	338
430	0.086	0.914	0.2510	2.73	82	28.1	35.5	N/A	388
490	0.278	0.722	0.2190	3,13	94.1	32.3	40.8	N/A	446
570	0.346	0.654	0.1900	3.6	108	37.2	47	N/A	514
660	0.424	0.576	0.1650	4.15	125	42.8	54	N/A	591
760	0.477	0.523	0.1430	4.79	144	49.5	62.5	N/A	684
870	0.518	0.482	0.1250	5.49	165	56.6	71.5	N/A	782
1000	0.557	0.443	0.1080	6.33	190	65.3	82.5	N/A	902
1150	0.590	0.410	0.0942	7.26	218	74.9	94.6	N/A	1030
1320	0.618	0.382	0.0817	8.37	252	86.4	109	N/A	1190
1520	0.647	0.353	0.0710	9,63	290	99.4	126	N/A	1380
1750	0.674	0.326	0.0618	11.1	333	114	144	N/A	1570
2010	0.694	0,306	0.0537	12.7	383	131	166	N/A	1820
2320	0.717	0.283	0.0466	14.7	441	151	191	N/A	2090
2670	0.735	0.265	0.0405	16.9	508	174	220	N/A	2410
3070	0.754	0.246	0.0352	19.4	585	200	253	N/A	2770
3530	0.770	0.230	0.0306	22.4	673	231	291	N/A	3180
4070	0.786	0.214	0.0266	25.8	775	266	336	N/A	3670
4680	0.805	0.195	0.0231	29.6	890	305	385	N/A	4210
5390	0.821	0.179	0.0201	34.1	1030	352	444	N/A	4860
6200	0,838	0.162	0.0174	39.2	1180	404	511	N/A	5590
7130	0.852	0.148	0.0152	45.1	1360	466	588	N/A	6430
8220	0.864	0.136	0.0131	52	1570	537	678	N/A	7420
9450	0.874	0.126	0.0114	59.8	1800	617	779	N/A	8520
10870	0.885	0.115	0.0100	68.7	2070	709	896	N/A	9800
12490	0.893	0.107	0.0087	79	2380	816	1030	N/A	11300
14380	0.901	0.099	0.0075	91	2740	939	1190	N/A	13000
16540	0.909	0.091	0.0065	105	3150	1080	1360	N/A	14900
19020	0.915	0.085	0.0057	120	3620	1240	1570	N/A	17200
21910	0.922	0.078	0.0049	139	4170	1430	1810	N/A	19800
25220	0.926	0.074	0.0043	160	4800	1650	2080	N/A	22700
28980	0.930	0,070	0.0037	183	5520	1890	2390	N/A	26100
33430	0,934	0.066	0.0032	211	6360	2180	2760	N/A	30200
38370	0.934	0,066	0.0028	243	7300	2500	3160	N/A	34600
44240	0.938	0.062	0.0024	280	8420	2890	3650	N/A	39900
50890	0,938	0.062	0.0021	322	9690	3320	4200	N/A	45900
58480	0.942	0,058	0.0019	370	11100	3820	4820	N/A	52700

COMPANY:

Talisman Energy Inc.

FILE:

52132-08-6055

WELL:

Topogoruk #1

FORMATION:

Albian - Torok

Sample:

Topogoruk #1 (5974')

Ambient Condition Air Permeability, mD:

13.2

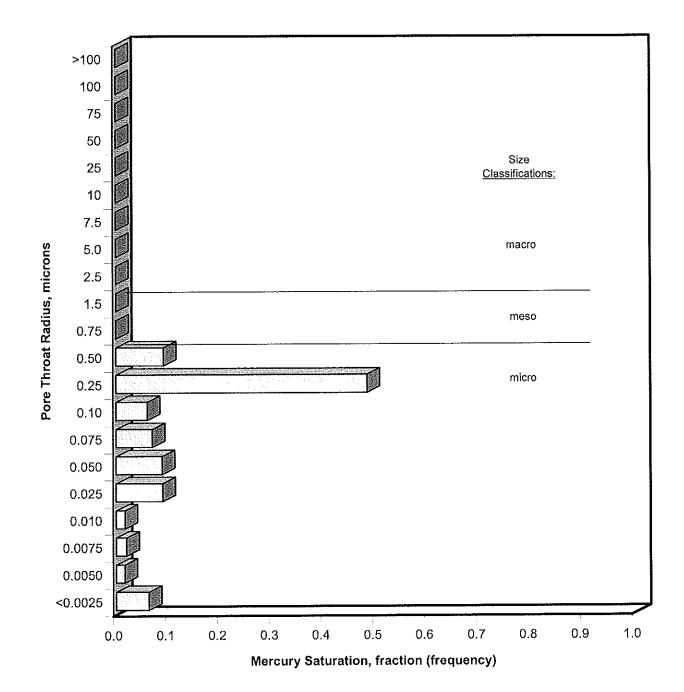
Depth, feet:

5974.0



Ambient Condition Porosity, fraction:

0.115



Median Pore Throat Radius, µm:

0.133

Hydrocarbon Density Gradient, psi/feet:

0.366

Water Density Gradient, psi/feet:

COMPANY:

Talisman Energy Inc.

FILE:

52132-08-6055

WELL:

Topogoruk #1

FORMATION:

Albian - Torok

Sample:

Topogoruk #1 (5974')

Ambient Condition Air Permeability, mD:

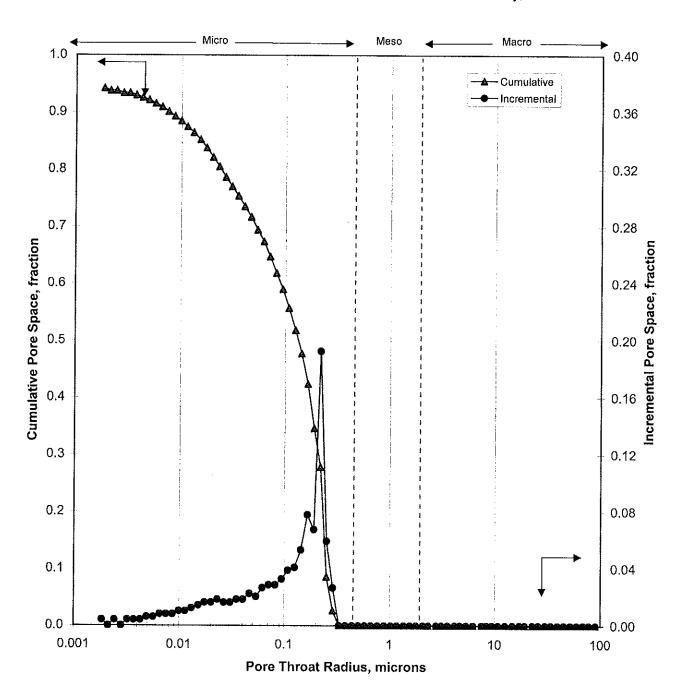
13.2

Depth, feet:

5974.0

Ambient Condition Porosity, fraction:

0.115



Median Pore Throat Radius, µm:

0.133

Hydrocarbon Density Gradient, psi/feet:

0.366

Water Density Gradient, psi/feet:

COMPANY:

Talisman Energy Inc.

FILE:

52132-08-6055

WELL:

Topogoruk #1

FORMATION:

Albian - Torok

Sample:

Topogoruk #1 (5974')

Ambient Condition Air Permeability, mD:

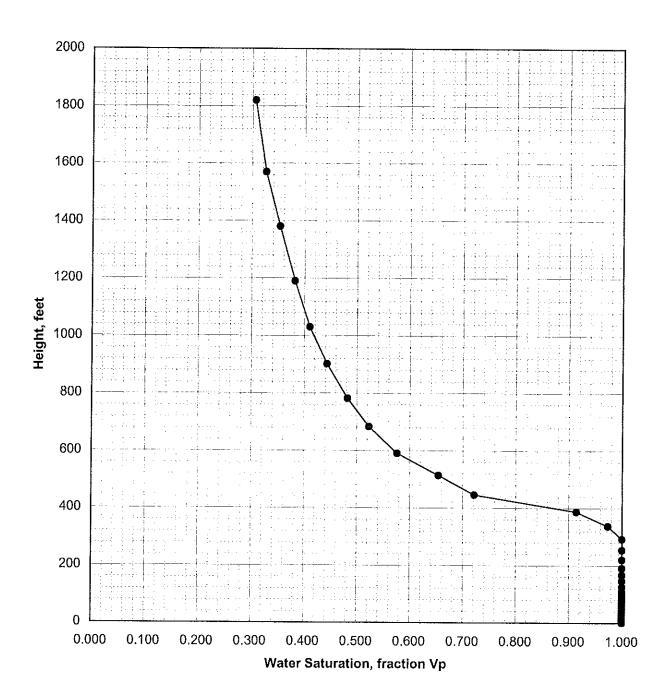
13.2

Depth, feet:

5974.0

Ambient Condition Porosity, fraction:

0.115



Median Pore Throat Radius, µm:

0.133

Hydrocarbon Density Gradient, psi/feet:

0.366

Water Density Gradient, psi/feet:

COMPANY:

Talisman Energy Inc.

FILE:

52132-08-6055

WELL:

Topogoruk #1

FORMATION:

Albian - Torok

Sample:

Topogoruk #1 (5974')

Ambient Condition Air Permeability, mD:

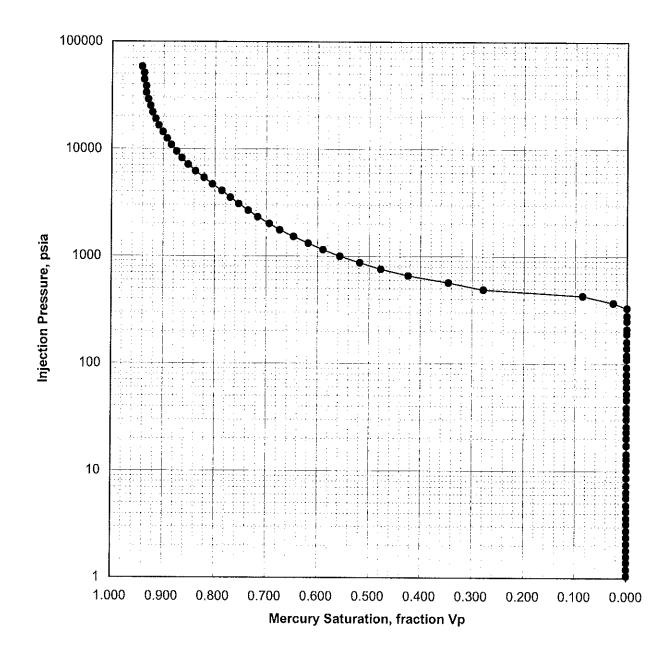
13.2

Depth, feet:

5974.0

Ambient Condition Porosity, fraction:

0.115



Median Pore Throat Radius, µm:

0.133

Hydrocarbon Density Gradient, psi/feet:

0.366

Water Density Gradient, psi/feet:

0.431



Core Laboratories Canada Ltd.



PERMIT TO PRACTICE CORE LABORATORIES CANADA LTD.

Signature

)ate _____

PERMIT NUMBER: P 3607

The Association of Professional Engineers, Geologists and Geophysicists of Alberta