Public-data File 91-22kk

NATIONAL URANIUM RESOURCE EVALUATION GEOCHEMICAL DATA FOR STREAM- AND LAKE-SEDIMENT SAMPLES IN THE TALKEETNA MOUNTAINS QUADRANGLE, ALASKA

by

M.A. Wiltse

Alaska Division of Geological & Geophysical Surveys

December 1990

THIS REPORT HAS NOT BEEN REVIEWED FOR TECHNICAL CONTENT (EXCEPT AS NOTED IN TEXT) OR FOR CONFORMITY TO THE EDITORIAL STANDARDS OF DGGS.

794 University Avenue, Suite 200 Fairbanks, Alaska 99709-3645

NATIONAL URANIUM RESOURCE EVALUATION GEOCHEMICAL DATA FOR STREAM- AND LAKE-SEDIMENT SAMPLES IN THE TALKEETNA MOUNTAINS QUADRANGLE, ALASKA

by M.A. Wiltse

INTRODUCTION

Purpose:

In December of 1990 the Alaska Division of Geological and Geophysical Surveys (ADGGS) began a mineral resource evaluation of those lands still available for state selection under the Alaska Statehood Act. As part of that process ADGGS is reviewing the stream- and lake-sediment geochemical data generated during the U.S. Department of Energy, National Uranium Resource Evaluation (NURE) program.

This Public-data File has been released so that a summary of that data is available to interested persons. This publication has not been formally reviewed for technical accuracy or for conformity to the editorial standards of ADGGS.

Scope of data:

ADGGS has reviewed NURE geochemical data for the following 1:250,000 quadrangles:

| Anchorage | ANC |
|-------------------|-----|
| Baird Mountains | XBM |
| Beaver | BVR |
| Bendeleben | BEN |
| Bering Glacier | XBG |
| Bettles | BET |
| Big Delta | XBD |
| Black River | BLR |
| Candle | CAN |
| Chandalar | CHN |
| Charley River | CHR |
| Circle | CIR |
| Eagle | EAG |
| Gulkana | GUL |
| Healy | HEA |
| Hughes | HUG |
| Iditarod | IDT |
| Kateel River | KAT |
| Lime Hills | LIM |
| Livengood | LIV |
| Medfra | MED |
| Melozitna | MLZ |
| Misheguk Mountain | MIS |
| Mount Hayes | XMH |
| Nabesna | NAB |
| | |

| Nome | NOM |
|-------------------------|-----|
| Norton Bay | NOB |
| Nulato | NUT |
| Phillip Smith Mountains | PSM |
| Point Hope | XPH |
| Point Lay | XPL |
| Ruby | RUB |
| Selawik | SLK |
| Shungnak | SHU |
| Sleetmute | SLT |
| Solomon | SOL |
| Talkeetna Mountains | TLM |
| Tanacross | TNX |
| Тапала | TAN |
| Teller | TEL |
| Umiat | UMI |
| Unalakleet | UKT |
| Utukok River | XUR |
| Valdez | VAL |
| Wiseman | WIS |
| | |

Limitations of data:

Our review has been limited to the following elements: Ag, As, Au, Ba, Be, Bi, Cd, Co, Cr, Cu, Fe, La, Mn, Mo, Ni, Pb, Sb, Sn, Ti, U, U/Th, V, W, Zn

The Nure data set also contains analyses for: Al, Ca, Ce, Cl, Cs, Dy, Eu, Hf, K, Li, Lu, Mg, Na, Nb, Rb, Sc, Sm, Sr, Ta, Tb, Th, Yb, Zr. These data have not been analyzed in the present study.

Because of the procedures used in generating the initial chemical analyses, the NURE geochemical data set has severe limitations. Many elements were determined at only a few sample sites resulting in many samples having incomplete data coverage. The detection limit for many elements is high, making those data of limited effectiveness in delineating mineral resources. Regardless of these and other shortcomings, however, the NURE data do provide information concerning mineralization in many poorly accessible parts of Alaska.

Contents:

This Public-data File (PDF), and the PDF's for the above listed quadrangles, contain a columnar ASCII file on a 5 1/4" high density floppy disk that includes: sample number, replicate code, sample type code, latitude, longitude, and the complete set of elemental analyses available for each sample in the quadrangle. These data are consistently ordered in the file as shown below:

Sample number, Replicate code, Latitude, Longitude, Sample-type code, U Ag Bi Cd Cu Nb Ni Pb Sn W As Zr Mo Be Li Al Au Ba Ca Ce Cl Co Cr Cs Dy Eu Fe Hf K La Lu Mn Mg Na Rb Sb Sc Sm Sr Ta Tb Th Ti V Yb Zn U/Th

All values are entered as parts per million. The data file bears a three letter identification and the extension "ASC" (eg. EAG.ASC for the Eagle Quadrangle data file).

A sample replicate code of "0" indicates that the sample is the initial sample taken at a site and is the code found for most samples. Subsequent samples collected from the same site have successively

higher integer designations. Sample type codes range from "01" to "99". The definition of these codes is found in Appendix A "Key to Sample Types".

Within the elemental analysis fields of a sample, values of -999 indicate that no analyses was attempted for that element. Other negative numbers (eg. -5) in an elemental analysis field of a record indicate that the element was not detected at a level equal to the absolute value of the negative number tabulated.

TREATMENT OF DATA

Elements:

Although all the elemental NURE data available for a quadrangle is included in the digital ASCII file supplied with this PDF, only a 24 element subset of data was analyzed for this PDF: Ag, As, Au, Ba, Be, Bi, Cd, Co, Cr, Cu, Fe, La, Mn, Mo, Ni, Pb, Sb, Sn, Ti, U, U/Th, V, W, Zn.

Grouping of data:

The majorith of the Alaska Nure geochemical data is derived from stream sediment or lake sediment samples. In any data sets, however, have a few samples that are subtypes of these two fundamental sample groups. For the purpose of the data review released in this PDF, all subtype samples have been recoded to either the stream sediment type or the lake sediment type, whichever type they most closely resembled. We estimate that less than 1 percent of the samples encountered in this review were recoded.

Following sample-type recoding, brief summary statistics were calculated separately for the stream sediment samples (type = 12) and for the lake sediment samples (type = 13). These statistics provide a quick reference to the number of samples that have analytical values exceeding the detection limit and provide an indication of the geochemical dispersion of the elements for each sample type.

Single-element Pseudomaps of the data have been made that show the location of all samples having analytical values greater than the mean. This was accomplished by separately standardizing the data for each sample type, recoding all standard scores that were less-than-or-equal-to-zero to zero and then plotting a symbol at each sample site, the size of which is proportional to the elemental standardized value (Z-score) at that sample site. Because Z-scores are measures of standard deviation, this procedure results in a psuedomap with varying symbol size that directly reflects how far a sample's element content is above the mean. The larger symbols correspond to element values that are farthest above the mean value for the element in question. A Symbol-size key is provided in figure 1 which indicates the symbol size for element abundances from 1 to 6 standard deviations above the mean.

THE FOLLOWING RESULTS ARE FOR:

TYPE = 12.000

TOTAL OBSERVATIONS: 162

| | U | AG | ВІ | CD | CU |
|-----------------|------------------|-----------------|------------------|----------------|------------------|
| N OF CASES | 162 | 0 | 4 | 2 | 133 |
| MINIMUM | 0.200 | • | 5.000 | 5.000 | 10.000 |
| MAXIMUM MEAN | 11.660 1.923 | • | 6.000 5.500 | 5.000 | 170.000 |
| STANDARD DEV | 1.979 | • | 0.577 | 5.000 0.000 | 52.842 27.852 |
| | _,,,, | • | 0.377 | 0.000 | 27:032 |
| | NI | PB | SN | W | AS |
| N OF CASES | 83 | 27 | 5 | 4 | 12 |
| MINIMUM | 16.000 | 5.000 | 10.000 | 16.000 | 7.000 |
| MAXIMUM MEAN | 133.000 | 54.000 | 79.000 | 31.000 | 34.000 |
| STANDARD DEV | 36.157 19.970 | 10.556 9.593 | 26.400 29.746 | 21.000 | 17.083 |
| STANDARD DEV | 19.370 | 9.593 | 29.746 | 6.880 | 8.163 |
| | MO | BE | AU | ВА | со |
| N OF CASES | 0 | 61 | 2 | 115 | 157 |
| MINIMUM | | 1.000 | 0.540 | 211.000 | 2.000 |
| MAXIMUM | • | 4.000 | 0.960 | 1443.000 | 41.700 |
| MEAN | • | 1.787 | 0.750 | 584.957 | 19.106 |
| STANDARD DEV | • | 0.897 | 0.297 | 239.963 | 8.514 |
| | CR | FE | MN | SB | TI |
| N OF CASES | 149 | 162 | 162 | 5 | 160 |
| MINIMUM | 13.000 | 10250.000 | 287.000 | 2.000 | 996.000 |
| MAXIMUM | 251.000 | 121400.000 | 3878.000 | 5.000 | 13690.000 |
| MEAN | 86.094 | 55510.679 | 1174.049 | 4.200 | 5017.075 |
| STANDARD DEV | 53.494 | 19628.237 | 459.148 | 1.304 | 2136.270 |
| | V | ZN | UTH | LA | |
| N OF CASES | 161 | 72 | 103 | 80 | |
| MINIMUM | 26.000 | 58.000 | 0.253 | 9.000 | |
| MAXIMUM | 478.000 | 442.000 | 1.320 | 126.000 | |
| MEAN | 164.379 | 157.250 | 0.570 | 25.175 | |
| STANDARD DEV | 74.569 | 69.664 | 0.199 | 18.523 | |

THE FOLLOWING RESULTS ARE FOR:

TYPE = 13.000

TOTAL OBSERVATIONS: 464

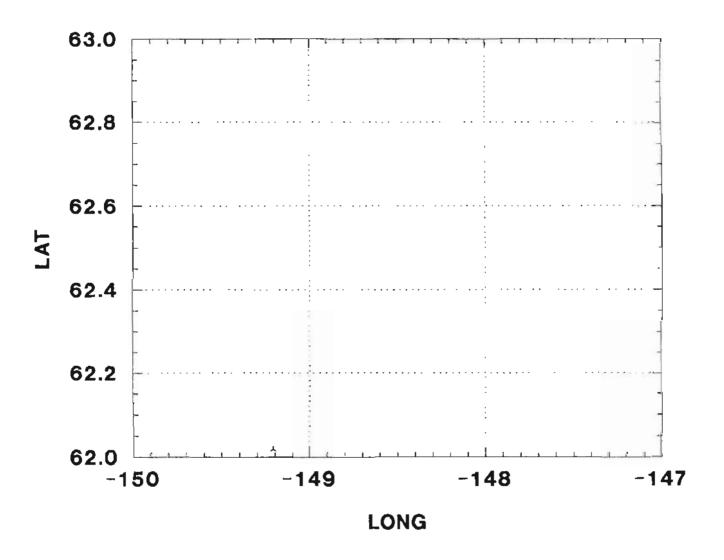
| | ŭ | AG | ві | CD | CU |
|-----------------|------------------|----------------|------------------|----------|-----------------|
| | O | AG | DI | СБ | CU |
| N OF CASES | 464 | 2 | 7 | 0 | 423 |
| MINIMUM | 0.170 | 5.000 | 5,000 | | 11.000 |
| MAXIMUM | 59.140 | 14.000 | 7.000 | • | 278.000 |
| MEAN | 2.751 | 9.500 | 5.714 | | 43.201 |
| STANDARD DEV | 4.976 | 6.364 | 0.756 | • | 30.295 |
| | NI | PB | SN | W | AS |
| W OF GRORE | 170 | 100 | | _ | |
| N OF CASES | 170 | 127 | 12 | 3 | 51 |
| MINIMUM | 15.000 | 5.000 | 10.000 | 15.000 | 5.000 |
| MAXIMUM MEAN | 121.000 | 39.000 | 84.000 | 18.000 | 59.000 |
| STANDARD DEV | 32.400 19.721 | 9.283 5.546 | 31.833 25.612 | 16.000 | 12.176 9.779 |
| STANDARD DEV | 19.721 | 5.546 | 25.612 | 1.732 | 9.779 |
| | MO | BE | AU | BA | со |
| N OF CASES | 0 | 109 | 1 | 248 | 273 |
| MINIMUM | | 1.000 | 0.580 | 233.000 | 1.900 |
| MUMIXAM | 4 | 5.000 | 0.580 | 1915.000 | 44.400 |
| MEAN | | 1.798 | 0.580 | 641.827 | 13.101 |
| STANDARD DEV | • | 0.743 | | 219.382 | 8.073 |
| | CR | FE | MN | SB | TI |
| N OF CASES | 242 | 443 | 464 | 0 | 301 |
| MINIMUM | 20.000 | 1423.000 | 71.000 | | 1054.000 |
| MAXIMUM | 337.000 | 155900.000 | 4503.000 | | 8432.000 |
| MEAN | 73.628 | 28543.009 | 589.196 | • | 3535.322 |
| STANDARD DEV | 44.157 | 19629.914 | 410.984 | | 1394.130 |
| | | | | | |
| | V | ZN | UTH | LA | |
| N OF CASES | 428 | 142 | 231 | 92 | |
| MINIMUM | 13.000 | 42.000 | 0.266 | 11.000 | |
| MUMIXAM | 421.000 | 444.000 | 16.428 | 172.000 | |
| MEAN | 89.902 | 165.937 | 0.788 | 30.913 | |
| STANDARD DEV | 59.791 | 65.542 | 1.257 | 19.714 | |

Figure 1. Symbol-size key for single element pseudomaps indicating the size of plotted symbols for values that are from 1 to 6 standard deviations above the mean.

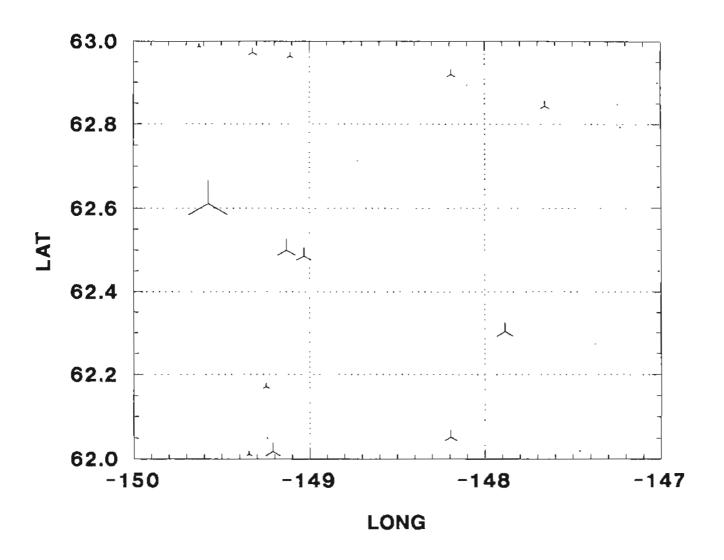


1 2 3 4 5 6
STANDARD DEVIATIONS ABOVE THE MEAN

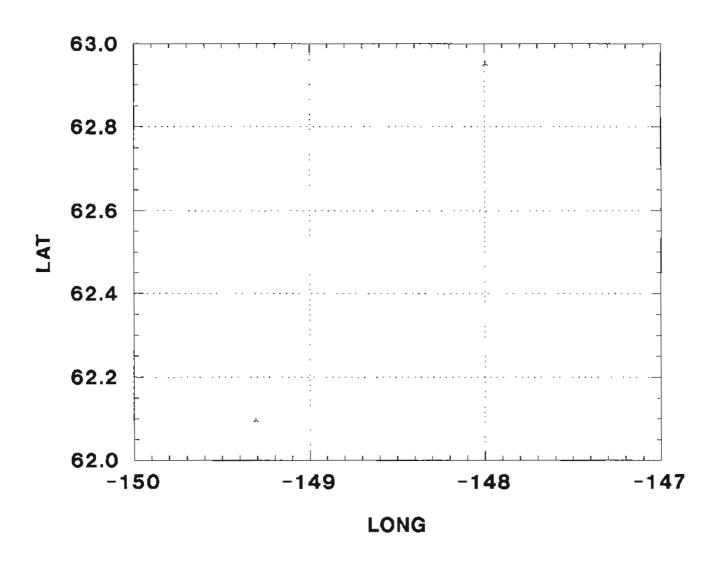
TLMZMAP NURE DATA FOR AG



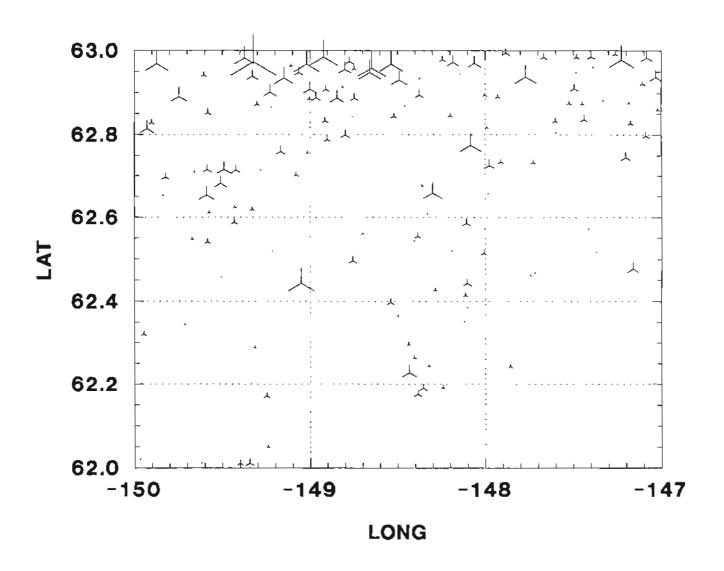
TLMZMAP NURE DATA FOR AS



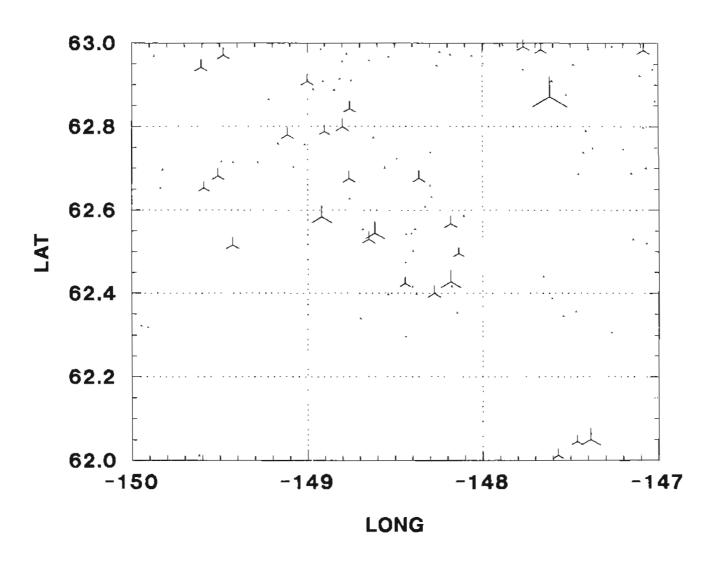
TLMZMAP NURE DATA FOR AU



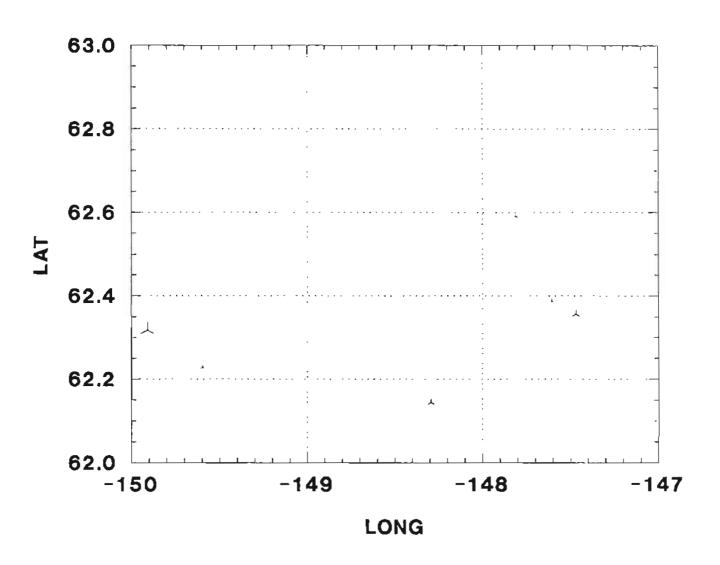
TLMZMAP NURE DATA FOR BA



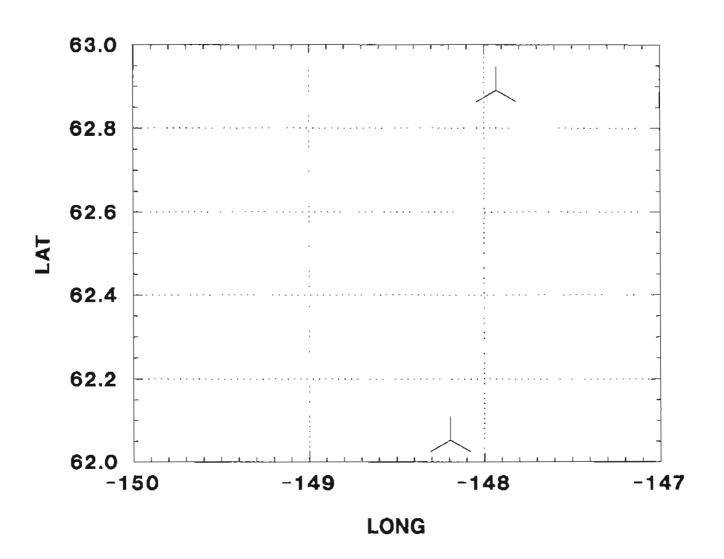
TLMZMAP NURE DATA FOR BE



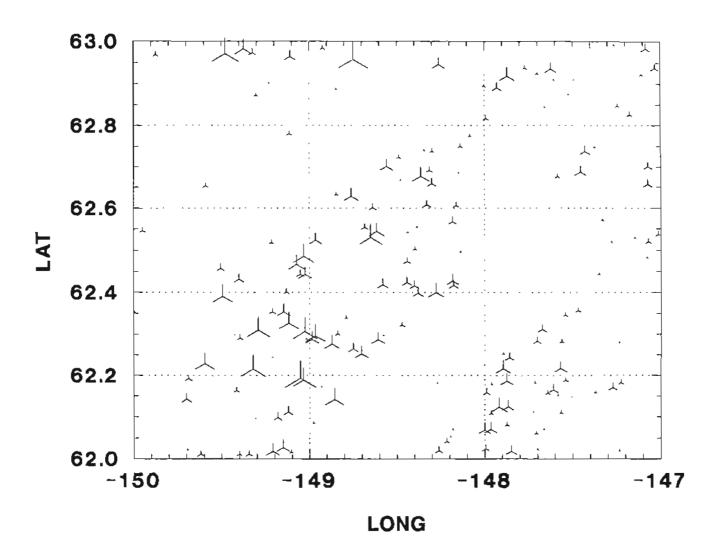
TLMZMAP NURE DATA FOR BI



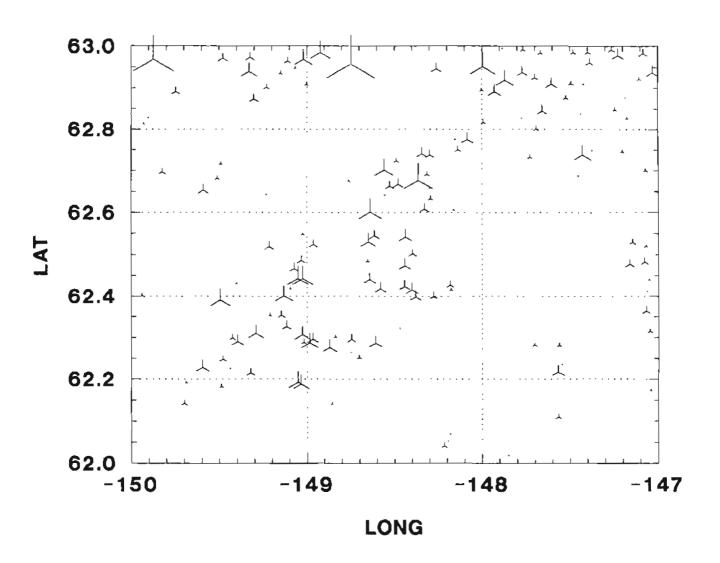
TLMZMAP NURE DATA FOR CD



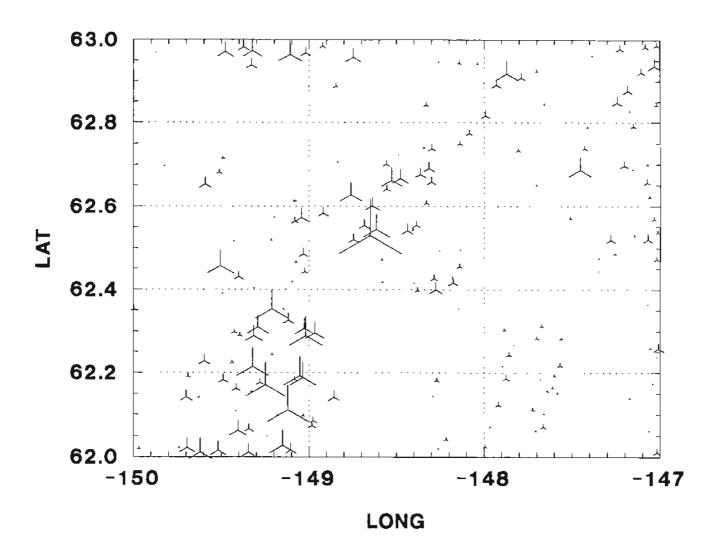
TLMZMAP NURE DATA FOR CO



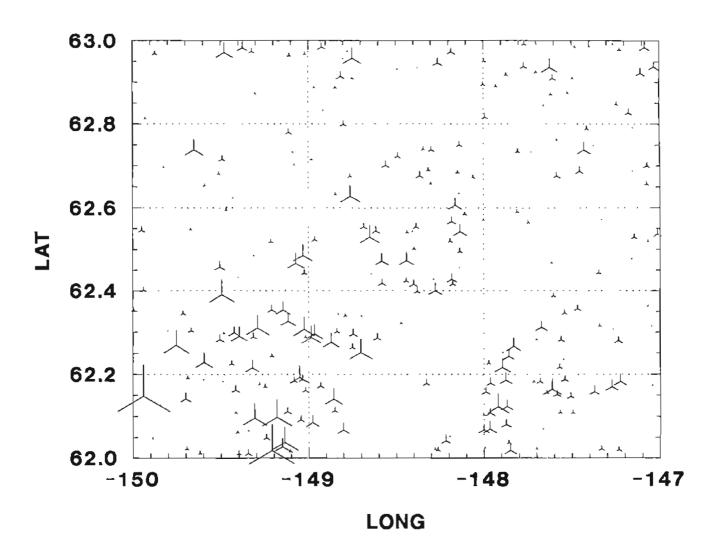
TLMZMAP NURE DATA FOR CR



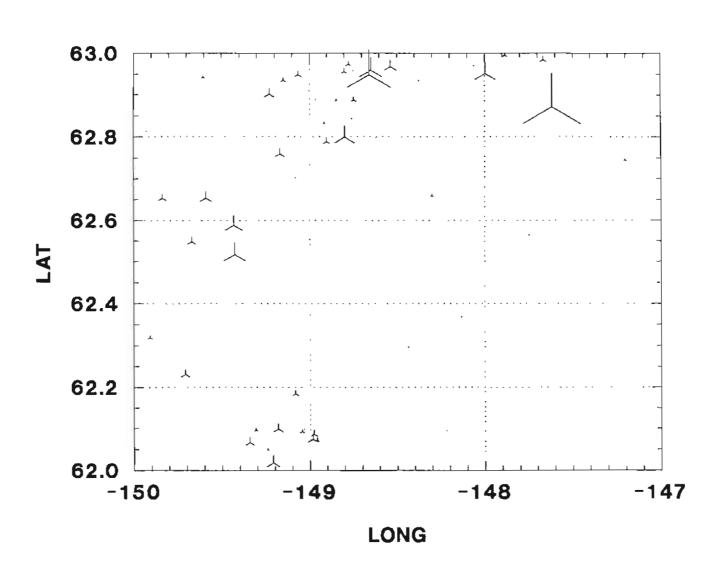
TLMZMAP NURE DATA FOR CU



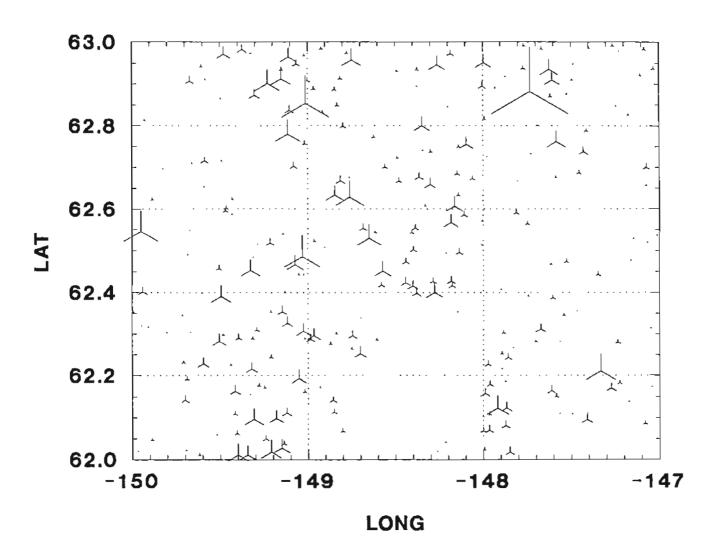
TLMZMAP NURE DATA FOR FE



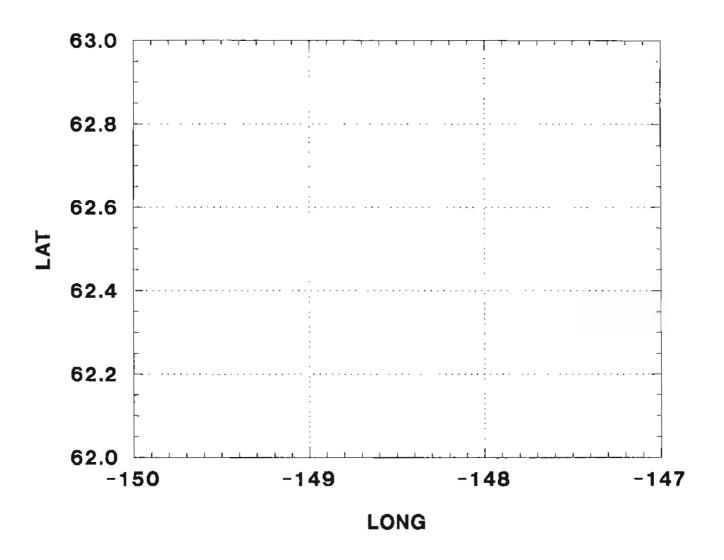
TLMZMAP NURE DATA FOR LA



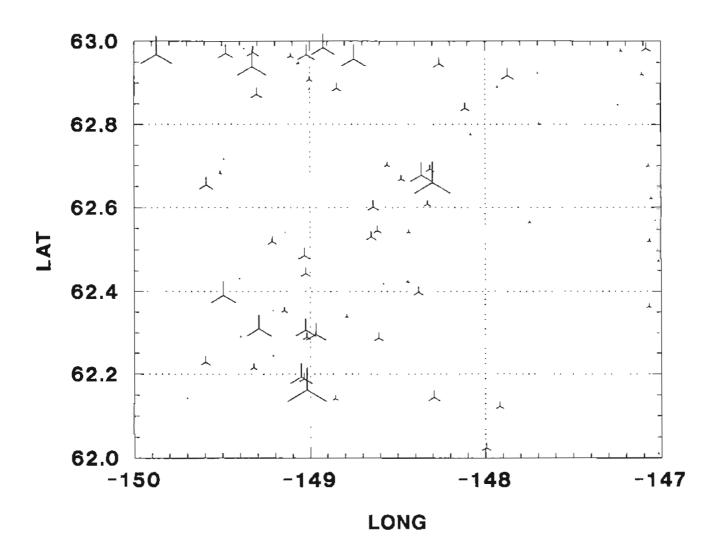
TLMZMAP NURE DATA FOR MN



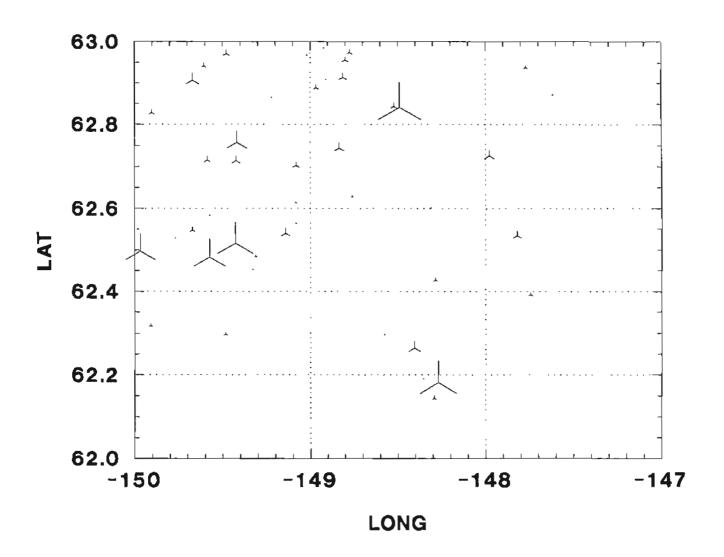
TLMZMAP NURE DATA FOR MO



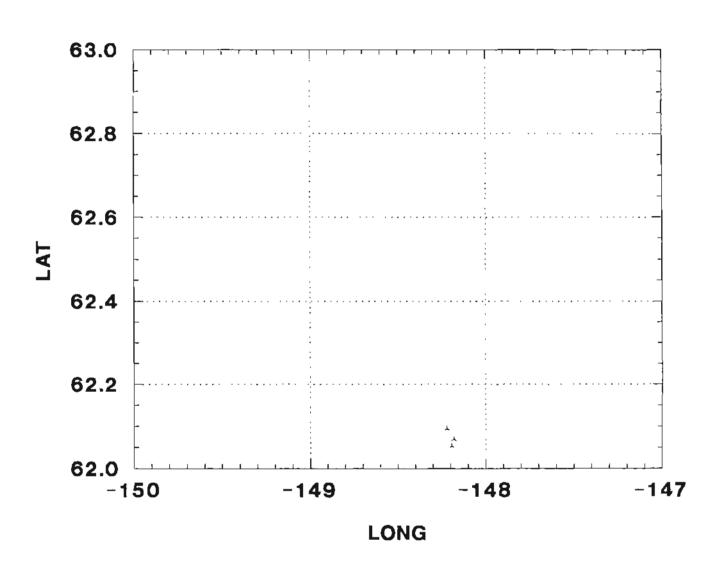
TLMZMAP NURE DATA FOR NI



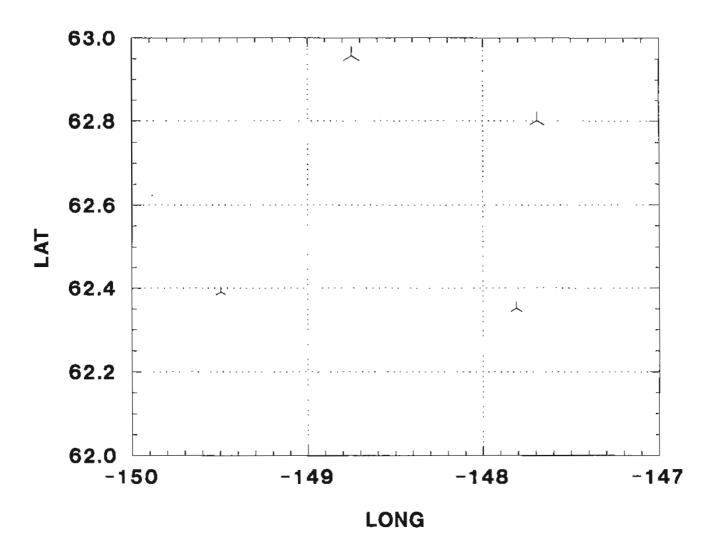
TLMZMAP NURE DATA FOR PB



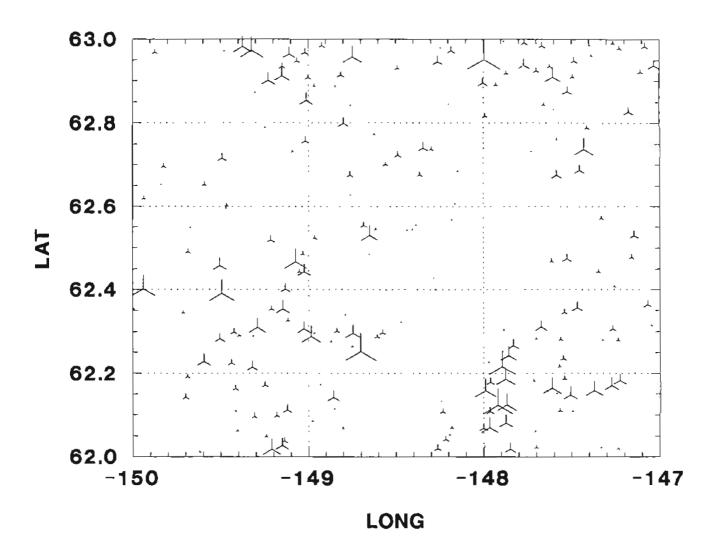
TLMZMAP NURE DATA FOR SB



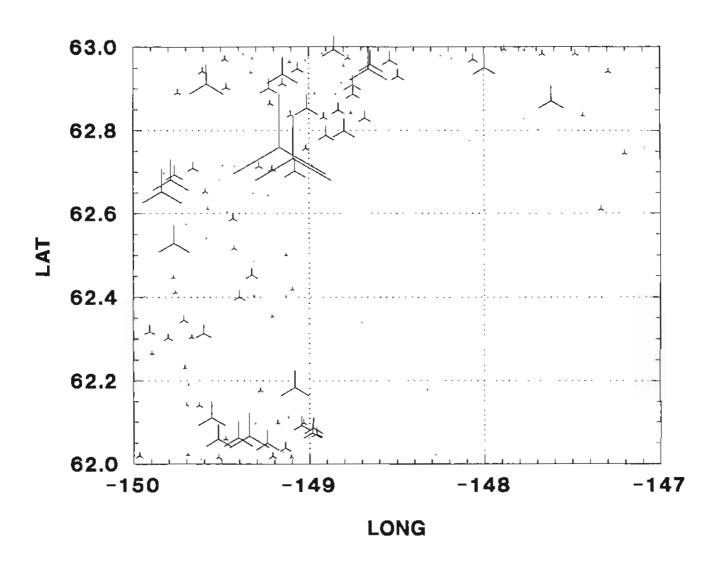
TLMZMAP NURE DATA FOR SN



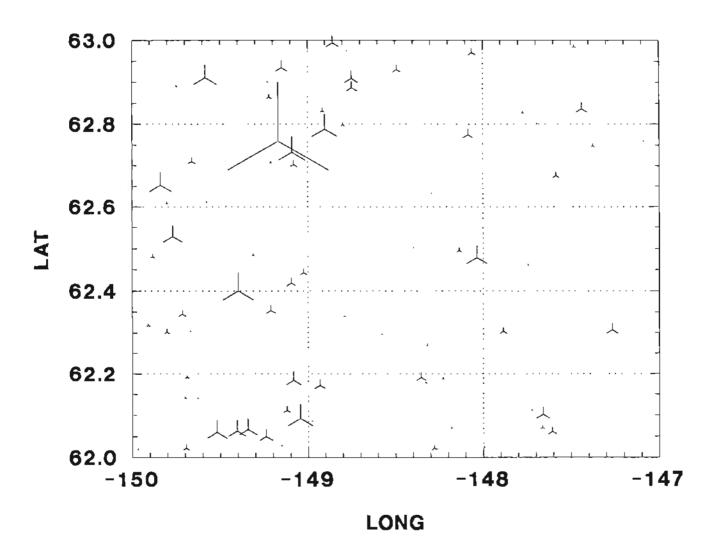
TLMZMAP NURE DATA FOR TI



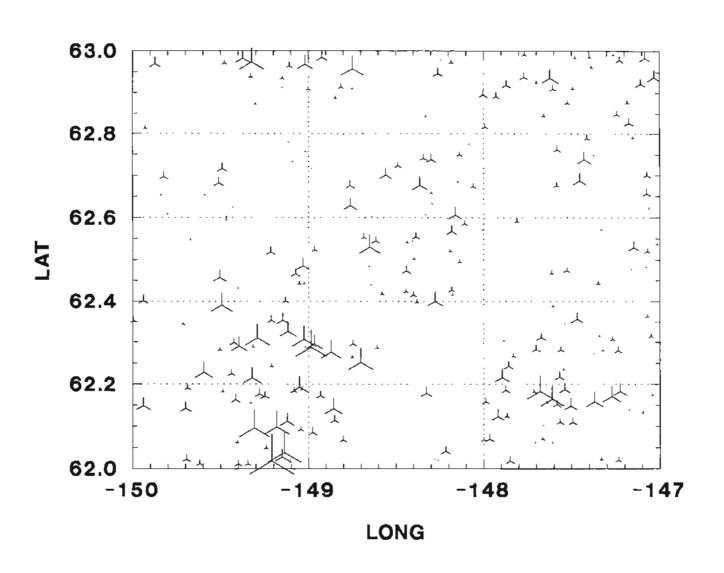
TLMZMAP NURE DATA FOR U



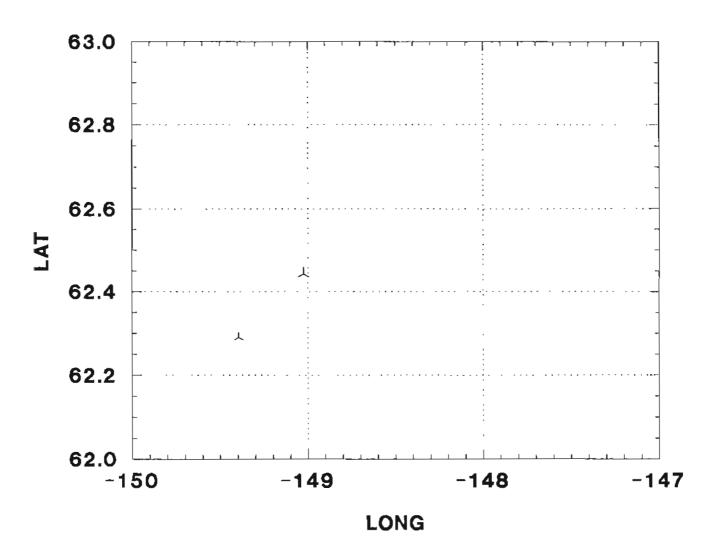
TLMZMAP NURE DATA FOR UTH



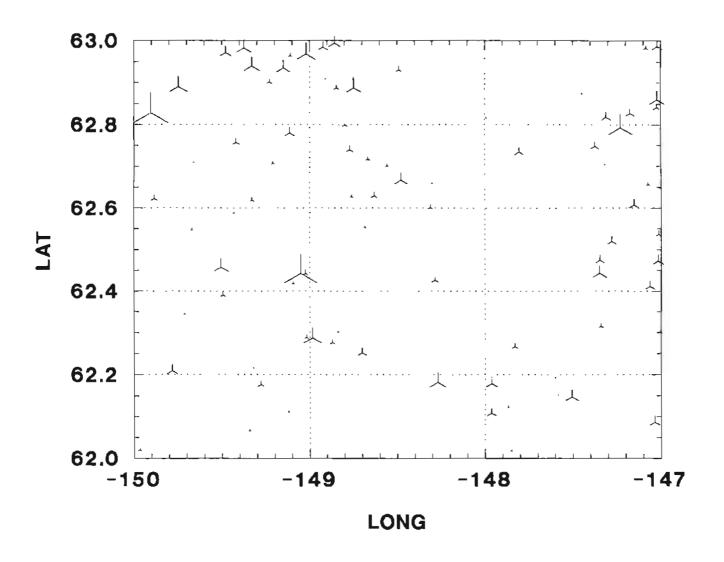
TLMZMAP NURE DATA FOR V



TLMZMAP NURE DATA FOR W



TLMZMAP NURE DATA FOR ZN



APPENDIX A

KEY TO SAMPLE TYPES

This numerical key provides the necessary tie between the specific type or form of each sample taken and each individual suite of field and laboratory data to which the sample relates. It defines the various sample types collected by the LASL in the DOE HSSR for uranium.

The two-digit key number assigned to each sample type designates three distinct properties of the samples taken. These properties are: (a) The general sample source (spring, stream, dry stream, etc.); (b) The sample medium (water or sediment); and (c) The treatment given the sample in the field or laboratory prior to its analysis by the LASL.

The key numbers are inserted in the sample type columns of the specially formatted DOE sample numbering system to positively identify the sample type for all LASL sample data submitted.

KEY NO.

SOURCE / MEDIUM / TREATMENT

- 01 Spring water sample untreated.
- 02 Stream water sample untreated.
- 03 Well water sample untreated.
- 04 Natural pond water sample untreated.
- 05 Artificial pond water sample untreated.
- 06 Spring water sample filtered through a 0.45-µ membrane filter and acidified to a pH of ≤1 with reagent-grade nitric acid (HNO₃).
- 07 Stream water sample filtered through a 0.45-µ membrane filter and acidified to a pH of ≤1 with reagent-grade nitric acid (HNO₃).
- 08 Well water sample <u>filtered</u> through a 0.45-μ membrane filter <u>and acidi</u>fied to a pH of ≤1 with reagent-grade nitric acid (HNO₃).
- 09 Natural pond water sample filtered through a 0.45-µ membrane filter and acidified to a pH of <1 with reagent-grade nitric acid (NNO₃).
- 10 Artificial pond water sample filtered through a 0.45-µ membrane filter and acidified to a pH of ≤1 with reagent-grade nitric acid (HNO₃).
- 11 Wet spring sediment sample dried at <100°C and sieved to -100 mesh through stainless steel sieves.
- 12 Wet stream sediment sumple dried at ≤100°C and sieved to -100 mesh through stainless steel sieves.
- 13 Wet natural pond sediment sample dried at ≤100°C and sieved to -100 mesh through stainless steel sieves.

- 14 Wet artificial pond sediment sample dried at <100°C and sieved to -100 megh through stainless steel sieves.
- 15 Dry stream sediment sample <u>dried</u> at ≤100°C (if necessary) <u>and sieved to</u> -100 mesh through stainless steel sieves.
- 26 Spring water sample acidified to a pH of ≤1 with reagent-grade nitric acid (HNO₃).
- 27 Stream water sample acidified to a pH of <1 with reagent-grade nitric acid (HNO3).
- 29 Natural pond or lake water sample acidified to a pH of ≤1 with reagent-grade nitric acid (HNO₃).
- 31- Wet spring sediment sample dried at $\leq 100^{\circ}$ C and sieved to -40 mesh through stainless steel sieves.
- 32- Wet stream sediment sample dried at $\leq 10^{\circ}$: and sieved to -40 mesh through stainless steel sieves.
- 33- <u>Wet natural lake sediment</u> sample <u>dried</u> at ≤100°C <u>and sieved to ~40 mesh</u> through stainless steel sieves.
- 35- Dry stream sediment sample dried at <100°C and sieved to -40 mesh through stainless steel sieves.
- 41- <u>Wet spring sediment</u> sample <u>dried</u> at ≤100°C <u>and sieved to -80 mesh</u> through stainless steel sieves.
- 42- <u>Wet stream sediment</u> sample <u>dried</u> at ≤100°C <u>and sieved to -80 mesh</u> through stainless steel sieves.
- 43- <u>Wet natural lake sediment</u> sample <u>dried</u> at ≤100°C <u>and sieved to -80 mesh</u> through stainless steel sieves.
- 45- Dry stream sediment sample <u>dried</u> at ≤100°C <u>and sieved to -80 mesh</u> through stainless steel sieves.
- 51- Wet spring sediment sample dried at <100°C and sieved to -170 mesh through stainless steel sieves.
- 52- Wet stream sediment sample <u>dried</u> at <100°C <u>and sieved to -170 mesh</u> through stainless steel sieves.
- 53- <u>Wet natural lake sediment sample dried</u> at ≤100°C <u>and sieved to -170 mesh</u> through stainless steel sieves.
- 55- Dry stream sediment sample dried at <100°C and sieved to -170 mesh through stainless steel sieves.
- 61- Wet spring sediment sample dried at -100°C and sieved to -230 mesh through stainless steel sieves.
- 62- Wet stream sediment sample dried at -100°C and sieved to -230 mesh through stainless steel sieves.
- 63- Wet natural lake sediment sample dried at -100°C and sieved to -230 mesh through stainless steel sieves.

- 65- Dry stream sediment sample dried at -100°C and sieved to -230 mesh through stainless steel sieves.
- 71- Sediment sample collected from the stream bank, dried at ≤100°C, and sieved to -40 mesh through stainless steel sieves.
- 72- Sediment sample collected from the stream bank, dried at <100°C, and sieved to -80 mesh through stainless steel sieves.
- 73- Sediment sample collected from the stream bank, dried at <100°C, and sieved to -100 mesh through stainless steel sieves.
- 74- Sediment sample collected from the stream bank, dried at <100°C, and sieved to -170 mesh through stainless steel sieves.
- 75- Sediment sample collected from the stream bank, dried at <100°C, and sieved to -230 mesh through stainless steel sieves.
- 96 Dry natural pond sediment sample dried at <100°C (if necessary) and sieved to -100 mesh through stainless steel sieves.
- 97 Dry artificial pond sediment sample dried at <100°C (if necessary) and sieved to -100 mesh through stainless steel sieves.
- 98 Other water These key numbers are to be used only for water (98) or sediment (99) samples coming from a special source and/
- 99 Other sediment or given a special treatment not described for any of the types of samples above.

PDF 91 - 22: ERRATA

ONE ELEMENT WAS OMITTED FROM LISTING OF ELEMENTS ON DISK. THAT ELEMENT WASSE.....IT SHOULD GO BETWEEN AS AND ZR.

CORRECT ORDER OF ELEMENTS ON FILE IS:

U AG BI CD CU NB NI PB SN
W AS SE ZR MO BE LI AL AU
BA CA CE CL CO CR CS DY EU
FE HF K LA LU MN MG NA RB
SB SC SM SR TA TB TH TI V
YB ZN and U/TH

PDF 91-22 - UPDATE

The section of PDF 91-22 which describes the format of the NURE data as it is available on computer disk has changed. Instead of all data on one file/quadrangle in columnar format separated by blanks, it is now split into 3 files/quadrangle with commas and blanks separating the fields. The new files are named "NXXX#.ASC". N is for NURE data, XXX is the 3 character quadrangle identification, and # is 1, 2, or 3. This new version will make it easier for users to input the data directly into Quatro-Pro, Lotus, or other spread sheets with a 250 character limit on record length. In Quatro-Pro use IMPORT option, ASCII file, QUOTE & COMMA delimited. Two records were added in front of the data:

1.) a header record which says

"Part <n>, Quadrangle: <name>"

2.) a record with column headings so users can tell which elements are in the file and the order. The column headings are comma and blank delimited too. The data is still in ASCII format and the commas can be eliminated by using a variety of text editors.

Following are the formats of the 3 files. Column 1 was left blank for all records so that all data in the files could be printed even when the first item is interpreted as a carriage control character.

FILE 1

Record 1: 55 Characters of text. - starts col 2 and length depends on length of quadrangle name. It is enclosed in quotes.

Record 2: col 2-39

"Samp-Id", "RC", "Lat.", "Long.", "ST" (Sample Type--see main text)

Starting in col 40, 14 groups of:, "Xx" which are the elements names for the columns. For this record they are: U, Ag, Bi, Cd, Cu, Nb, Ni, Pb, Sn, W, As, Se, Zr, and Mo. NOTE: There is NOT a comma after the last item and all items are enclosed in quotes.

Record 3 to end:

col 2-8. 7 digit sample number.

col 9-10 ", " - a comma followed by a blank

col 11-13 replicate code - 3 digits allowed, most values will be 0 or 1 digit.

col 14-24", " followed by Latitude in decimal degrees with 5 decimal places

col 25-35", " followed by Longitude in decimal degrees with 5 decimal places

col 36-39 ", " followed by 2 digit sample type

Starting in col 40, 17 groups of "," (comma) followed by 8 digit value of element in ppm. Decimal point is present. None of the values require all 8 digits so that leaves a blank space after the comma. NOTE: no comma after the last item.

FILE 2:

Record 1: - Same as for file 1

Record 2: col 2 to 8 - "Samp-Id"

Starting in col 9, 17 groups of: , "Xx", which are element names for the columns. For this file they are: Be, Li, Al, Au, Ba, Ca, Ce, Cl, Co, Cr, Cs, Dy, Eu, Fe, Hf, K, and La. NOTE: no comma at end and items enclosed in quotes.

Record 3 to end:

Col 2-8 7 digit sample number.

Starting in col 9, 17 groups of ",", followed by 8 eight digit value of element. As in File 1. FILE 3: Same format as file 2 with different elements. The elements are: Lu, Ma, Mg, Na, Rb, Sb,

Sc, Sm, Sr, Ta, Tb, Th, Ti, V, Yb, Zn, and U/Th

NOTE: In the original listing of the elements, Se was accidently left out. It goes between As and Zr.

A copy of this file is included on disk. It is labeled README.NUR. If there are any problems reading this data contact Shirley Liss at DGGS. (907) - 474 - 7147.