

**Public-data File 91-22s**

**NATIONAL URANIUM RESOURCE EVALUATION GEOCHEMICAL  
DATA FOR STREAM- AND LAKE-SEDIMENT SAMPLES IN THE  
LIME HILLS QUADRANGLE, ALASKA**

**by**

**M.A. Wiltse**

Alaska Division of  
Geological & Geophysical Surveys

December 1990

**THIS REPORT HAS NOT BEEN REVIEWED FOR  
TECHNICAL CONTENT (EXCEPT AS NOTED IN  
TEXT) OR FOR CONFORMITY TO THE  
EDITORIAL STANDARDS OF DGGS.**

794 University Avenue, Suite 200  
Fairbanks, Alaska 99709-3645

# NATIONAL URANIUM RESOURCE EVALUATION GEOCHEMICAL DATA FOR STREAM- AND LAKE-SEDIMENT SAMPLES IN THE LIME HILLS QUADRANGLE, ALASKA

by  
M.A. Wiltse

## INTRODUCTION

### Purpose:

In December of 1990 the Alaska Division of Geological and Geophysical Surveys (ADGGS) began a mineral resource evaluation of those lands still available for state selection under the Alaska Statehood Act. As part of that process ADGGS is reviewing the stream- and lake-sediment geochemical data generated during the U.S. Department of Energy, National Uranium Resource Evaluation (NURE) program.

This Public-data File has been released so that a summary of that data is available to interested persons. This publication has not been formally reviewed for technical accuracy or for conformity to the editorial standards of ADGGS.

### Scope of data:

ADGGS has reviewed NURE geochemical data for the following 1:250,000 quadrangles:

Anchorage	ANC
Baird Mountains	XBM
Beaver	BVR
Bendeleben	BEN
Bering Glacier	XBG
Bettles	BET
Big Delta	XBD
Black River	BLR
Candle	CAN
Chandalar	CHN
Charley River	CHR
Circle	CIR
Eagle	EAG
Gulkana	GUL
Healy	HEA
Hughes	HUG
Iditarod	IDT
Kateel River	KAT
Lime Hills	LIM
Livengood	LIV
Medfra	MED
Melozitna	MLZ
Misheguk Mountain	MIS
Mount Hayes	XMH
Nabesna	NAB

Nome	NOM
Norton Bay	NOB
Nulato	NUT
Phillip Smith Mountains	PSM
Point Hope	XPH
Point Lay	XPL
Ruby	RUB
Selawik	SLK
Shungnak	SHU
Sleetmute	SLT
Solomon	SOL
Talkeetna Mountains	TLM
Tanacross	TNX
Tanana	TAN
Teller	TEL
Umiat	UMI
Unalakleet	UKT
Utukok River	XUR
Valdez	VAL
Wiseman	WIS

#### Limitations of data:

Our review has been limited to the following elements: Ag, As, Au, Ba, Be, Bi, Cd, Co, Cr, Cu, Fe, La, Mn, Mo, Ni, Pb, Sb, Sn, Ti, U, U/Th, V, W, Zn

The Nure data set also contains analyses for: Al, Ca, Ce, Cl, Cs, Dy, Eu, Hf, K, Li, Lu, Mg, Na, Nb, Rb, Sc, Sm, Sr, Ta, Tb, Th, Yb, Zr. These data have not been analyzed in the present study.

Because of the procedures used in generating the initial chemical analyses, the NURE geochemical data set has severe limitations. Many elements were determined at only a few sample sites resulting in many samples having incomplete data coverage. The detection limit for many elements is high, making those data of limited effectiveness in delineating mineral resources. Regardless of these and other shortcomings, however, the NURE data do provide information concerning mineralization in many poorly accessible parts of Alaska.

#### Contents:

This Public-data File (PDF), and the PDF's for the above listed quadrangles, contain a columnar ASCII file on a 5 1/4" high density floppy disk that includes: sample number, replicate code, sample type code, latitude, longitude, and the complete set of elemental analyses available for each sample in the quadrangle. These data are consistently ordered in the file as shown below:

Sample number, Replicate code, Latitude, Longitude, Sample-type code, U Ag Bi Cd Cu Nb Ni  
Pb Sn W As Zr Mo Be Li Al Au Ba Ca Ce Cl Co Cr Cs Dy Eu Fe Hf K La Lu Mn Mg Na Rb Sb Sc  
Sm Sr Ta Tb Th Ti V Yb Zn U/Th

All values are entered as parts per million. The data file bears a three letter identification and the extension "ASC" (eg. EAG.ASC for the Eagle Quadrangle data file).

A sample replicate code of "0" indicates that the sample is the initial sample taken at a site and is the code found for most samples. Subsequent samples collected from the same site have successively

higher integer designations. Sample type codes range from "01" to "99". The definition of these codes is found in Appendix A "Key to Sample Types".

Within the elemental analysis fields of a sample, values of -999 indicate that no analyses was attempted for that element. Other negative numbers (eg. -5) in an elemental analysis field of a record indicate that the element was not detected at a level equal to the absolute value of the negative number tabulated.

## TREATMENT OF DATA

### Elements:

Although all the elemental NURE data available for a quadrangle is included in the digital ASCII file supplied with this PDF, only a 24 element subset of data was analyzed for this PDF: Ag, As, Au, Ba, Be, Bi, Cd, Co, Cr, Cu, Fe, La, Mn, Mo, Ni, Pb, Sb, Sn, Ti, U, U/Th, V, W, Zn.

### Grouping of data:

The majority of the Alaska Nure geochemical data is derived from stream sediment or lake sediment samples. Many data sets, however, have a few samples that are subtypes of these two fundamental sample groups. For the purpose of the data review released in this PDF, all subtype samples have been recoded to either the stream sediment type or the lake sediment type, whichever type they most closely resembled. We estimate that less than 1 percent of the samples encountered in this review were recoded.

Following sample-type recoding, brief summary statistics were calculated separately for the stream sediment samples (type=12) and for the lake sediment samples (type=13). These statistics provide a quick reference to the number of samples that have analytical values exceeding the detection limit and provide an indication of the geochemical dispersion of the elements for each sample type.

Single-element Pseudomaps of the data have been made that show the location of all samples having analytical values greater than the mean. This was accomplished by separately standardizing the data for each sample type, recoding all standard scores that were less-than-or-equal-to-zero to zero and then plotting a symbol at each sample site, the size of which is proportional to the elemental standardized value (Z-score) at that sample site. Because Z-scores are measures of standard deviation, this procedure results in a pseudomap with varying symbol size that directly reflects how far a sample's element content is above the mean. The larger symbols correspond to element values that are farthest above the mean value for the element in question. A Symbol-size key is provided in figure 1 which indicates the symbol size for element abundances from 1 to 6 standard deviations above the mean.

THE FOLLOWING RESULTS ARE FOR:  
 TYPE = 12.000

TOTAL OBSERVATIONS: 274

	U	AG	BI	CD	CU
N OF CASES	274	2	1	2	209
MINIMUM	0.700	6.000	7.000	6.000	10.000
MAXIMUM	94.900	7.000	7.000	8.000	189.000
MEAN	7.524	6.500	7.000	7.000	44.211
STANDARD DEV	9.877	0.707	.	1.414	30.655

	NI	PB	SN	W	AS
N OF CASES	138	168	17	23	0
MINIMUM	15.000	5.000	10.000	15.000	.
MAXIMUM	238.000	210.000	59.000	63.000	.
MEAN	51.014	21.744	22.118	28.522	.
STANDARD DEV	32.869	28.457	13.476	15.063	.

	MO	BE	AU	BA	CO
N OF CASES	0	268	20	270	270
MINIMUM	.	1.000	0.050	22.000	1.700
MAXIMUM	.	11.000	1.780	3641.000	112.000
MEAN	.	2.556	0.236	851.348	11.206
STANDARD DEV	.	1.174	0.381	481.229	9.327

	CR	FE	MN	SB	TI
N OF CASES	249	270	274	103	271
MINIMUM	1.000	2452.000	10.000	1.000	306.000
MAXIMUM	682.000	161700.000	9964.000	40.000	25397.000
MEAN	80.699	34270.026	858.617	7.883	4993.339
STANDARD DEV	81.913	21037.192	718.805	9.069	3113.527

	V	ZN	UTH	LA
N OF CASES	269	167	268	264
MINIMUM	2.000	25.000	0.062	11.000
MAXIMUM	522.000	1021.000	8.706	779.000
MEAN	127.803	154.862	0.710	134.390
STANDARD DEV	85.661	119.606	0.793	126.813

THE FOLLOWING RESULTS ARE FOR:  
 TYPE = 13.000

TOTAL OBSERVATIONS: 393

	U	AG	BI	CD	CU
N OF CASES	393	0	0	1	330
MINIMUM	0.100	.	.	12.000	10.000
MAXIMUM	76.500	.	.	12.000	110.000
MEAN	3.730	.	.	12.000	29.367
STANDARD DEV	6.768	.	.	.	15.550

	NI	PB	SN	W	AS
N OF CASES	121	157	7	6	0
MINIMUM	15.000	5.000	15.000	15.000	.
MAXIMUM	151.000	196.000	228.000	24.000	.
MEAN	27.339	16.217	69.429	19.000	.
STANDARD DEV	16.925	25.292	78.628	3.633	.

	MO	BE	AU	BA	CO
N OF CASES	0	291	7	342	385
MINIMUM	.	1.000	0.060	15.000	1.700
MAXIMUM	.	6.000	0.420	5820.000	72.900
MEAN	.	1.828	0.124	772.444	13.870
STANDARD DEV	.	0.927	0.131	627.131	8.426

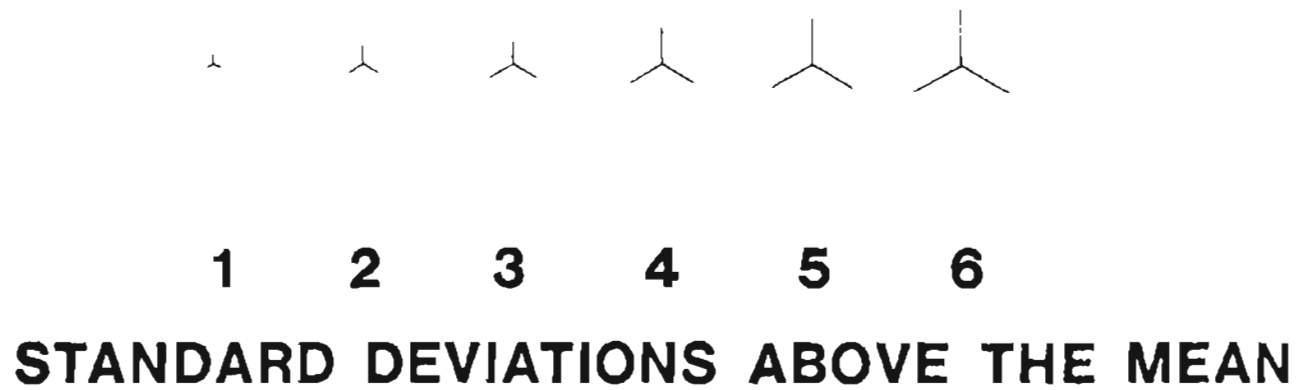
	CR	FE	MN	SB	TI
N OF CASES	323	379	392	66	361
MINIMUM	3.000	1754.000	34.000	1.000	291.000
MAXIMUM	843.000	208671.000	5960.000	102.000	24475.000
MEAN	63.882	25681.398	577.949	12.848	4165.778
STANDARD DEV	71.291	26318.527	633.633	24.046	2524.773

	V	ZN	UTH	LA
N OF CASES	386	260	346	282
MINIMUM	3.000	28.000	0.016	3.000
MAXIMUM	676.000	1943.000	17.875	690.000
MEAN	95.026	237.438	0.729	72.071
STANDARD DEV	73.239	190.315	1.378	98.987

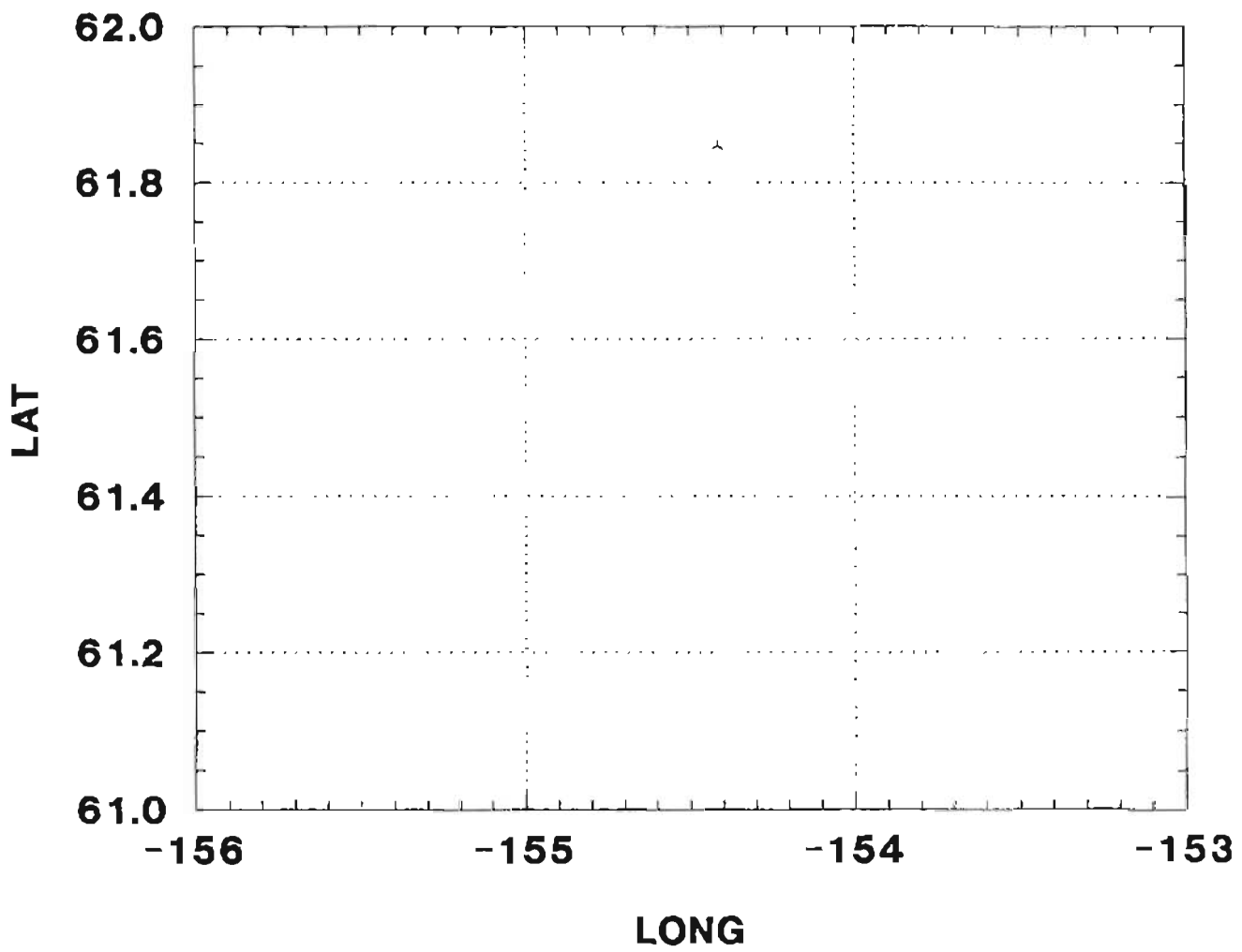
THESE RESULTS ARE FOR LIML NURE DATA

TOTAL OBSERVATIONS: 667

Figure 1. Symbol-size key for single element pseudomaps indicating the size of plotted symbols for values that are from 1 to 6 standard deviations above the mean.

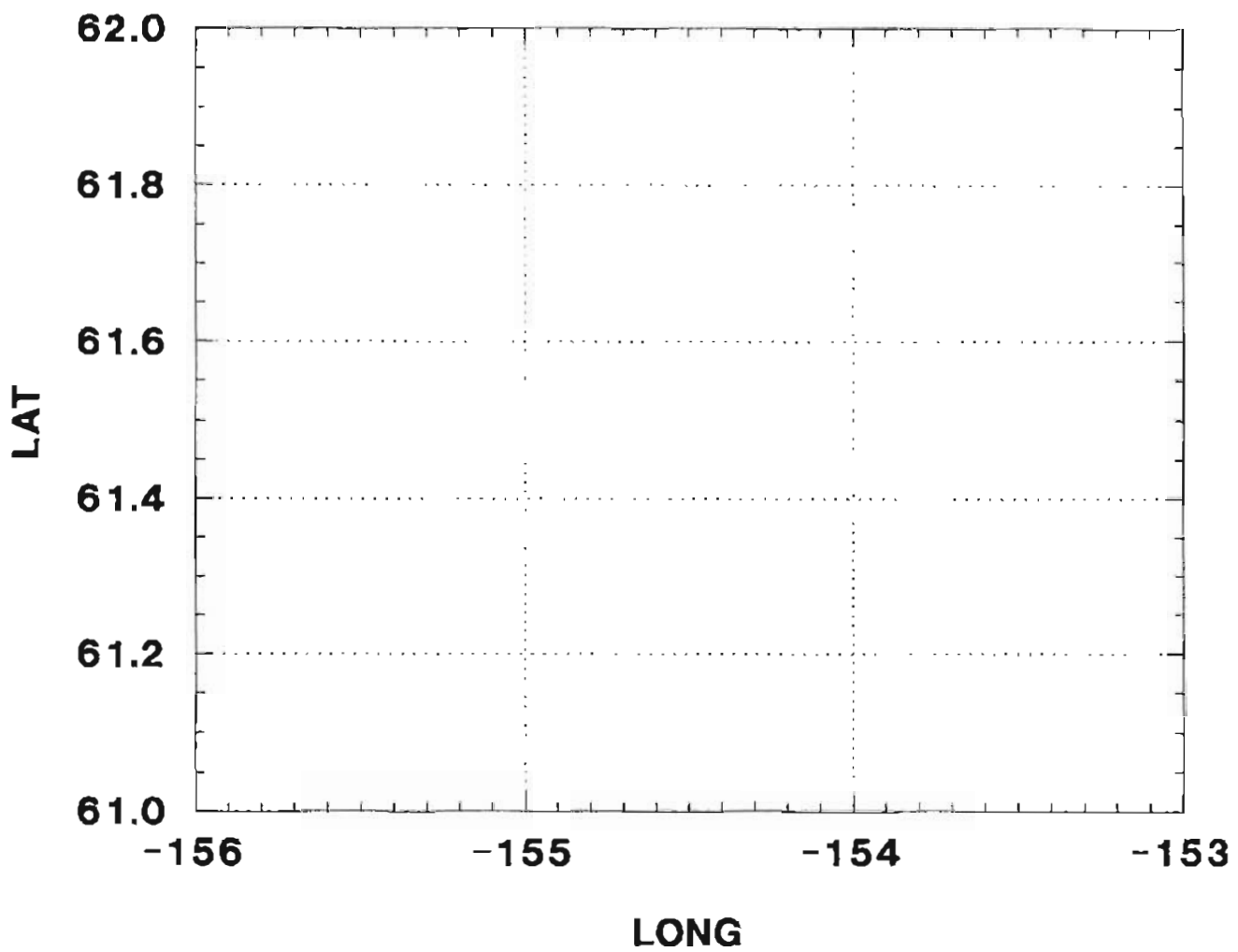


# LIMZMAP NURE DATA FOR AG

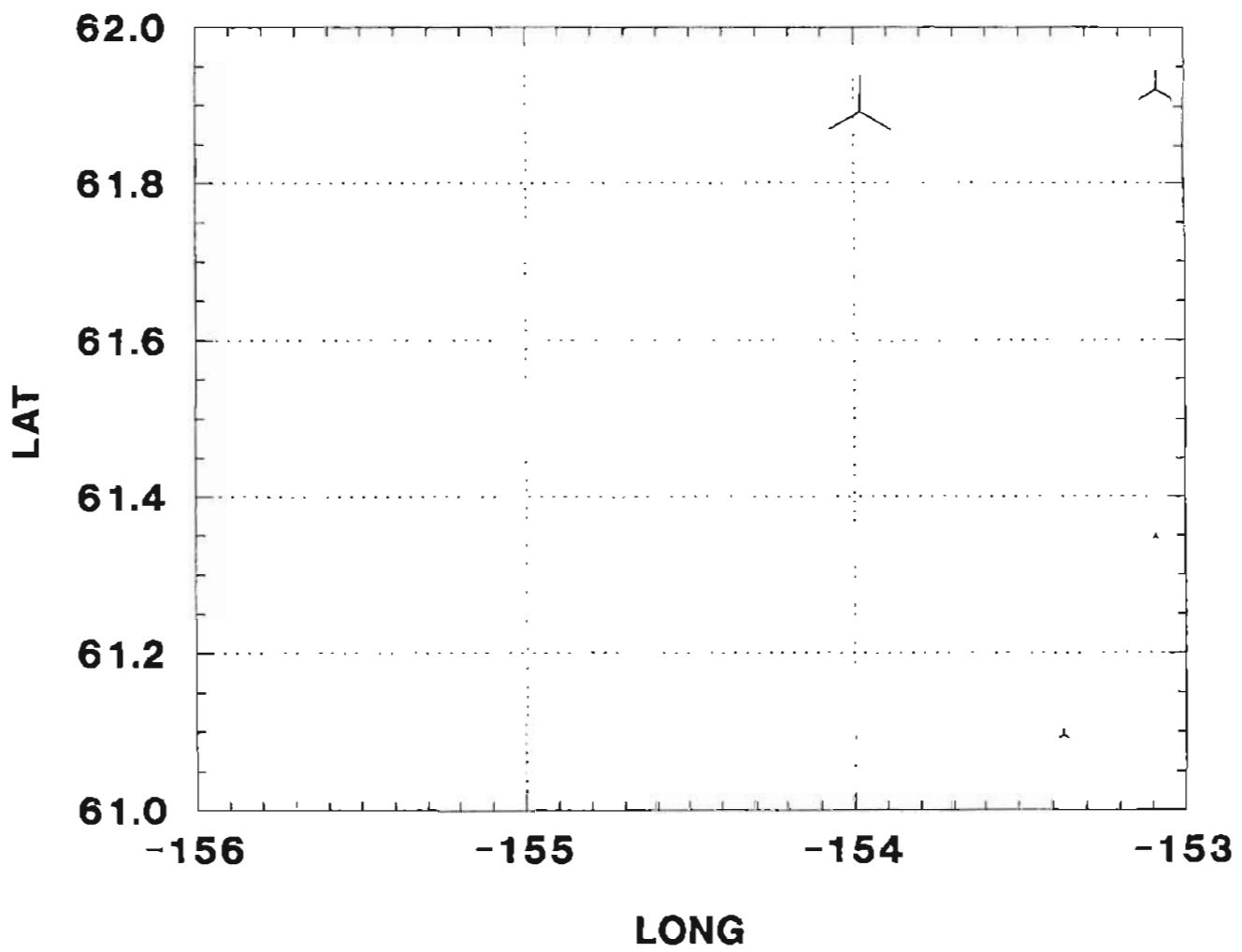




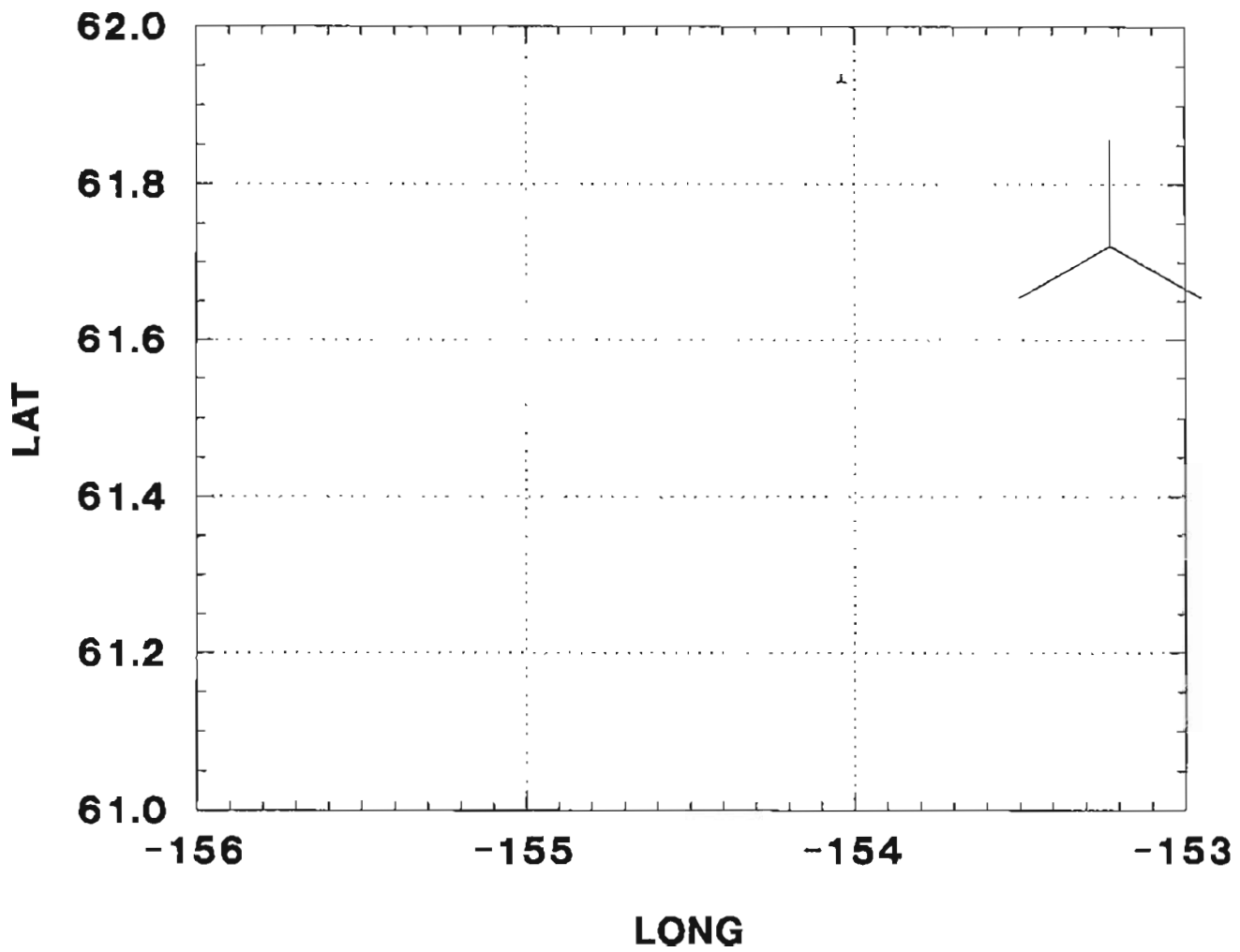
# LIMZMAP NURE DATA FOR AS



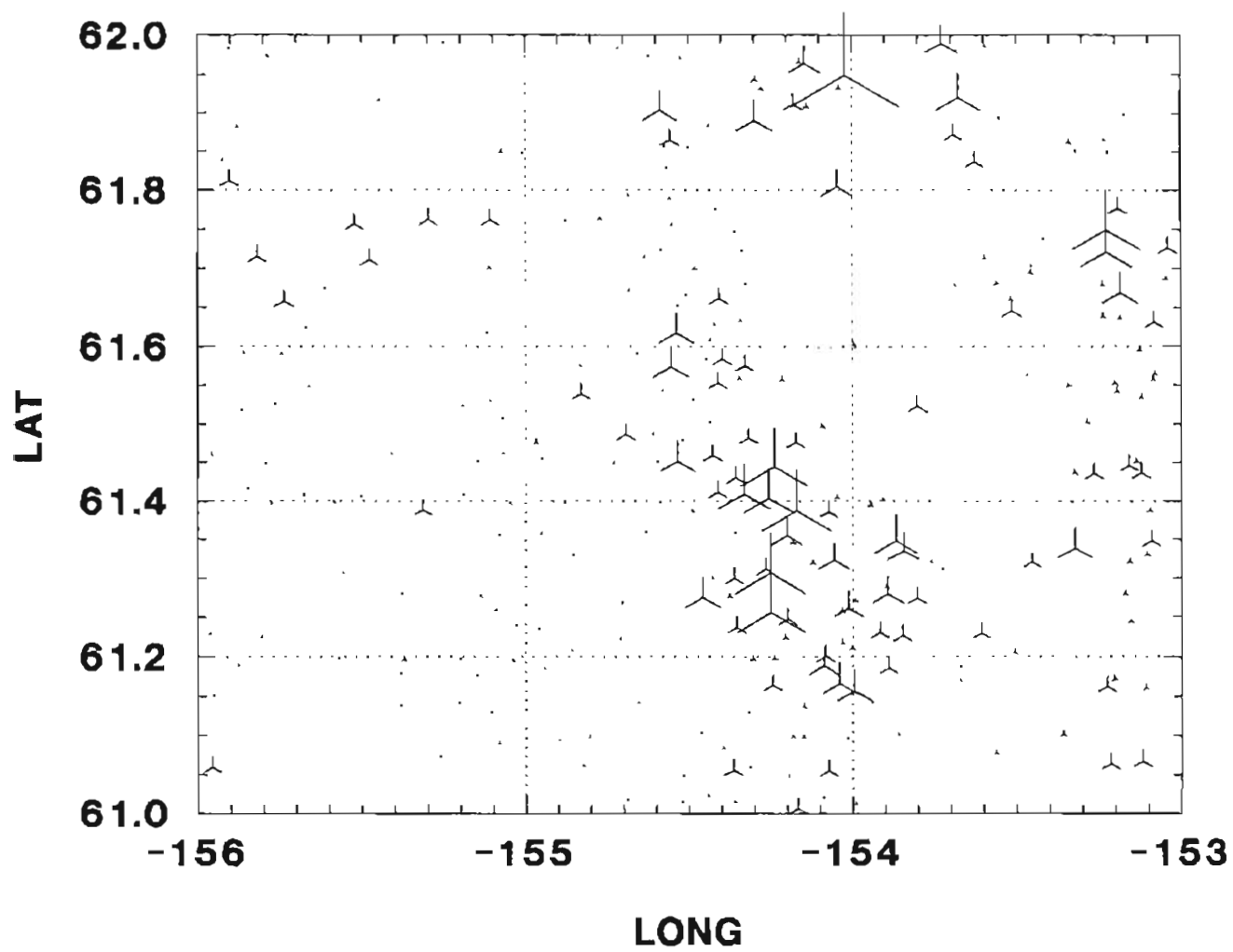
# LIMZMAP NURE DATA FOR AU



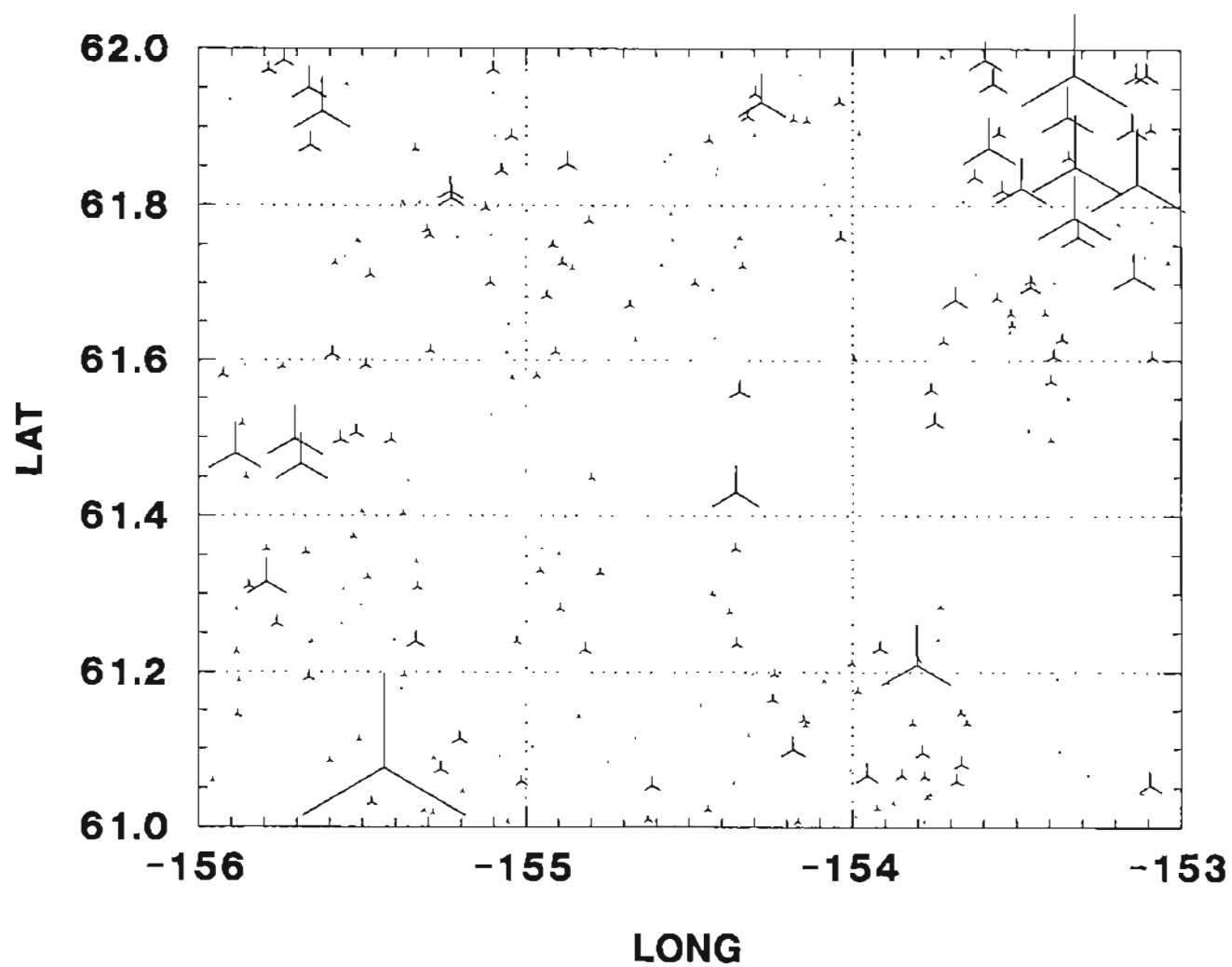
# LIMZMAP NURE DATA FOR CD



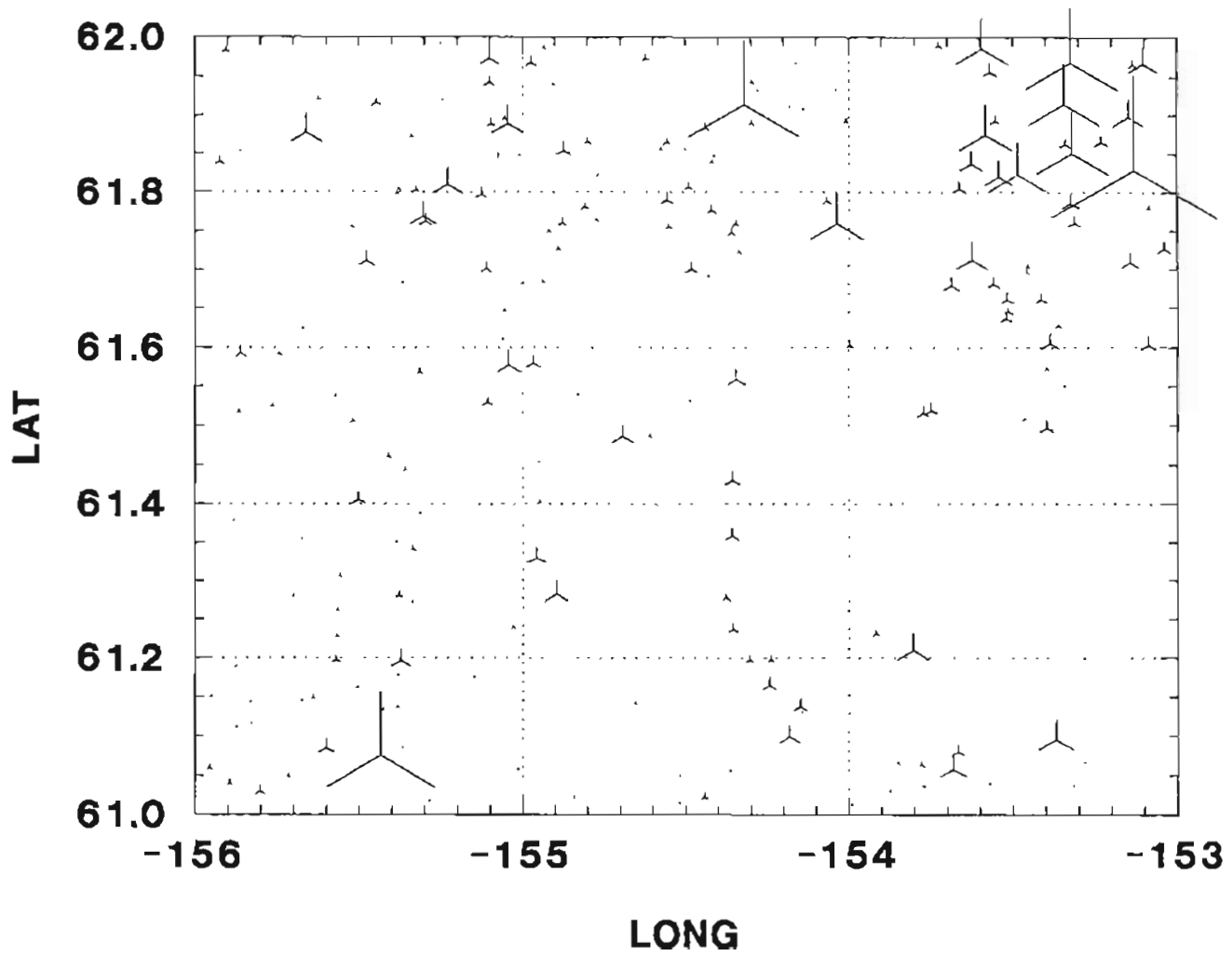
# LIMZMAP NURE DATA FOR BE



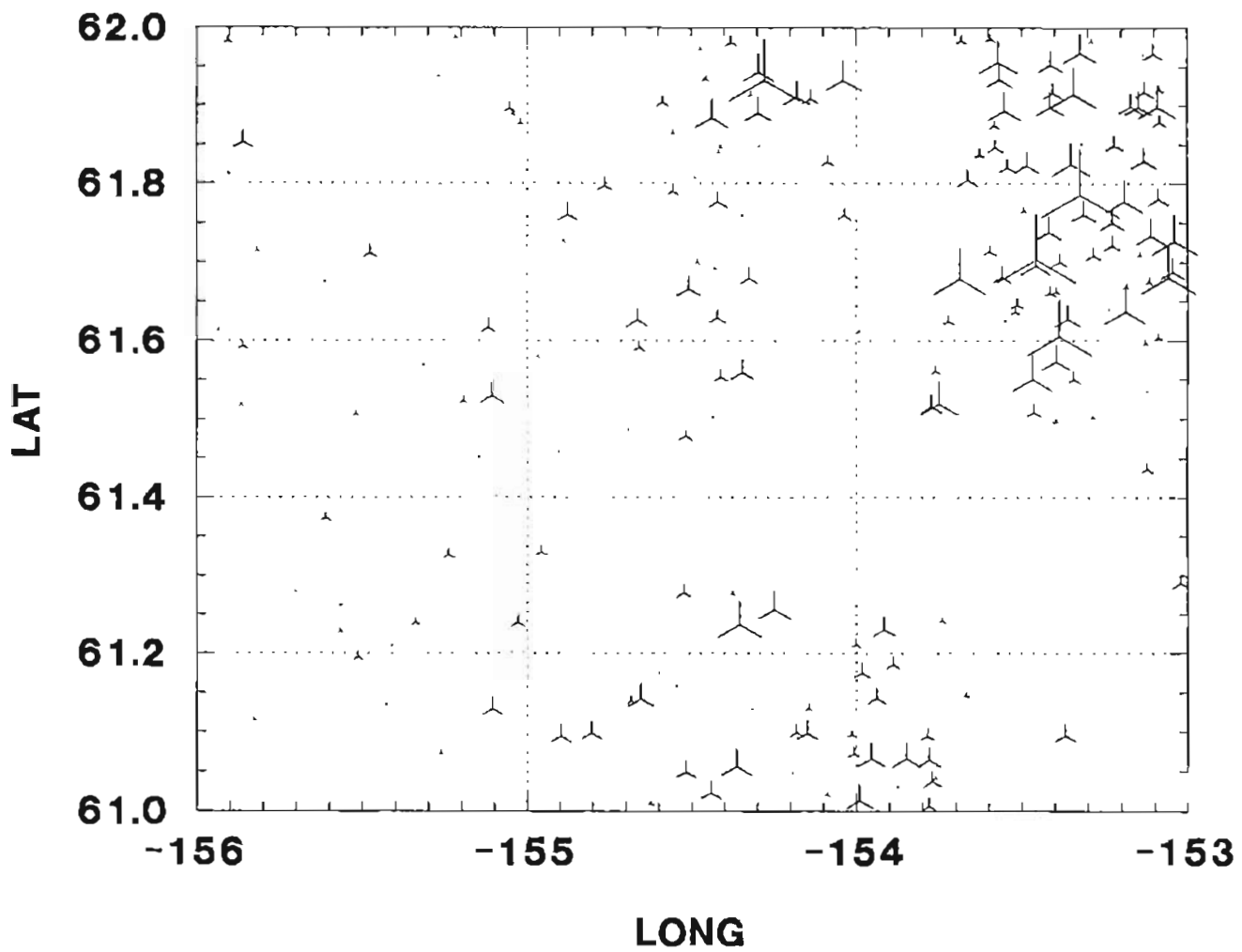
# LIMZMAP NURE DATA FOR CO



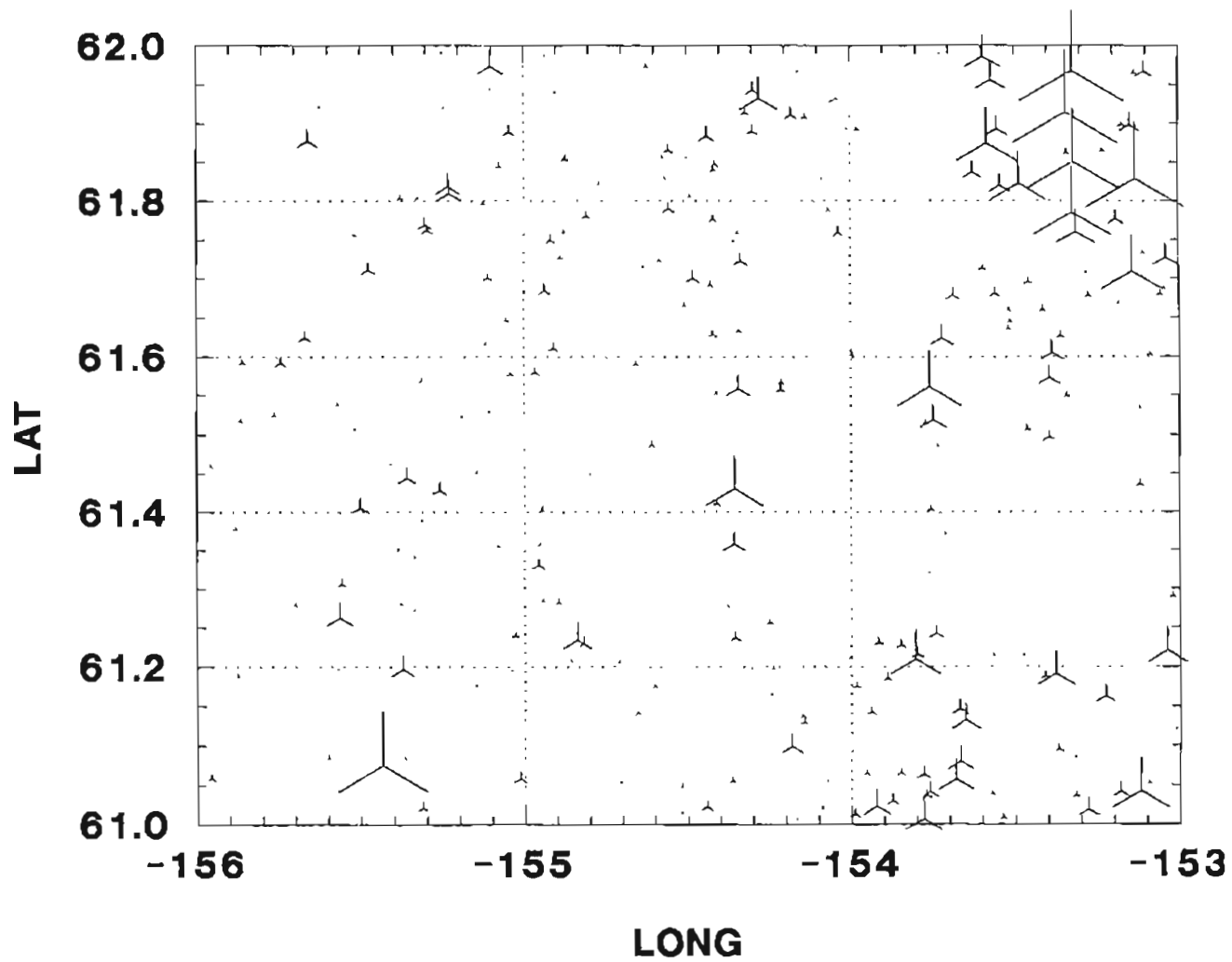
# LIMZMAP NURE DATA FOR CR



# LIMZMAP NURE DATA FOR CU

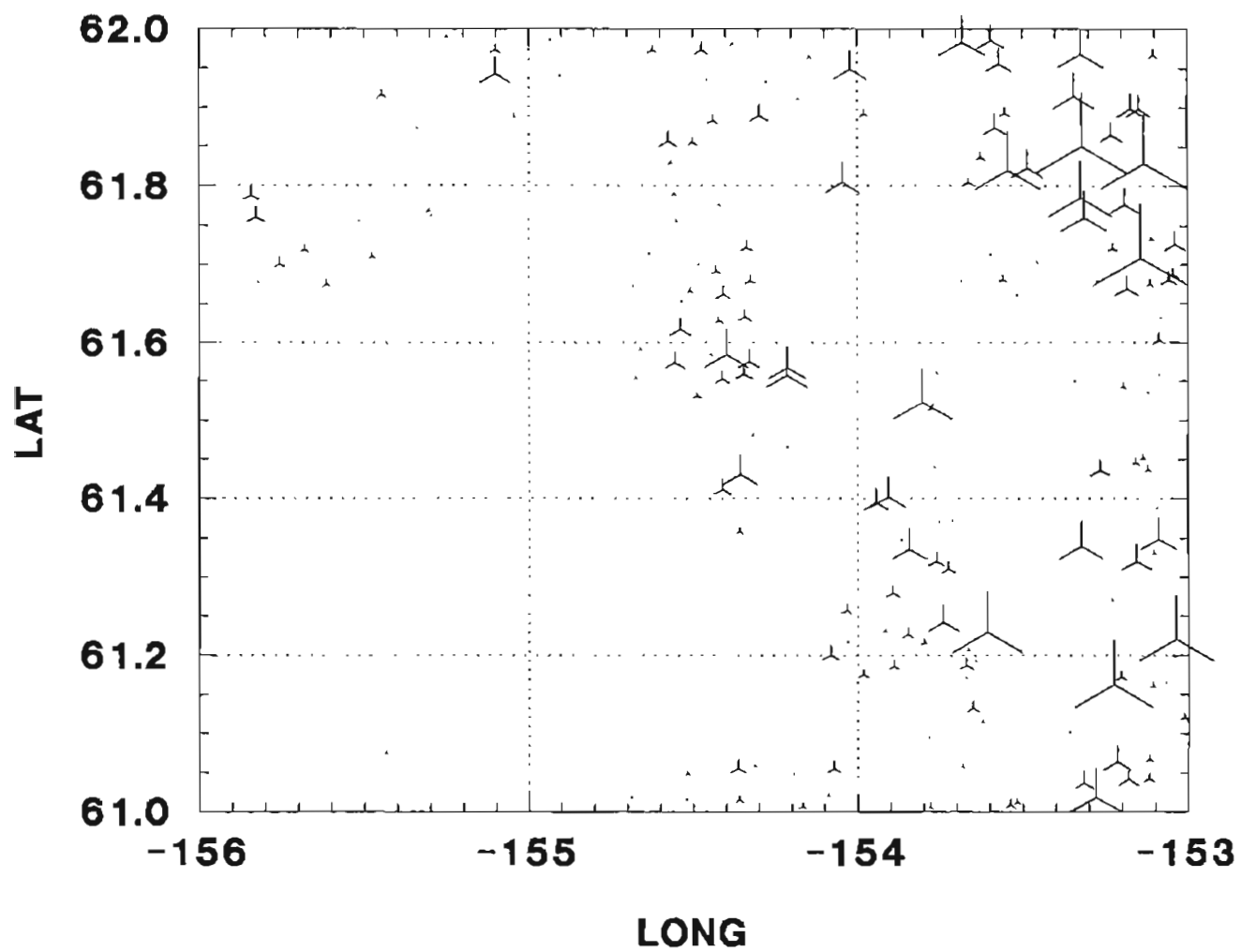


# LIMZMAP NURE DATA FOR FE

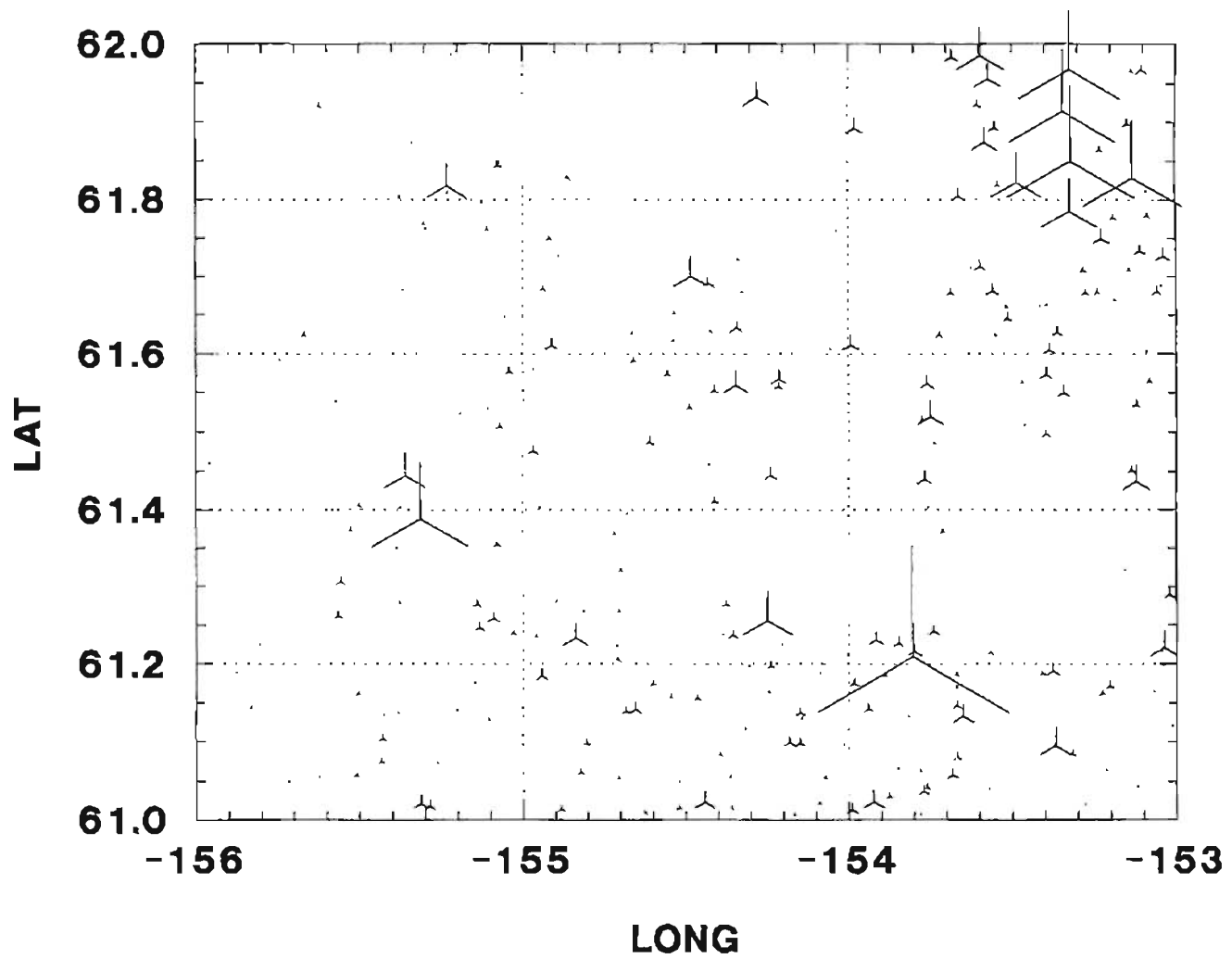




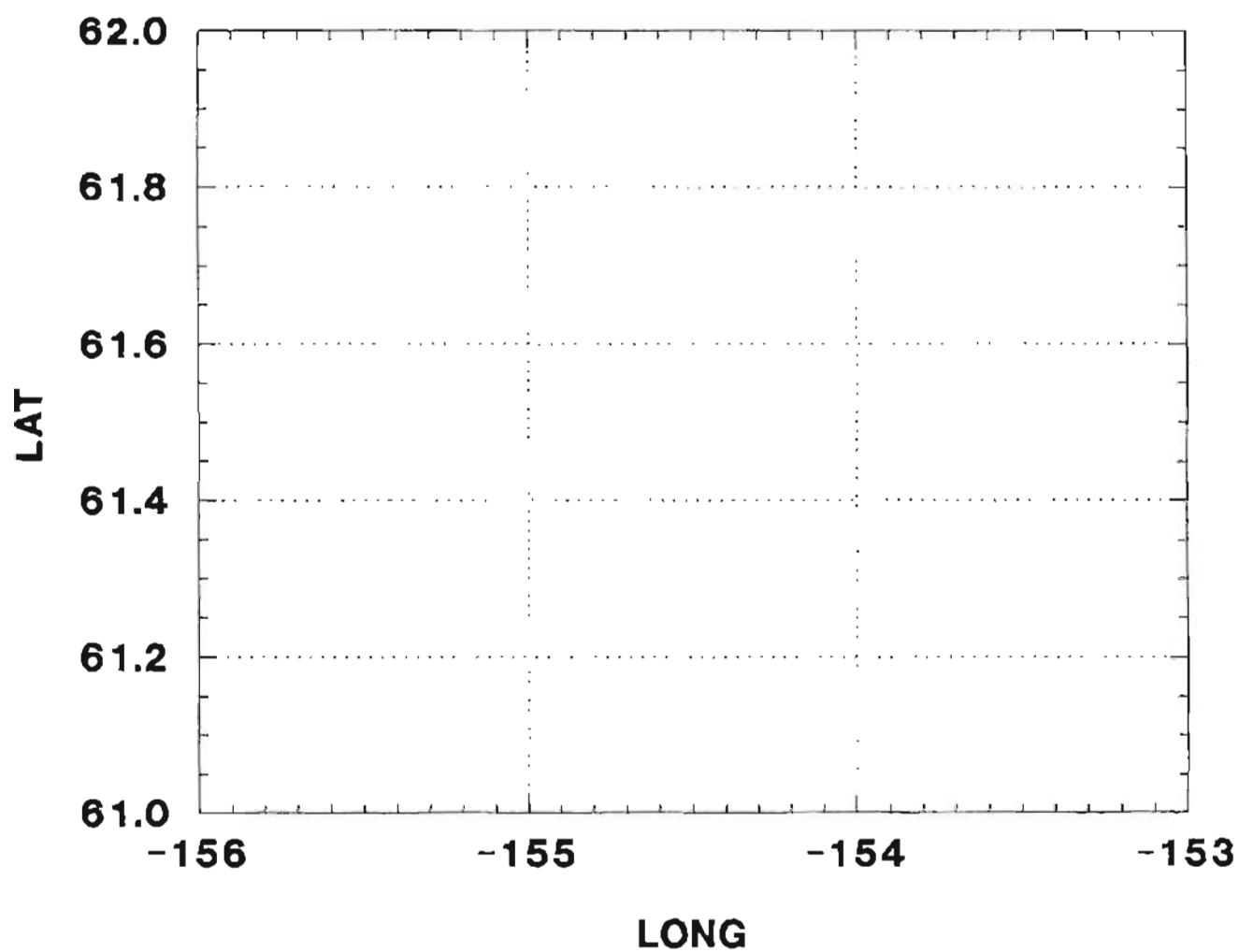
# LIMZMAP NURE DATA FOR LA



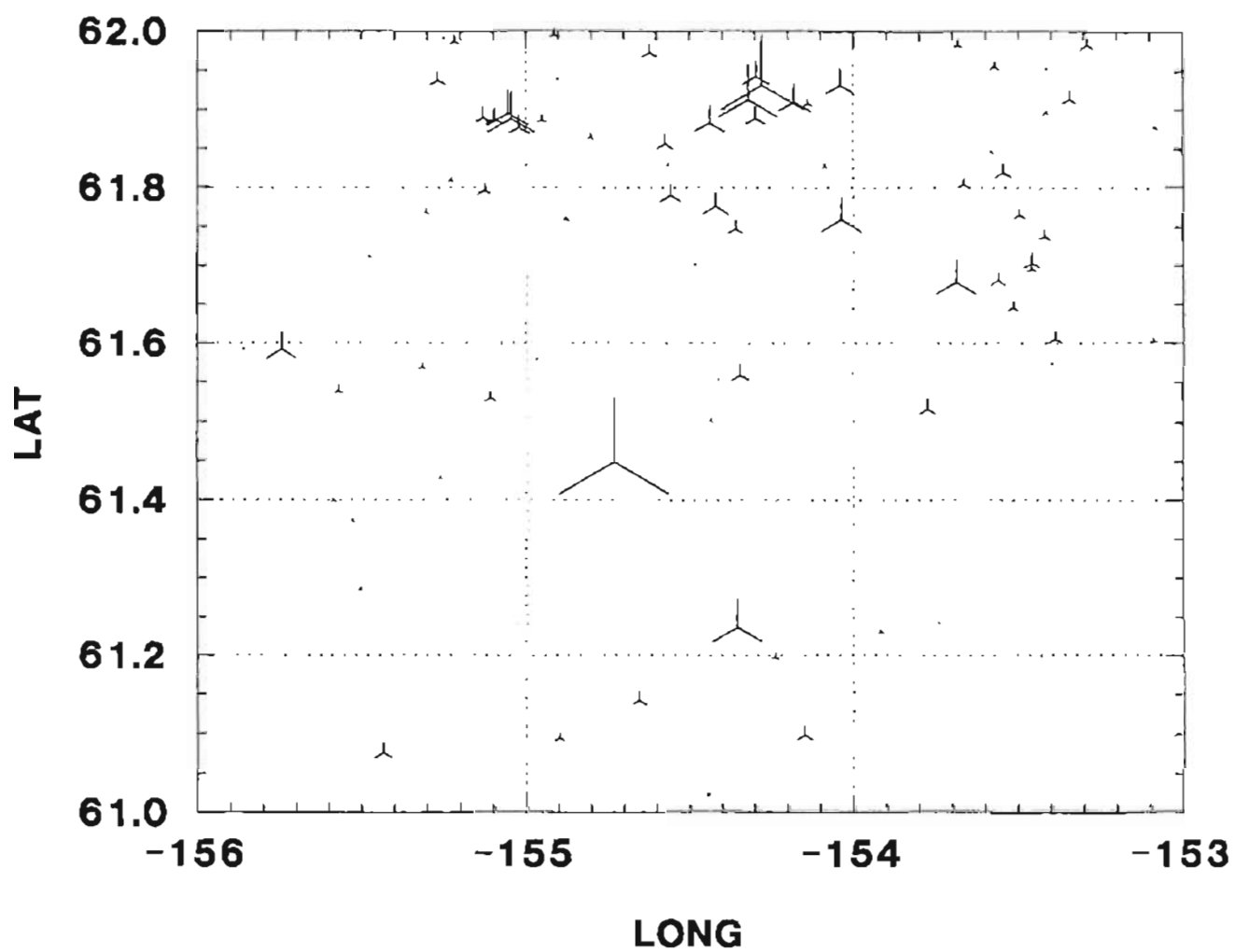
# LIMZMAP NURE DATA FOR MN



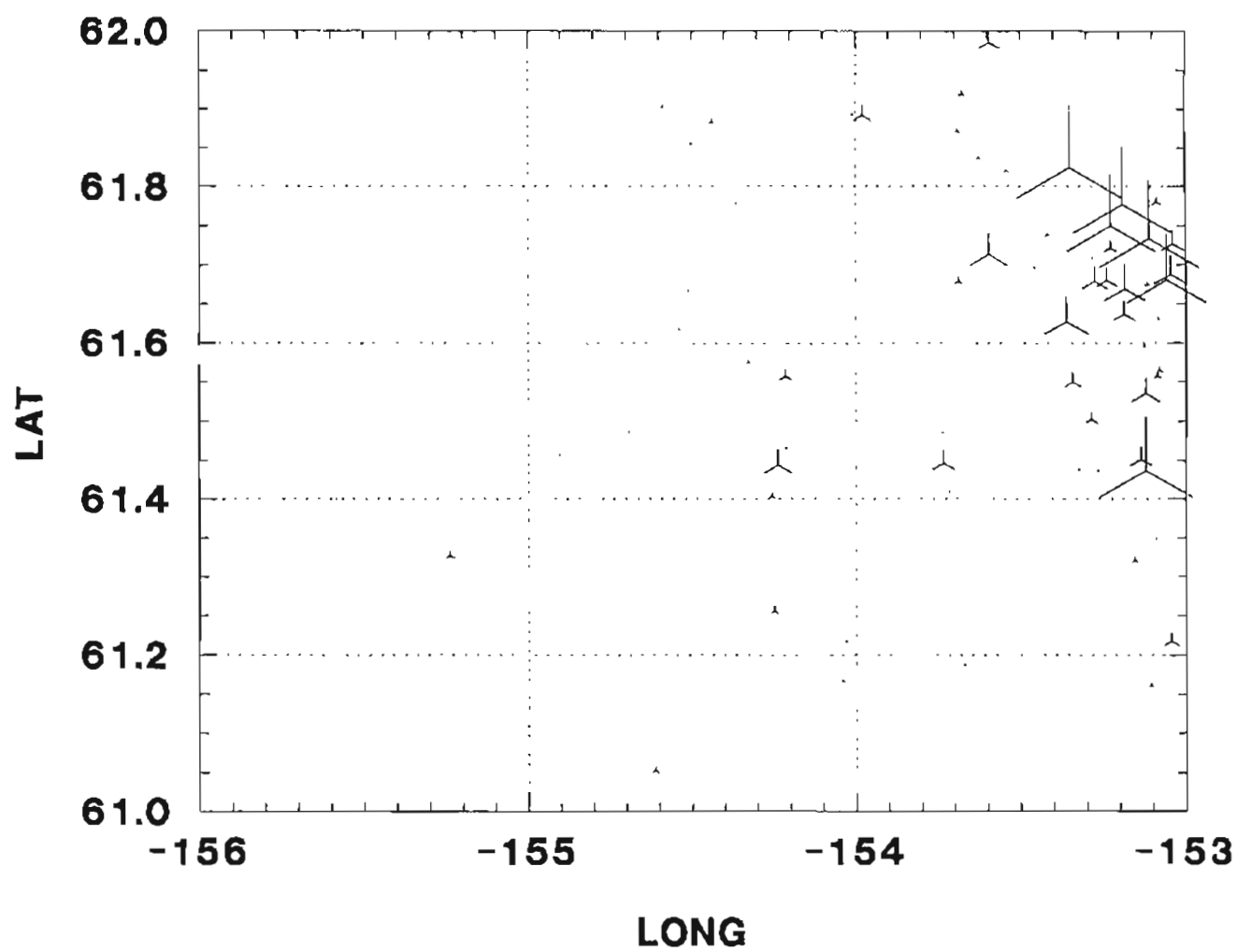
# LIMZMAP NURE DATA FOR MO



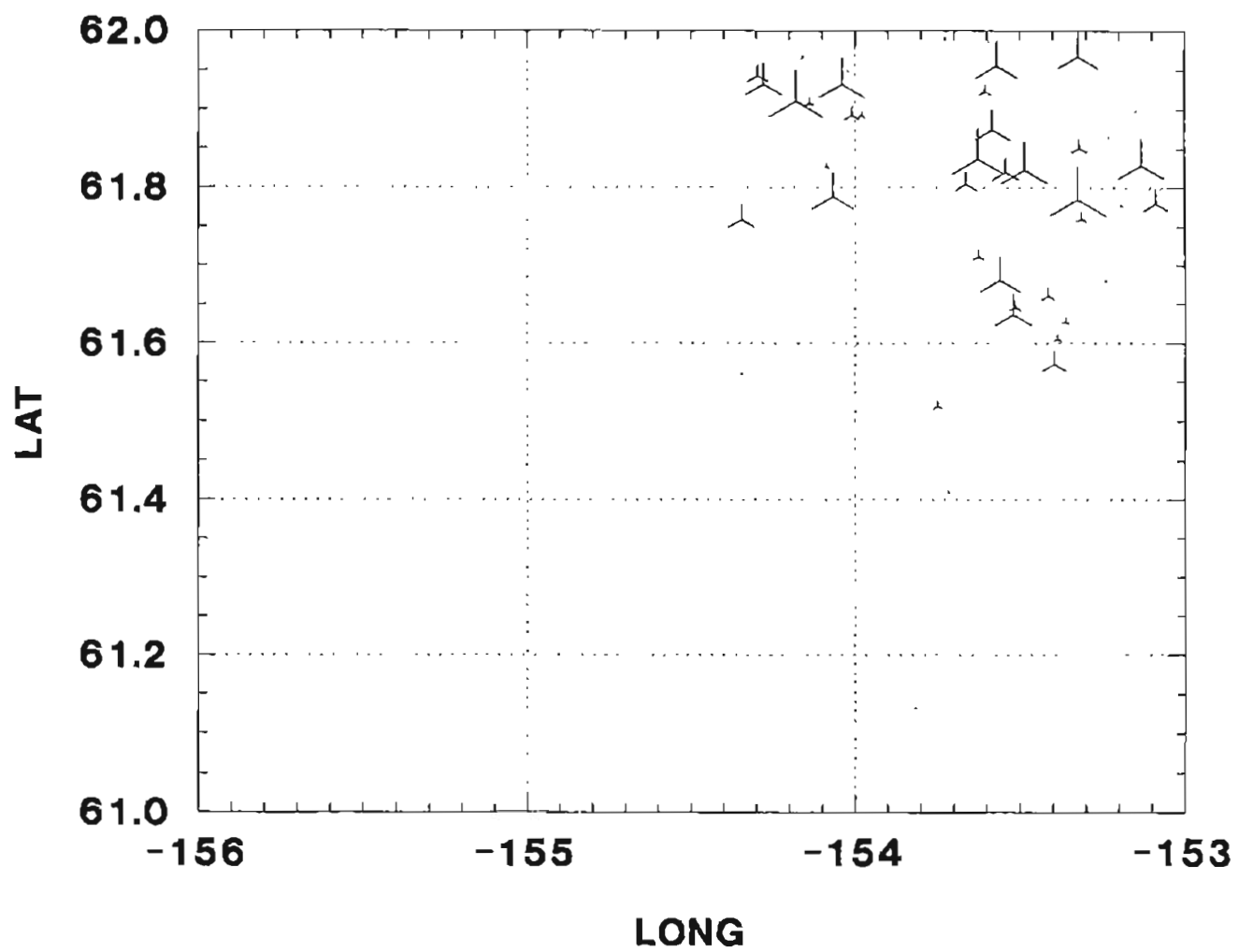
# LIMZMAP NURE DATA FOR NI



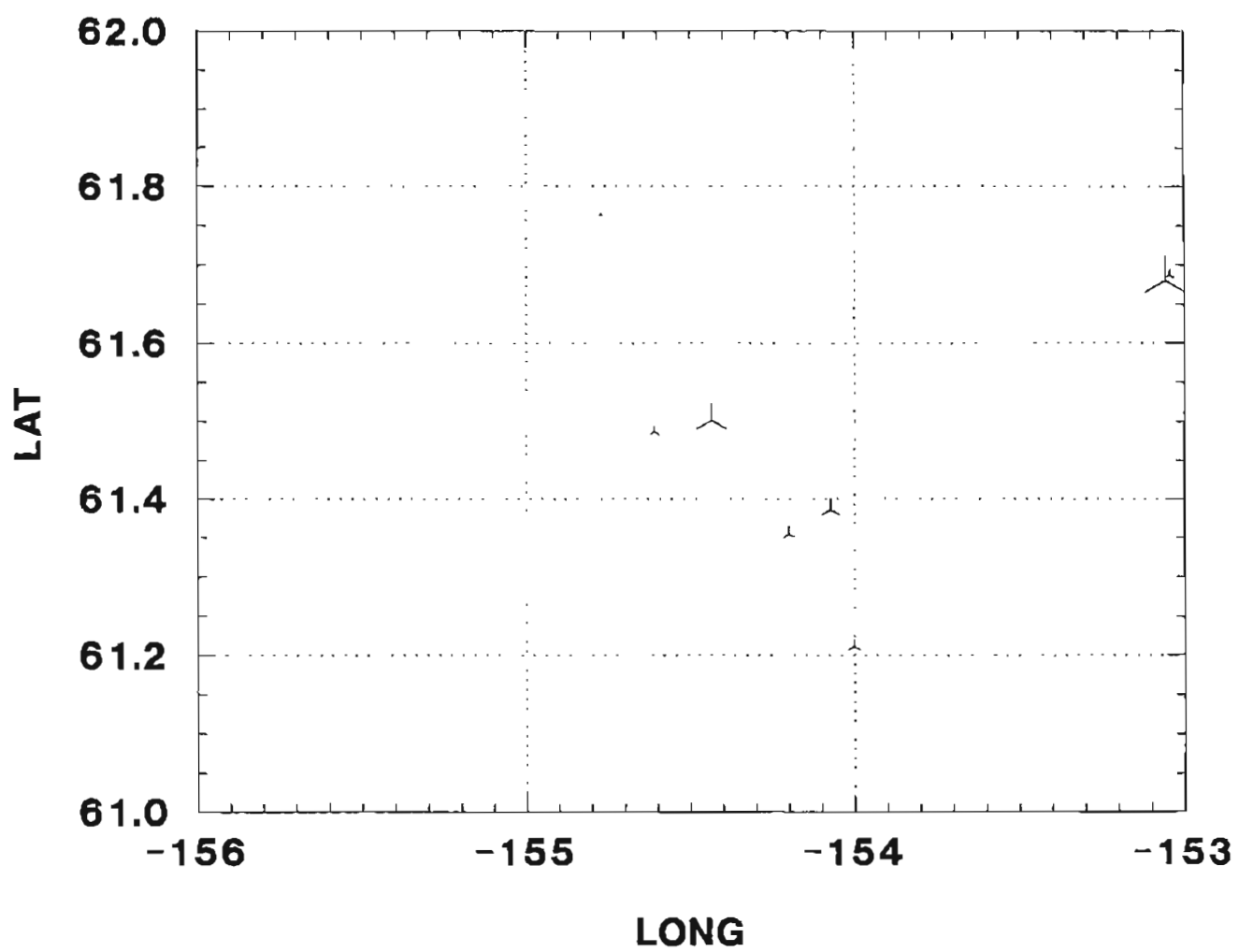
# LIMZMAP NURE DATA FOR PB



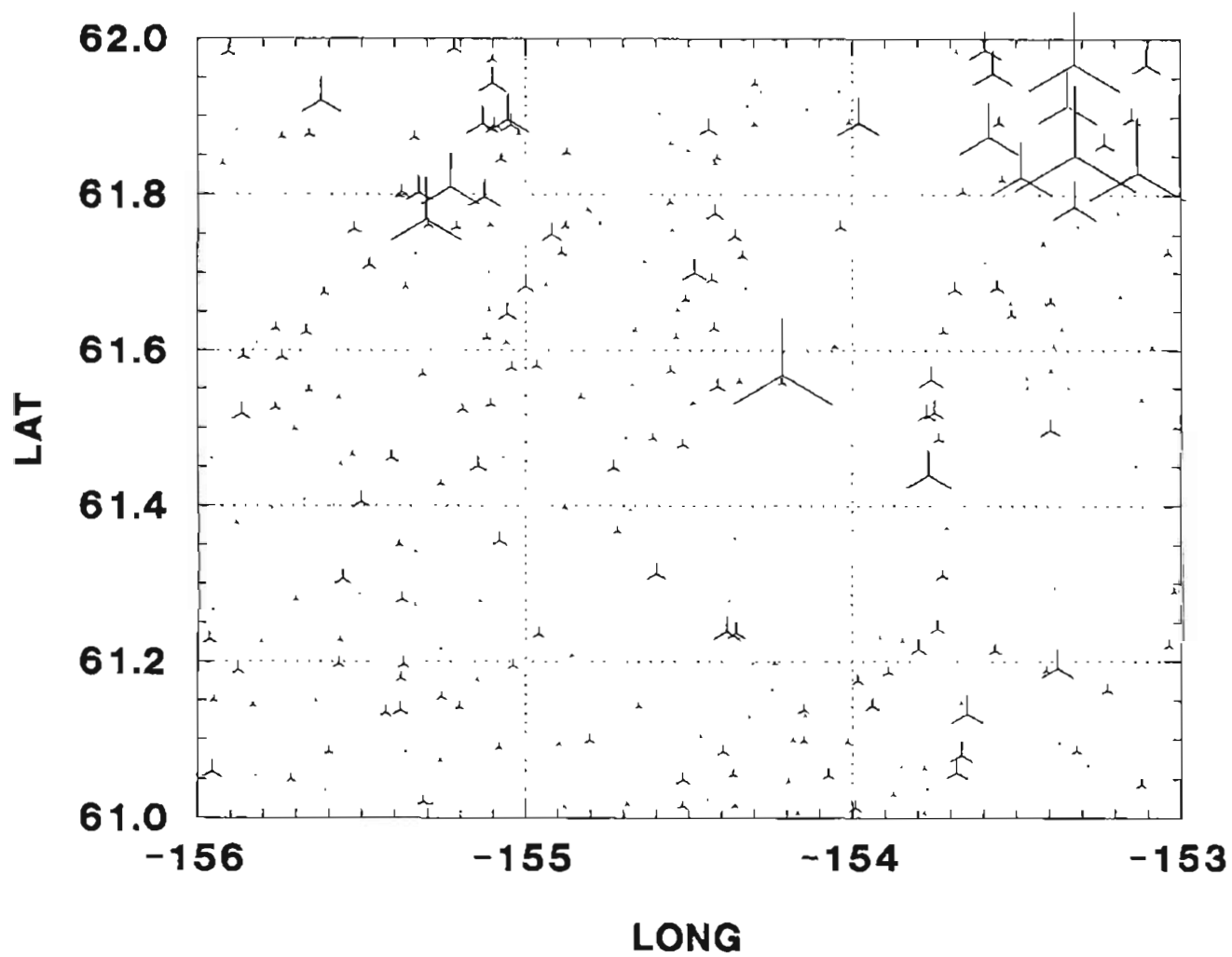
# LIMZMAP NURE DATA FOR SB



# LIMZMAP NURE DATA FOR SN

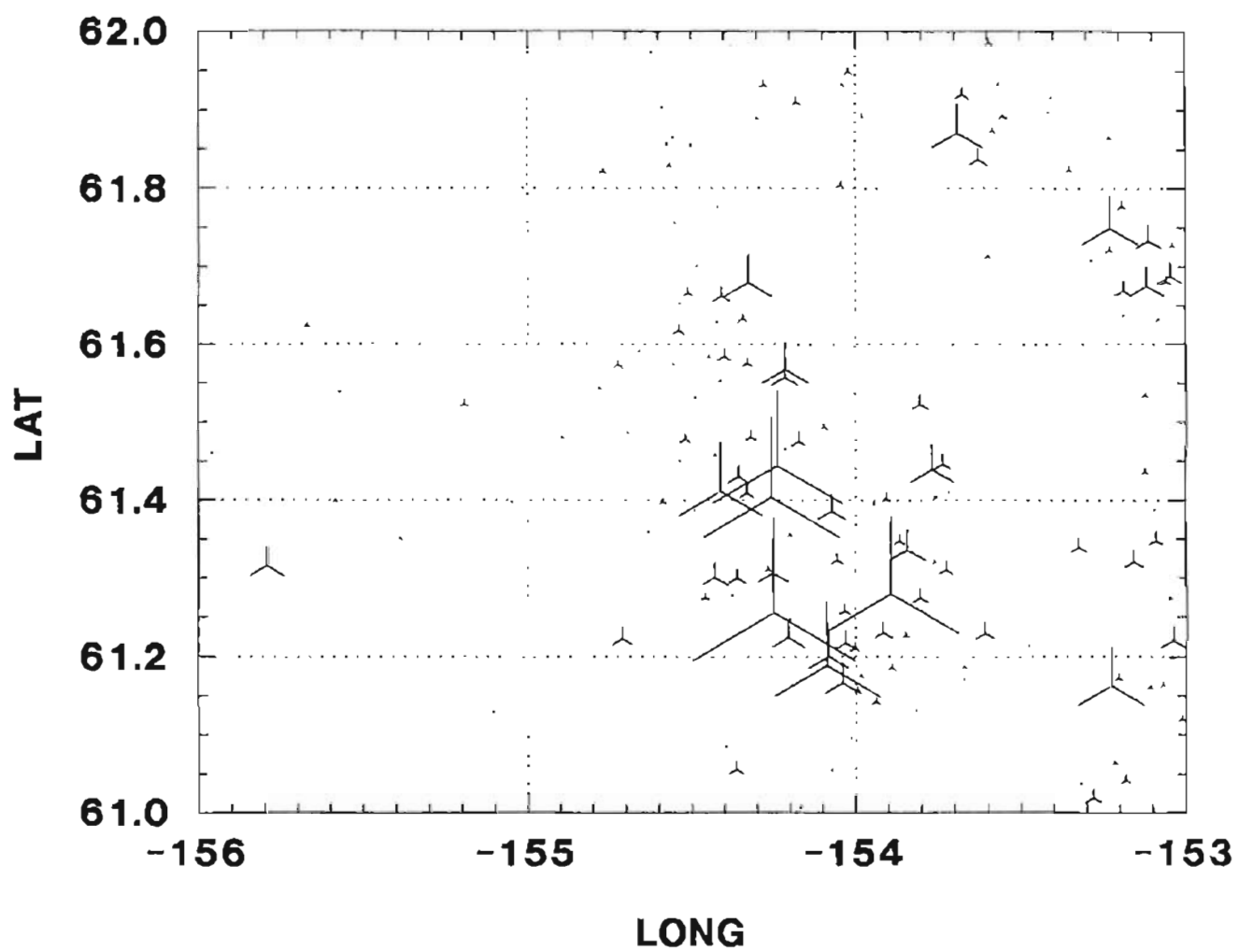


# LIMZMAP NURE DATA FOR TI

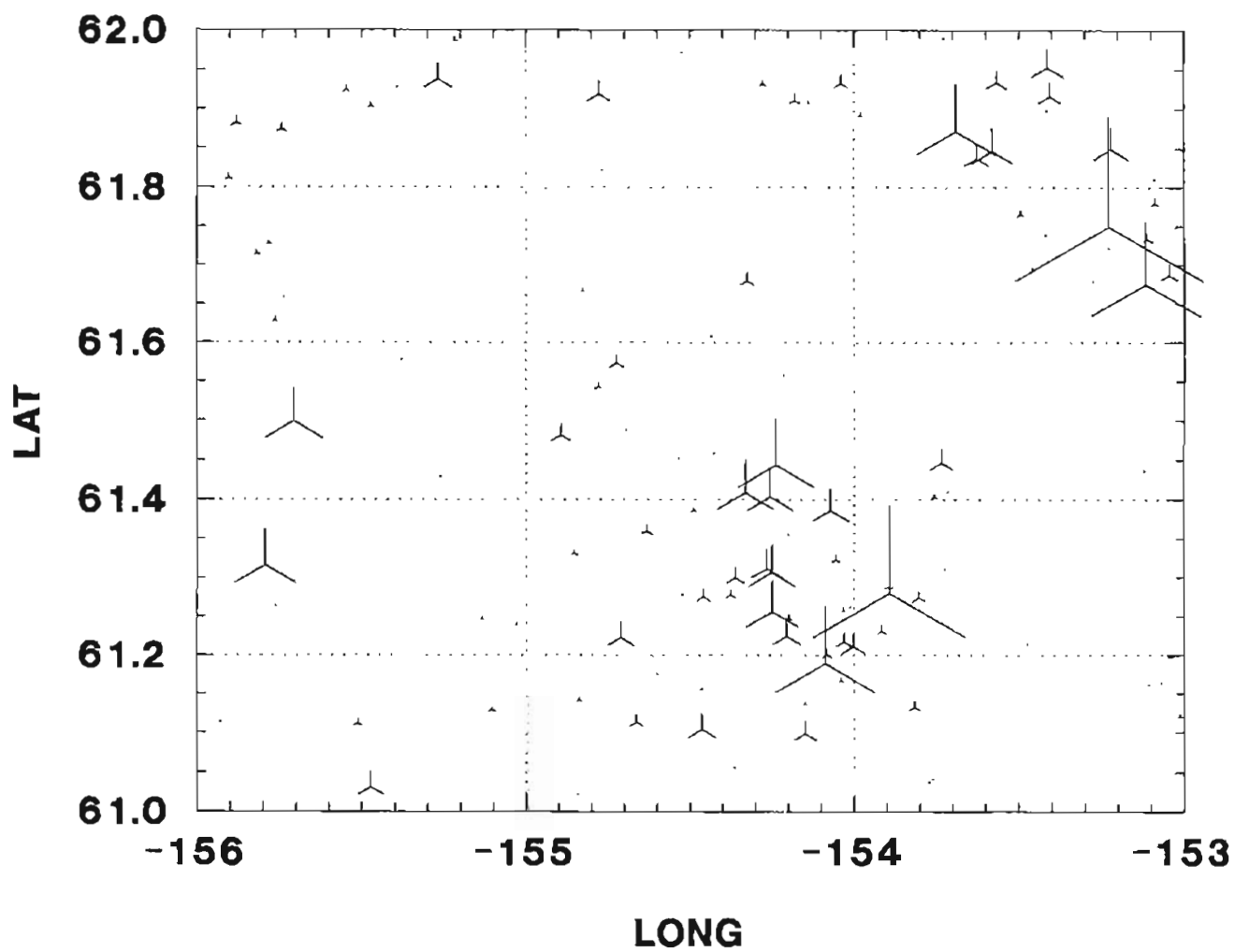




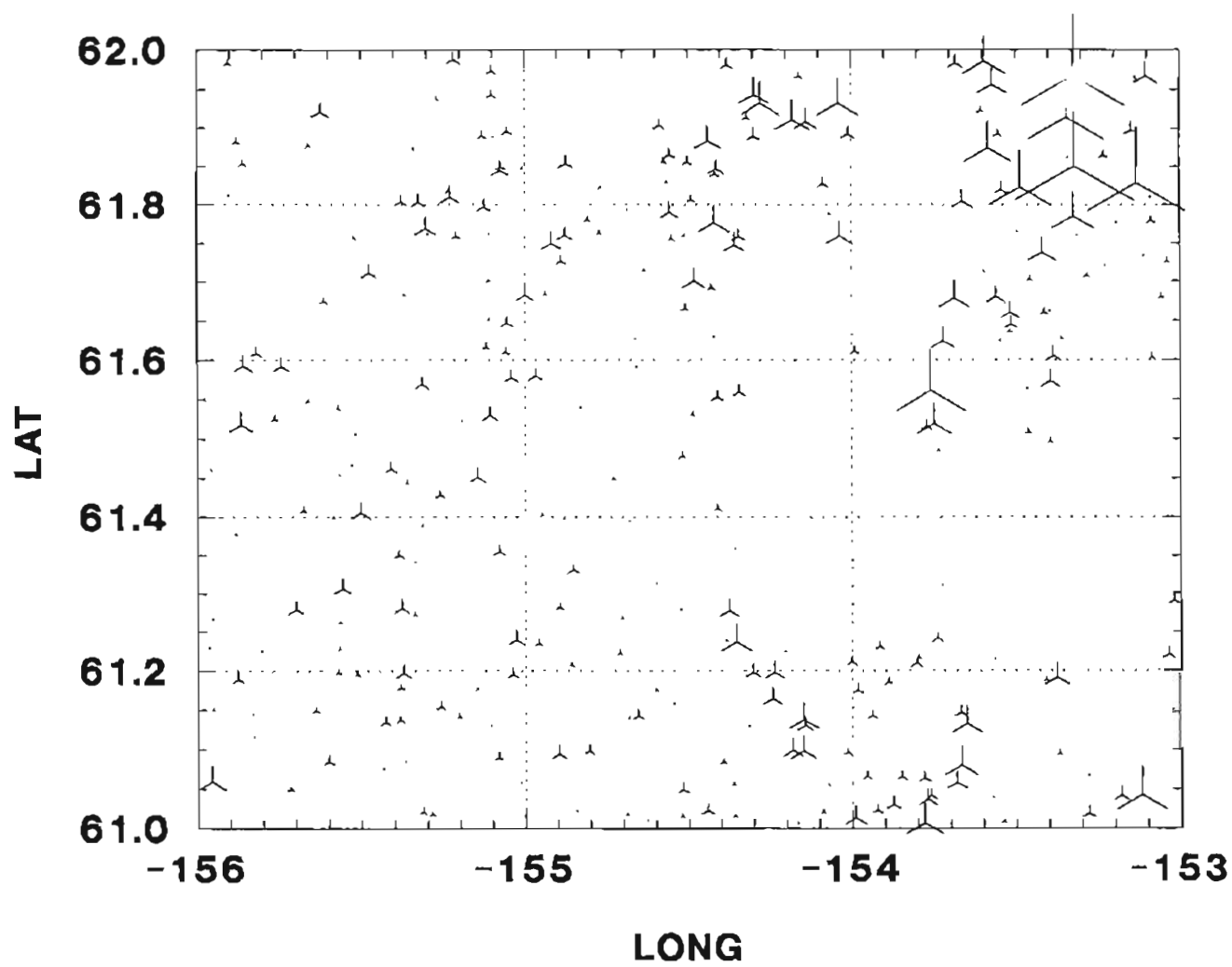
# LIMZMAP NURE DATA FOR U



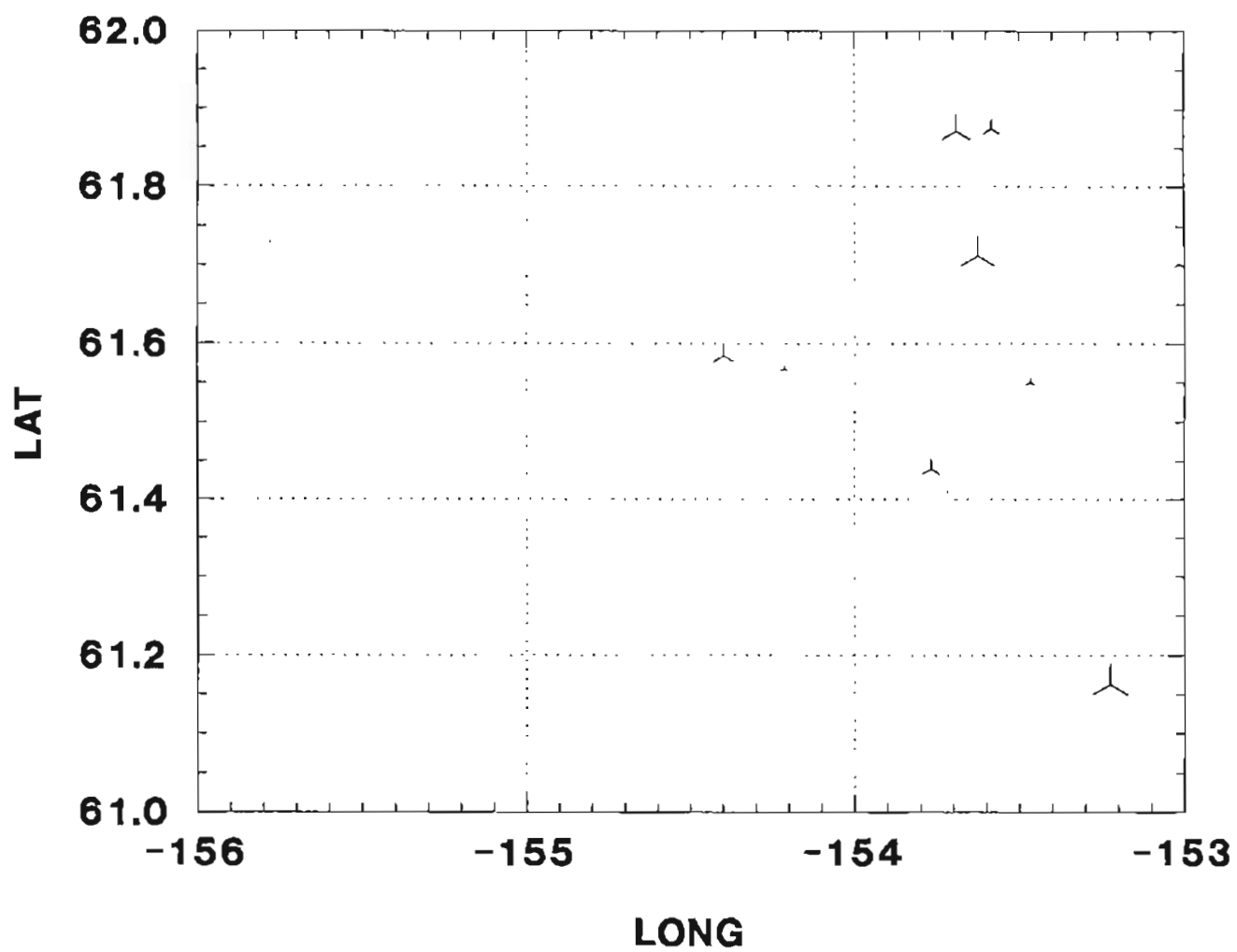
# LIMZMAP NURE DATA FOR UTH



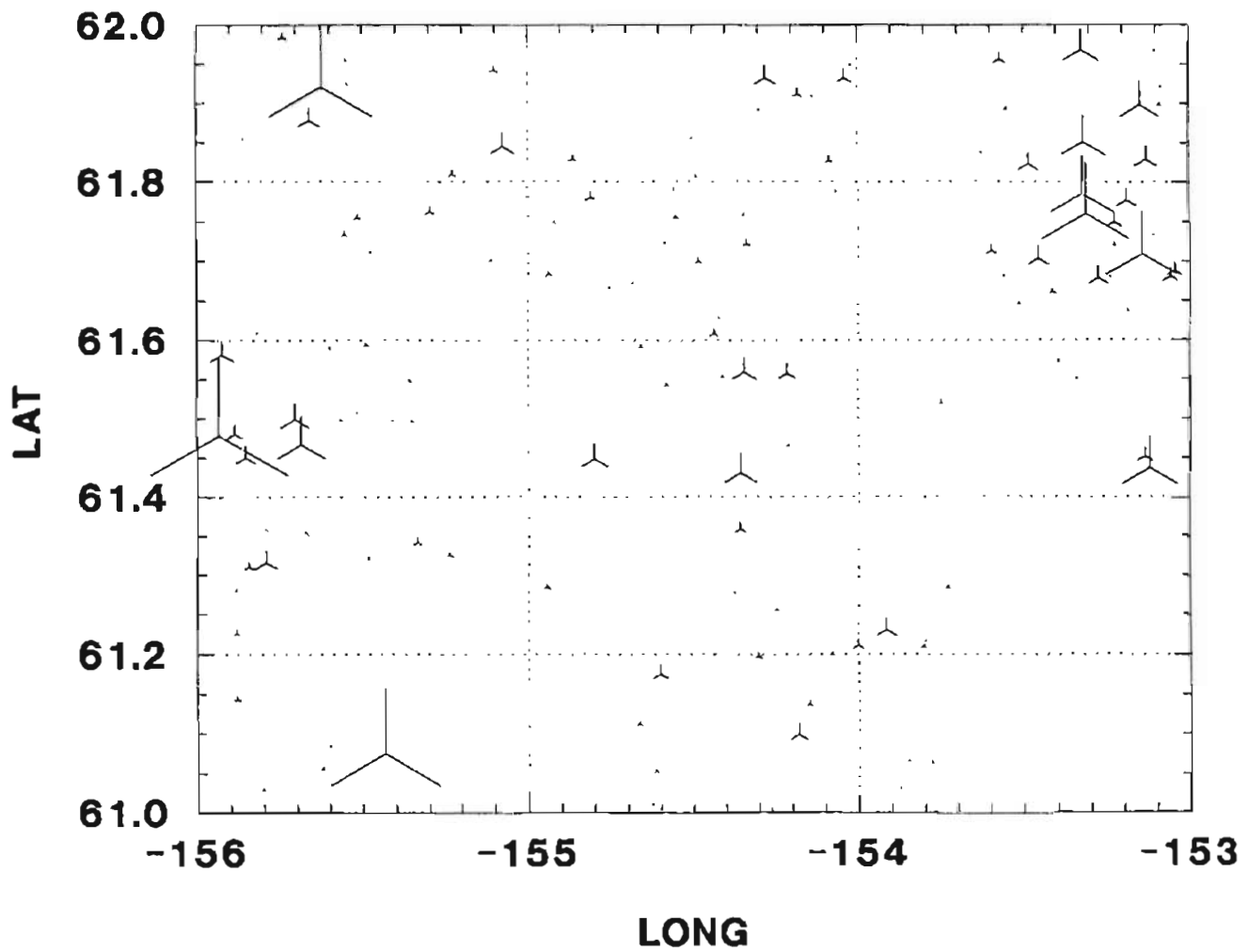
# LIMZMAP NURE DATA FOR V



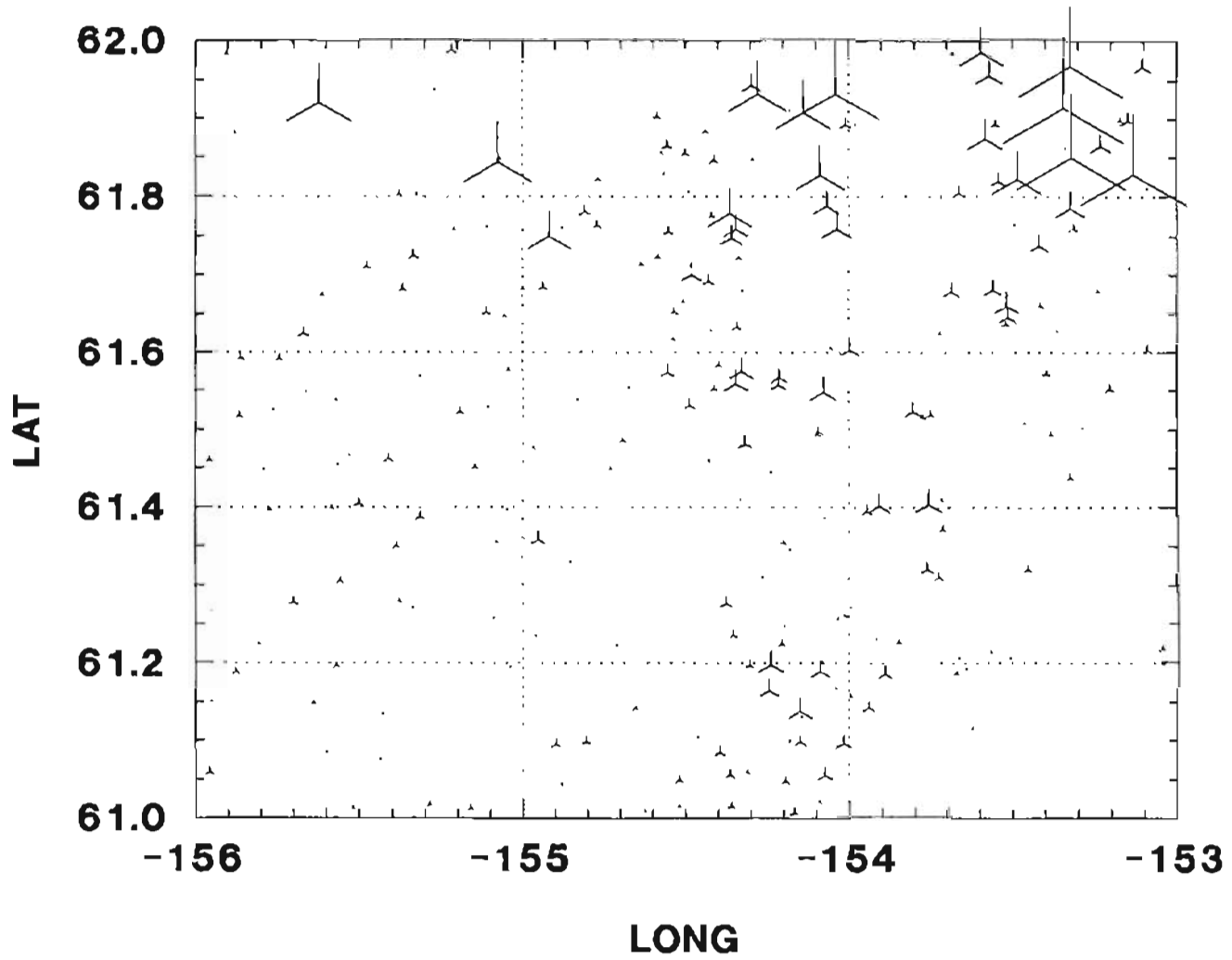
# LIMZMAP NURE DATA FOR W



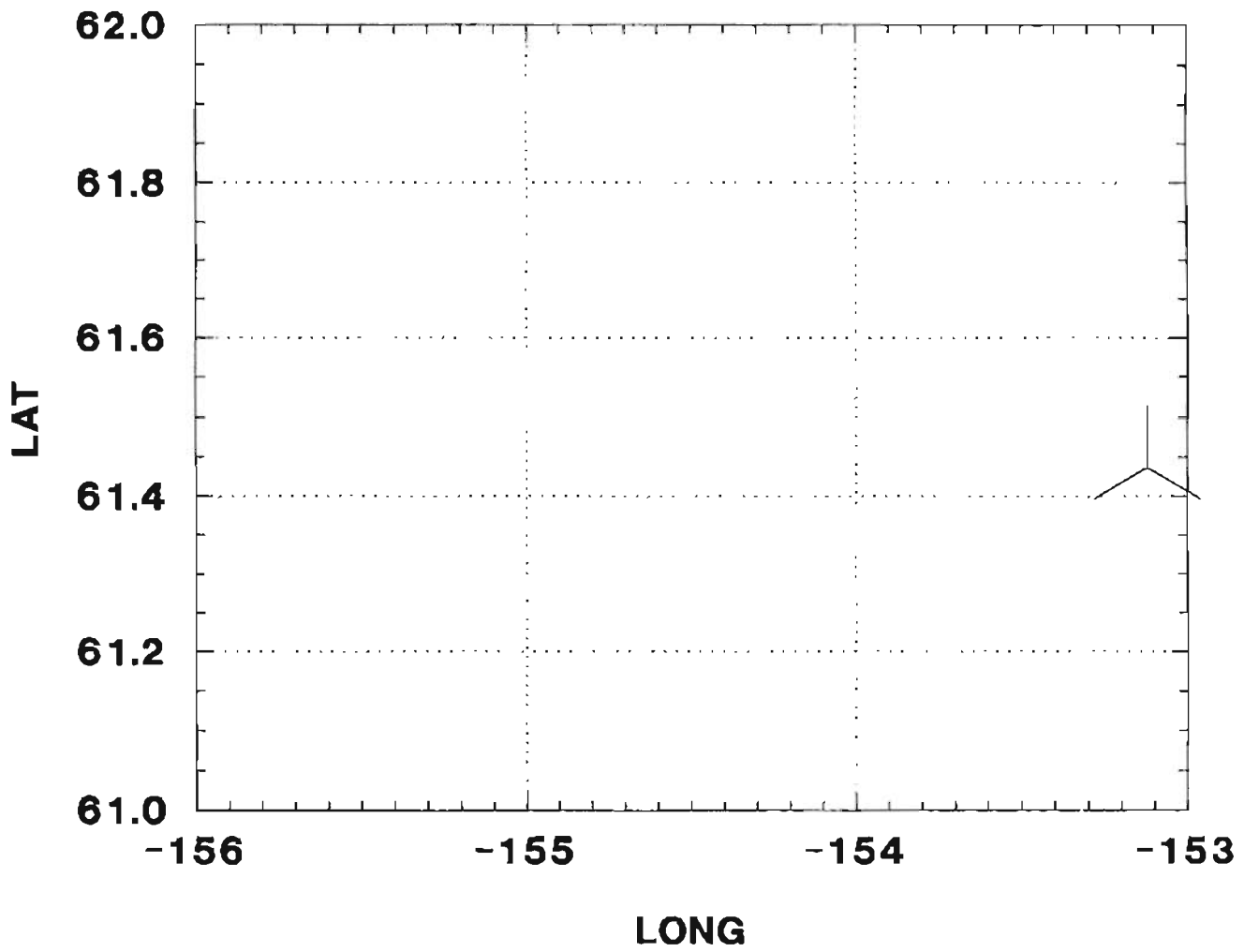
# LIMZMAP NURE DATA FOR ZN



# LIMZMAP NURE DATA FOR BA



# LIMZMAP NURE DATA FOR BI



## APPENDIX A

## KEY TO SAMPLE TYPES

This numerical key provides the necessary tie between the specific type or form of each sample taken and each individual suite of field and laboratory data to which the sample relates. It defines the various sample types collected by the LASL in the DOE HSSR for uranium.

The two-digit key number assigned to each sample type designates three distinct properties of the samples taken. These properties are: (a) The general sample source (spring, stream, dry stream, etc.); (b) The sample medium (water or sediment); and (c) The treatment given the sample in the field or laboratory prior to its analysis by the LASL.

The key numbers are inserted in the sample type columns of the specially formatted DOE sample numbering system to positively identify the sample type for all LASL sample data submitted.

<u>KEY NO.</u>	<u>SOURCE / MEDIUM / TREATMENT</u>
01 -	<u>Spring water sample untreated.</u>
02 -	<u>Stream water sample untreated.</u>
03 -	<u>Well water sample untreated.</u>
04 -	<u>Natural pond water sample untreated.</u>
05 -	<u>Artificial pond water sample untreated.</u>
06 -	<u>Spring water sample filtered through a 0.45-μ membrane filter and acidified to a pH of ≤1 with reagent-grade nitric acid (HNO<sub>3</sub>).</u>
07 -	<u>Stream water sample filtered through a 0.45-μ membrane filter and acidified to a pH of ≤1 with reagent-grade nitric acid (HNO<sub>3</sub>).</u>
08 -	<u>Well water sample filtered through a 0.45-μ membrane filter and acidified to a pH of ≤1 with reagent-grade nitric acid (HNO<sub>3</sub>).</u>
09 -	<u>Natural pond water sample filtered through a 0.45-μ membrane filter and acidified to a pH of ≤1 with reagent-grade nitric acid (HNO<sub>3</sub>).</u>
10 -	<u>Artificial pond water sample filtered through a 0.45-μ membrane filter and acidified to a pH of ≤1 with reagent-grade nitric acid (HNO<sub>3</sub>).</u>
11 -	<u>Wet spring sediment sample dried at ≤100°C and sieved to -100 mesh through stainless steel sieves.</u>
12 -	<u>Wet stream sediment sample dried at ≤100°C and sieved to -100 mesh through stainless steel sieves.</u>
13 -	<u>Wet natural pond sediment sample dried at ≤100°C and sieved to -100 mesh through stainless steel sieves.</u>



- 14 - Wet artificial pond sediment sample dried at  $\leq 100^{\circ}\text{C}$  and sieved to -100 mesh through stainless steel sieves.
- 15 - Dry stream sediment sample dried at  $\leq 100^{\circ}\text{C}$  (if necessary) and sieved to -100 mesh through stainless steel sieves.
- 26 - Spring water sample acidified to a pH of  $\leq 1$  with reagent-grade nitric acid ( $\text{HNO}_3$ ).
- 27 - Stream water sample acidified to a pH of  $\leq 1$  with reagent-grade nitric acid ( $\text{HNO}_3$ ).
- 29 - Natural pond or lake water sample acidified to a pH of  $\leq 1$  with reagent-grade nitric acid ( $\text{HNO}_3$ ).
- 31- Wet spring sediment sample dried at  $\leq 100^{\circ}\text{C}$  and sieved to -40 mesh through stainless steel sieves.
- 32- Wet stream sediment sample dried at  $\leq 100^{\circ}\text{C}$  and sieved to -40 mesh through stainless steel sieves.
- 33- Wet natural lake sediment sample dried at  $\leq 100^{\circ}\text{C}$  and sieved to -40 mesh through stainless steel sieves.
- 35- Dry stream sediment sample dried at  $\leq 100^{\circ}\text{C}$  and sieved to -40 mesh through stainless steel sieves.
- 41- Wet spring sediment sample dried at  $\leq 100^{\circ}\text{C}$  and sieved to -80 mesh through stainless steel sieves.
- 42- Wet stream sediment sample dried at  $\leq 100^{\circ}\text{C}$  and sieved to -80 mesh through stainless steel sieves.
- 43- Wet natural lake sediment sample dried at  $\leq 100^{\circ}\text{C}$  and sieved to -80 mesh through stainless steel sieves.
- 45- Dry stream sediment sample dried at  $\leq 100^{\circ}\text{C}$  and sieved to -80 mesh through stainless steel sieves.
- 51- Wet spring sediment sample dried at  $\leq 100^{\circ}\text{C}$  and sieved to -170 mesh through stainless steel sieves.
- 52- Wet stream sediment sample dried at  $\leq 100^{\circ}\text{C}$  and sieved to -170 mesh through stainless steel sieves.
- 53- Wet natural lake sediment sample dried at  $\leq 100^{\circ}\text{C}$  and sieved to -170 mesh through stainless steel sieves.
- 55- Dry stream sediment sample dried at  $\leq 100^{\circ}\text{C}$  and sieved to -170 mesh through stainless steel sieves.
- 61- Wet spring sediment sample dried at  $\leq 100^{\circ}\text{C}$  and sieved to -230 mesh through stainless steel sieves.
- 62- Wet stream sediment sample dried at  $\leq 100^{\circ}\text{C}$  and sieved to -230 mesh through stainless steel sieves.
- 63- Wet natural lake sediment sample dried at  $\leq 100^{\circ}\text{C}$  and sieved to -230 mesh through stainless steel sieves.

- 65- Dry stream sediment sample dried at  $-100^{\circ}\text{C}$  and sieved to -230 mesh through stainless steel sieves.
- 71- Sediment sample collected from the stream bank, dried at  $\leq 100^{\circ}\text{C}$ , and sieved to -40 mesh through stainless steel sieves.
- 72- Sediment sample collected from the stream bank, dried at  $\leq 100^{\circ}\text{C}$ , and sieved to -80 mesh through stainless steel sieves.
- 73- Sediment sample collected from the stream bank, dried at  $\leq 100^{\circ}\text{C}$ , and sieved to -100 mesh through stainless steel sieves.
- 74- Sediment sample collected from the stream bank, dried at  $\leq 100^{\circ}\text{C}$ , and sieved to -170 mesh through stainless steel sieves.
- 75- Sediment sample collected from the stream bank, dried at  $\leq 100^{\circ}\text{C}$ , and sieved to -230 mesh through stainless steel sieves.
- 96 - Dry natural pond sediment sample dried at  $\leq 100^{\circ}\text{C}$  (if necessary) and sieved to -100 mesh through stainless steel sieves.
- 97 - Dry artificial pond sediment sample dried at  $\leq 100^{\circ}\text{C}$  (if necessary) and sieved to -100 mesh through stainless steel sieves.
- 98 - Other water            These key numbers are to be used only for water (98) or sediment (99) samples coming from a special source and/or given a special treatment not described for any of the types of samples above.
- 99 - Other sediment

## PDF 91 - 22: ERRATA

ONE ELEMENT WAS OMITTED FROM LISTING OF  
ELEMENTS ON DISK. THAT ELEMENT WAS  
....SE.....IT SHOULD GO BETWEEN AS AND ZR.

CORRECT ORDER OF ELEMENTS ON FILE IS:

U	AG	BI	CD	CU	NB	NI	PB	SN
W	AS	SE	ZR	MO	BE	LI	AL	AU
BA	CA	CE	CL	CO	CR	CS	DY	EU
FE	HF	K	LA	LU	MN	MG	NA	RB
SB	SC	SM	SR	TA	TB	TH	TI	V
YB	ZN	and	U/TH					

## PDF 91-22 - UPDATE

The section of PDF 91-22 which describes the format of the NURE data as it is available on computer disk has changed. Instead of all data on one file/quadrangle in columnar format separated by blanks, it is now split into 3 files/quadrangle with commas and blanks separating the fields. The new files are named "NXXX#.ASC". N is for NURE data, XXX is the 3 character quadrangle identification, and # is 1, 2, or 3. This new version will make it easier for users to input the data directly into Quatro-Pro, Lotus, or other spread sheets with a 250 character limit on record length. In Quatro-Pro use IMPORT option, ASCII file, QUOTE & COMMA delimited. Two records were added in front of the data:

- 1.) a header record which says  
"Part <n>, Quadrangle: <name>"
- 2.) a record with column headings so users can tell which elements are in the file and the order. The column headings are comma and blank delimited too. The data is still in ASCII format and the commas can be eliminated by using a variety of text editors.

Following are the formats of the 3 files. Column 1 was left blank for all records so that all data in the files could be printed even when the first item is interpreted as a carriage control character.

### FILE 1:

Record 1: 55 Characters of text. - starts col 2 and length depends on length of quadrangle name. It is enclosed in quotes.

Record 2: col 2-39

"Samp-Id", "RC", "Lat.", "Long.", "ST" (Sample Type--see main text)

Starting in col 40, 14 groups of: , "Xx" which are the elements names for the columns. For this record they are: U, Ag, Bi, Cd, Cu, Nb, Ni, Pb, Sn, W, As, Se, Zr, and Mo. NOTE: There is NOT a comma after the last item and all items are enclosed in quotes.

Record 3 to end:

col 2-8. 7 digit sample number.

col 9-10 ", " - a comma followed by a blank

col 11-13 replicate code - 3 digits allowed, most values will be 0 or 1 digit.

col 14-24 ", " followed by Latitude in decimal degrees with 5 decimal places

col 25-35 ", " followed by Longitude in decimal degrees with 5 decimal places

col 36-39 ", " followed by 2 digit sample type

Starting in col 40, 17 groups of ", " (comma) followed by 8 digit value of element in ppm.

Decimal point is present. None of the values require all 8 digits so that leaves a blank

space after the comma. NOTE: no comma after the last item.

### FILE 2:

Record 1: - Same as for file 1

Record 2: col 2 to 8 - "Samp-Id"

Starting in col 9, 17 groups of: , "Xx", which are element names for the columns. For this file they are: Be, Li, Al, Au, Ba, Ca, Ce, Cl, Co, Cr, Cs, Dy, Eu, Fe, Hf, K, and La. NOTE: no comma at end and items enclosed in quotes.

Record 3 to end:

Col 2-8 7 digit sample number.

Starting in col 9, 17 groups of ", " followed by 8 digit value of element. As in File 1.

FILE 3: Same format as file 2 with different elements. The elements are: Lu, Mn, Mg, Na, Rb, Sb, Sc, Sm, Sr, Ta, Tb, Th, Ti, V, Yb, Zn, and U/Th

NOTE: In the original listing of the elements, Se was accidently left out. It goes between As and Zr.

A copy of this file is included on disk. It is labeled README.NUR. If there are any problems reading this data contact Shirley Liss at DGGS. (907) - 474 - 7147.